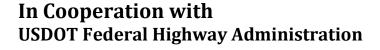
TPF-5(358) COST EFFECTIVE SOLUTIONS: LITERATURE REVIEW

December 2021

Washington DOT

Nevada Department of Transportation 1263 South Stewart Street Carson City, NV 89712

Contributing Partners Alaska DOT ARC Solutions, Inc. Arizona DOT California DOT Iowa DOT Ontario Ministry of Transportation Oregon DOT Michigan DOT Minnesota DOT New Mexico DOT Parks Canada



Disclaimer

This work was sponsored by the Nevada Department of Transportation. The contents of this report reflect the views of the authors, who are responsible for the facts and the accuracy of the data presented herein. The contents do not necessarily reflect the official views or policies of the State of Nevada at the time of publication. This report does not constitute a standard, specification, or regulation.

TECHNICAL REPORT DOCUMENTATION PAGE

's Catalog No.
ate 021 ng Organization Code
ng Organization Report No.
nit No. t or Grant No. Task Order 1
Report and Period Covered t October 2018 to October ing Agency Code
of or

16. Abstract

This report contains a summary of past research and new knowledge about the effectiveness of mitigation measures aimed at reducing animal-vehicle collisions and at providing safe crossing opportunities for wildlife. The measures are aimed at terrestrial large bodied wild mammal species, free roaming large livestock species (e.g. cattle, horses), free roaming large feral species (e.g. "wild" horses and burros), and small animal species (amphibians, reptiles, and small mammals). While mitigation is common, it is best to follow a three-step approach: avoidance, mitigation, and compensation or "off-site" mitigation. If reducing collisions with large wild mammals is the only objective, the most effective measures include roadside animal detection systems, wildlife culling, wildlife relocation, anti-fertility treatments, wildlife barriers (fences), and wildlife fences in combination with wildlife crossing structures. If the objectives also include maintaining or improving connectivity for large wild mammals, then wildlife barriers (fences) in combination with wildlife crossing structures are most effective. Measures for large domestic mammal species are largely similar, though for free roaming livestock there are legal, moral and ethical issues. For small animal species, temporary or permanent road closure and road removal are sometimes implemented, but barriers in combination with crossing structures are the most common.

17. Key Words		18. Distribution Staten	nent	
Amphibians, Animals, Barriers, Carcasses, Cattle,		No restrictions. This do	ocument is available t	hrough the:
Collisions, Connectivity, Crashes, Crossings, Donkeys,		National Technical Information Service.		
Ecology, Fences, Feral, Habitat, Horses, Infrastructure,		Springfield, VA 22161		
Literature, Livestock, Mammals, Measures, Mitigation,				
Mortality, Reptiles, Review, Safety, Structures, Traffic,				
Transportation, Vehicle, Wildlife				
19. Security Classif. (of this report)	20. Security Classif. (of this page)		21. No. of Pages	22. Price
Unclassified	Unclassified		129	

Copy	No.	
------	-----	--

Animal Vehicle Collision Reduction and Habitat Connectivity Study

Literature Review

Prepared for

Nevada Department of Transportation

1263 South Stewart Street

Carson City, NV 89712

For the following larger project:

Wildlife Vehicle Collision (WVC) Reduction and Habitat Connectivity

Task 1 – Cost Effective Solutions

Transportation Pooled-Fund Project TPF-5(358)

(Administered by the Nevada Department of Transportation)

Prepared by:

Huijser MP, Ament RJ, Bell M, Clevenger AP, Fairbank ER, Gunson KE, and McGuire T.

Western Transportation Institute – Montana State University P.O. Box 174250; Bozeman, MT 59717

December 2021

ACKNOWLEDGMENT OF SPONSORSHIP

The following organizations are members of the Animal Vehicle Collision (WVC) Reduction and Habitat Connectivity Transportation Pooled-Fund Project, TPF-5(358):

Alaska Department of Transportation and Public Facilities

ARC Solutions

Arizona Department of Transportation

California Department of Transportation

Iowa Department of Transportation

Michigan Department of Transportation

Minnesota Department of Transportation

Nevada Department of Transportation (project administrator)

New Mexico Department of Transportation

Ontario Ministry of Transportation

Oregon Department of Transportation

Parks Canada

Washington Department of Transportation

We thank these organizations for their financial support.

DISCLAIMER

This is report submitted by the Contractor. The opinions and conclusions expressed or implied herein are those of the Contractor. They are not necessarily those of the Nevada Department of Transportation or other Pooled Fund sponsors.

Table of Contents

TABLE OF CONTENTS	V
TABLE OF FIGURES	VII
TABLE OF TABLES	VIII
ACKNOWLEDGMENTS	IX
ABSTRACT	X
SUMMARY	XI
INTRODUCTION	1
METHODOLOGY	3
Defining the Problem.	3
Decide on the Approach: Avoidance, Mitigation, or Compensation	4
The Problem Definition and the Approach for this Project	
LARGE WILD MAMMALS	8
Mitigation Measures Aimed at Influencing Driver Behavior	9
Public Information	9
Public InformationStandard, Enhanced and Seasonal Warning Signs	9 11
Public Information	9 11 14
Public Information	9 11 14
Public Information	9 11 14 18 20
Public Information	911141820
Public Information	
Public Information	
Public Information	
Public Information	9
Public Information Standard, Enhanced and Seasonal Warning Signs Roadside Animal Detection Systems On-board Vehicle Animal Detection and Warning Systems Increase Visibility: Roadway Lighting Increase Visibility: Vegetation Management Increase Visibility: Widen Road Striping Reduce Traffic Volume on Road Network Reduce Posted Speed Limit Reduce Vehicle Speed: Posting Lower Speed Limits at Night Reduce Vehicle Speed and Traffic Volume: Traffic Calming Measures	
Public Information	9
Public Information	9 11 14 18 20 24 27 28 31 34 37 39 39
Public Information	9 11 14 18 20 24 27 28 31 34 37 39 44
Public Information Standard, Enhanced and Seasonal Warning Signs Roadside Animal Detection Systems On-board Vehicle Animal Detection and Warning Systems Increase Visibility: Roadway Lighting Increase Visibility: Vegetation Management Increase Visibility: Widen Road Striping Reduce Traffic Volume on Road Network Reduce Posted Speed Limit Reduce Vehicle Speed: Posting Lower Speed Limits at Night Reduce Vehicle Speed and Traffic Volume: Traffic Calming Measures Mitigation Measures Aimed at Influencing Animal Behavior or Population Size Visual or Audio Signals Along Roadside Olfactory Repellants Hazing or Aversive Conditioning of Wildlife	9
Public Information	9
Public Information Standard, Enhanced and Seasonal Warning Signs Roadside Animal Detection Systems On-board Vehicle Animal Detection and Warning Systems Increase Visibility: Roadway Lighting Increase Visibility: Vegetation Management Increase Visibility: Widen Road Striping Reduce Traffic Volume on Road Network Reduce Posted Speed Limit Reduce Vehicle Speed: Posting Lower Speed Limits at Night Reduce Vehicle Speed and Traffic Volume: Traffic Calming Measures Mitigation Measures Aimed at Influencing Animal Behavior or Population Size Visual or Audio Signals Along Roadside Olfactory Repellants Hazing or Aversive Conditioning of Wildlife	9 11 14 18 20 24 27 28 31 34 37 39 44 46 50

Alter Wildlife Habitat Outside of Right-of-Way and Intercept Feeding	57
Expand Road Median	
Wildlife Culling	
Wildlife Relocation.	
Anti-fertility Treatment	
Mitigation Measures Aimed at Separating Animals from the Road	
Underpass or Overpass Structures	/4
Summary of Mitigation Measures	79
HIGHWAY MITIGATION FOCUSED ON LIVESTOCK AND FERAL LARGE AN	IMALS 81
Mitigation Measures Aimed at Influencing Driver Behavior	86
Reflective Materials for Domestic Livestock	
Mitigation Measures Aimed at Influencing Animal Behavior or Population Size	88
Mitigation Measures Aimed at Separating Animals from the Road	89
Barriers: Fences, Boulders, and Walls	
Underpass or Overpass Structures	91
Summary of Mitigation Measures	92
HIGHWAY MITIGATION FOCUSED ON SMALL ANIMALS	94
Mitigation Measures Aimed at Influencing Driver Behavior	97
Outreach to Drivers	
Wildlife Warning Signs	
Temporary or Permanent Road Closure	
Road Removal	
	103
Mitigation Measures Aimed at Influencing Animal Behavior or Population Size	
Passage Friendly Curbs	103
Mitigation Measures Aimed at Separating Animals from the Road	104
Assisted Road Crossings	
Alternate Habitat Creation	106
Barriers	
Crossing Structures	111
Summany of Mitigation Massures	117
Summary of Mitigation Measures	110

Table of Figures

Figure 1: The effects of roads and traffic on wildlife.	3
Figure 2: A three step approach: A. Avoidance, B. Mitigation, C. Compensation, D. Combination of	
avoidance, mitigation and compensation.	5

Table of Tables

Table 1. Summary Table of Mitigation Measure Effectiveness in Reducing Collisions with Large
Mammals and Reducing the Barrier Effect of Roads80
Table 2. Arguments for or against "non-assisted connectivity" for free roaming livestock and large feral
species83
Table 3. Design characteristics of fences designed for cattle, horses and donkeys
Table 4. Summary Table of Mitigation Measure Effectiveness in Reducing Collisions with Large
Domestic Species (Cattle, Horses, Donkeys) and Reducing the Barrier Effect of Roads93
Table 5. Examples of approximate costs (in Canadian Dollars) of crossing structures installed in Canada
for small animal species
Table 6. Summary Table of Mitigation Measure Effectiveness in Reducing Collisions with Small Animal
Species and Reducing the Barrier Effect of Roads117

Acknowledgments

The following people are members of the technical advisory committee of the Animal Vehicle Collision (WVC) Reduction and Habitat Connectivity Transportation Pooled-Fund Project, TPF-5(358):

- Anna Bosin, Jon Knowles, Edith McKee, Carolyn Morhouse (Alaska Department of Transportation and Public Facilities)
- Renee Callahan, Jeremy Guth, Sandra Jacobson (ARC Solutions)
- Josh Fife, Kristin Gade, Dianne Kresich, Angela Ringor, Justin White (Arizona Department of Transportation)
- Amy Bailey, Jim Henke, Chris Pincetich, Luz Quinnell, Lindsay Vivian (California Department of Transportation)
- Steve Gent, Brian Worrel (Iowa Department of Transportation)
- Amanda Novak (Michigan Department of Transportation)
- Lisa Jansen, Peter Leete, Debra Sinclair, Chris Smith (Minnesota Department of Transportation)
- Ken Chambers, Nova Simpson (Nevada Department of Transportation (project administrator))
- Trent Botkin, Tamara Haas, Matt Haverland, Jim Hirsch (New Mexico Department of Transportation)
- Natalie Boyd, Brenda Carruthers, Cathy Giesbrecht, Jennifer Newman (Ontario Ministry of Transportation)
- Kira Glover-Cutter, Cidney Bowman, Michael Bufalino (Oregon Department of Transportation)
- Trevor Kinley, Vanessa Rodrigues, Alex Taylor (Parks Canada)
- Glen Kalisz, Kelly McAllister, Jon Peterson, Paul Wagner (Washington Department of Transportation)
- Daniel Buford (Federal Highway Administration)

We thank these organizations for their financial support, and their representatives for their help, review, and suggestions.

Abstract

This report contains a summary of past research and new knowledge about the effectiveness of mitigation measures aimed at reducing animal-vehicle collisions and at providing safe crossing opportunities for wildlife. The measures are aimed at terrestrial large bodied wild mammal species, free roaming large livestock species (e.g. cattle, horses), free roaming large feral species (e.g. "wild" horses and burros), and small animal species (amphibians, reptiles, and small mammals). The review did not include arboreal species, birds or invertebrates. While mitigation is common, it is best to follow a three-step approach: avoidance, mitigation, and compensation or "off-site" mitigation. If reducing collisions with large wild mammals is the only objective, the most effective measures include roadside animal detection systems, wildlife culling, wildlife relocation, anti-fertility treatments, wildlife barriers (fences), and wildlife fences in combination with wildlife crossing structures. If the objectives also include maintaining or improving connectivity for large wild mammals, then wildlife barriers (fences) in combination with wildlife crossing structures are most effective. Measures for large domestic mammal species are largely similar, though for free roaming livestock there are legal, moral and ethical issues. For small animal species, temporary or permanent road closure and road removal are sometimes implemented, but barriers in combination with crossing structures are the most common.

Summary

A wide range of mitigation measures have been developed and implemented to reduce Animal-Vehicle Collisions (AVCs), specifically with large wild mammals. However, the effectiveness of mitigation measures aimed at reducing wildlife-vehicle collisions varies greatly, and most of the measures are aimed at reducing collisions only, and not at reducing the barrier effects of roads and traffic. This report contains a summary of past research and new knowledge about the effectiveness of mitigation measures aimed at reducing animal-vehicle collisions and at providing safe crossing opportunities for wildlife. The measures included in this review are aimed at terrestrial large bodied wild mammal species, free roaming large livestock species (e.g. cattle, horses), free roaming large feral species (e.g. "wild" horses and burros), and small animal species (amphibians, reptiles, and small mammals). The review did not include arboreal species, birds or invertebrates.

While there is much emphasis on mitigation measures for large mammal-vehicle collisions in North America, crashes, dead animals, and associated costs and risks to humans are not the only reason mitigation for animals along highways may be considered. Besides direct road mortality of animals, roads and traffic also affect wildlife species through habitat loss, the barrier that the road corridor represents to their movements, a decrease in habitat quality in a zone adjacent to the road, and non-native species that may spread in rights-of-way and from there into the surrounding areas. If mitigation is required for habitat loss, barrier effects, a decrease in habitat quality in a zone adjacent to the road, or the ecological functioning of rights-of-way, other types of data are needed than Animal-Vehicle Collision (AVC) data. Examples of such data are: data on the quantity and quality of the habitat impacted, animal movement data, population viability analyses, data on noise or chemical pollutants, and the presence of non-native invasive species. If only AVC data are used to identify and prioritize locations along highways that that may require mitigation measures for animals, then the concern is typically primarily with human safety and reducing direct road mortality of the animals. Rare species may be removed before road maintenance crews come by, and small species are usually not recorded at all in crash or carcass removal databases. Depending on the region in North America, the most common large mammals and the most frequently reported large mammal species in crash and carcass removal databases include ungulates such as whitetailed deer (Odocoileus virginianus), mule deer (Odocoileus hemionus), elk (Cervus canadensis) and moose (Alces americanus). Therefore, most crash and carcass removal data are biased towards common large mammal species. If the concern is with direct road mortality for species or species groups other than common large mammals, then other data sources than crash data and carcass removal data may be required.

While mitigation (reducing the severity of an impact) is common, avoidance is better and should generally be considered first. If the effects cannot be avoided, mitigation is a logical second step. Mitigation is typically done in the road-effect zone and may include measures aimed at reducing wildlifevehicle collisions and reducing the barrier effect. However, mitigation may not always be possible, or the mitigation may not be sufficient. In such situations, a third approach may be considered: compensation or mitigation off-site. Compensation may include increasing the size existing habitat patches, creating new habitat patches, or improving the connectivity between the habitat patches that would allow for larger, more connected, and more viable network populations. Finally, in some situations, a combination of avoidance, mitigation, and compensation may be implemented.

The measures included in this review are aimed at large bodied wild mammal species, free roaming large feral species (e.g. "wild" horses and burros), and small terrestrial animal species (amphibians, reptiles, small mammals). If reducing collisions with large wild mammals is the only objective, the most effective measures include roadside animal detection systems, wildlife culling, wildlife relocation, anti-fertility treatments, wildlife barriers (fences), and wildlife fences in combination with wildlife crossing structures. If the objectives include both reducing collisions with large wild mammals and maintaining or improving connectivity for large wild mammals, then there is only one approach that is highly effective: wildlife barriers (fences) in combination with wildlife crossing structures.

Mitigation measures aimed at reducing collisions with large domestic species (cattle, horses, donkeys) are largely similar to those for large wild mammals. When livestock is concerned, the animals are owned, and there are legal, moral and ethical issues associated with allowing these animals to roam on road surfaces to begin with. In addition, livestock is regularly handled, and if these animals are provided with reflectors, it may help reduce collisions. Population size reduction and anti-fertility treatments conflict with the economic interests of livestock owners and are therefore not suitable. Connectivity for livestock may not be required everywhere, but when it is required, it may be acceptable to have "assisted connectivity" only, that requires the presence and actions of people to get the animals to the other side of the road. Feral species are not owned and less frequently handled than livestock, and people's appreciation of these species may be somewhat similar to that of wild species. This means that attaching reflectors to feral species may not be supported by some of the stakeholders as it affects the perceived "wildness" of the animals. Population size reduction and anti-fertility treatments are often considered for feral species though, in contrast to livestock. Connectivity for feral species may or may not be desirable, but when it is, "non-assisted connectivity" seems most appropriate; the feral animals should be able to cross a road without the presence or actions of people. Underpasses and overpasses seem the most appropriate connectivity measure for feral horses and donkeys, and similar to measures designed for large wild mammal species, their location, spacing, and dimensions should be designed based on the biology and ecology of the target species.

Mitigation measures aimed at reducing collisions with small animal species (amphibians, reptiles, small mammals) are partially similar to those for large wild mammals. However, temporary or permanent road closure and road removal are sometimes implemented for small animal species, but rarely for large mammals. Since these measures impact the routes people can drive, these measures are usually very local and they mostly relate to short road sections that have, or had, very low traffic volume. Local measures are unlikely to benefit large mammal species that have large home ranges and that have populations that tend to occur over large areas. But small animal species may have very specialized habitat (e.g. a wetland) and small home ranges. Therefore, the small spatial scale of temporary or permanent road closure and road removal can be meaningful to small animal species, and therefore it is sometimes applied for these species groups. Nonetheless, the barrier effect of a road with open habitat and a non-natural substrate remains with temporary or permanent road closure. Only when road removal is combined with habitat restoration, the barrier effect can disappear. Assisted road crossings for small animal species are somewhat comparable to wildlife crossing personnel for large mammals. This can reduce direct road mortality, but the barrier effect may or may not be addressed. Barriers for small animal species tend to be, on average, less effective than those for large mammal species. This is likely because it is harder to design effective barriers for species that are small or species that are good at climbing or digging. It is possible to design barriers for small animal species that would be 80-100% effective in reducing direct road mortality. However, this requires more effort during the design and installation. Since maintenance is often poor or insufficient, it seems prudent to design robust barriers that do not require regular inspection and maintenance. Similar to large mammal species, crossing structures for small animal species can provide connectivity, but without fences they do not necessarily reduce direct road mortality. As a general rule, barriers for small animal species should be combined with crossing structures; these measures should be regarded as a package. For high volume roads and roads that cannot be closed or removed, the combination of barriers and crossing structures is the most robust and effective way to reduce direct road mortality for small animal species and while also allowing the animals to cross to the other side of a road.

CHAPTER 1

Introduction

A wide range of mitigation measures have been developed and implemented to reduce Animal-Vehicle Collisions (AVCs), specifically with large wild mammals (Huijser et al. 2008, Van der Ree et al. 2015). A meta-analysis of 75 studies showed that a wide range of taxa were vulnerable to road effects. This not only included large mammals, but also birds, amphibians, and reptiles (Fahrig and Rytwinski 2009). However, the effectiveness of mitigation measures aimed at reducing wildlife-vehicle collisions varies greatly, and most of the measures are aimed at reducing collisions only, and not at reducing the barrier effects of roads and traffic (Huijser et al. 2009, Rytwinski et al. 2016). This report contains a summary of past research and new knowledge about the effectiveness of mitigation measures aimed at reducing animal-vehicle collisions and at providing safe crossing opportunities for wildlife. The measures included in this review are aimed at terrestrial large bodied wild mammal species, free roaming large livestock species (e.g. cattle, horses), free roaming large feral species (e.g. "wild" horses and burros), and small animal species (amphibians, reptiles, and small mammals). The review did not include arboreal species, birds or invertebrates.

Over the last few decades, the total number of crashes (all types combined) has remained relatively stable. However, AVCs have become a greater proportion of the total number of crashes (Huijser et al. 2008). The expansion of transport infrastructure, both by building new roads and by adding more lanes to existing roads, increased the US highway system by 5.3 percent, or nearly 50,000 lane miles, between 2000 and 2013 (ARTBA 2018). Parallel to increases in lane miles, the data indicate over 3.23 trillion vehicle miles were traveled in 2019 on U.S. highways, an increase of about 9.5% from 2.95 trillion in 2010 (FHWA 2020). More and wider roads, combined with increases in traffic volume, have contributed not only to more AVCs but have also resulted in more and more severe barriers to animal movements, both large (Epps et al. 2005, Riley et al. 2006) and small sized species (Brehme et al. 2013, D'Amico et al. 2015, Beebe 2013). More than 90% of AVCs occur on roads with a speed limit of 55 MPH (88.5 km/h) or higher (Langley et al. 2006). Many of these areas are undergoing rapid suburbanization, with growing commuter traffic that peaks during early morning and evening hours, precisely when some large ungulates, including deer species, are most active, moving, and at risk of collisions with vehicles (Found & Boyce 2011). Implementing measures that are both effective in reducing AVCs and that also maintain or improve habitat connectivity for wildlife is what is needed to address these problems. However, a recent meta-analysis of AVC reduction measures revealed there was insufficient data (studies) to answer many of the most pressing questions of the efficacy of such mitigation measures (Rytwinski et al. 2016). This literature review aims to provide a current summary of which measures can successfully address both animal-vehicle collisions and the need for habitat connectivity.

References

ARTBA. 2018. American Road & Transportation Builders Association (ARTBA). https://www.artba.org/

Beebe, T.J.C. 2013. Effects of road mortality and mitigation measures on amphibian populations. Conservation Biology 27: 657-668.

Brehme, C., J. Tracey, L. McClenaghan & R. Fisher. 2013. Permeability of roads to movement of scrubland lizards and small mammals. Conservation Biology 27: 710-720.

D'Amico, M., A.P. Clevenger, J. Roman & E. Revilla. 2015. General versus specific surveys: Estimating the suitability of different road-crossing structures for small mammals. Journal of Wildlife Management 79: 854-860.

Epps, C.W., P.J. Palsbøll, J.D. Weyhausen, G.K. Roderick, R.R. Ramey & D.R. McCullough. 2005. Highways block gene flow and cause a rapid decline in genetic diversity of desert bighorn sheep. Ecology Letters 8, 1029-1038.

Fahrig, L. & T. Rytwinski. 2009. Effects of roads on animal abundance: an empirical review and synthesis. Ecology and Society 14(1): 21. [online] URL: http://www.ecologyandsociety.org/vol14/iss1/art21/

FHWA. 2020. Travel monitoring. Traffic volume trends. Federal Highway Administration, U.S. Department of Transportation, Washington DC, USA. https://www.fhwa.dot.gov/policyinformation/travel_monitoring/tvt.cfm

Found, R. & M.S. Boyce. 2011. Warning signs mitigate deer-vehicle collisions in an urban area. Wildlife Society Bulletin 35: 291-295.

<u>Huijser, M.P.</u>, P. McGowen, J. Fuller, A. Hardy, A. Kociolek, A.P. Clevenger, D. Smith & R. Ament. 2008. Wildlife-vehicle collision reduction study. Report to Congress. U.S. Department of Transportation, Federal Highway Administration, Washington D.C., USA.

Langley, R.L., S.A. Higgins & K. Brown Herrin. 2006. Risk factors associated with fatal animal-vehicle collisions in the United States, 1995–2004. Wilderness and Environmental Medicine 17 229-239.

Riley, S.P.D., J.P. Pollinger, R.M. Sauvajot, E.C. York, C. Bromley, T.K. Fuller & R.K. Wayne. 2006. A southern California freeway is a physical and social barrier to gene flow in carnivores. Molecular Ecology 15: 1733-1741.

Rytwinski T, K. Soanes, J.A.G Jaeger, L. Fahrig, C.S. Findlay & J. Houlahan. How effective is road mitigation at reducing road-Kill? A meta-analysis. PLoSOne2016;11(11):e0166941. https://doi.org/10.1371/journal.pone.0166941PMID:27870889

Van der Ree, R., C. Grilo & D. Smith. Ecology of roads: A practitioner's guide to impacts and mitigation. John Wiley & Sons Ltd. Chichester, United Kingdom.

CHAPTER 2

Methodology

Defining the Problem

While there is much emphasis on mitigation measures for large mammal-vehicle collisions in North America, crashes, dead animals, and associated costs and risks to humans are not the only reason mitigation for animals along highways may be considered (Van der Ree et al. 2015). The authors of this report distinguish five different categories of effects of roads and traffic on animals, particularly on native wild animal species (Figure 1):

- Habitat loss: e.g., the paved road surface, heavily altered environment through the roadbed with non-native substrate, and seeded species and mowing in the clear zone.
- Direct wildlife road mortality as a result of collisions with vehicles.
- Barrier to wildlife movements: e.g., animals do not cross the road as often as they would have crossed natural terrain and only a portion of the crossing attempts is successful.
- Decrease in habitat quality in a zone adjacent to the road: e.g., noise and light disturbance, air and water pollution, increased access to the areas adjacent to the highways for humans.
- Right-of-way habitat and corridor: Depending on the surrounding landscape the right-of-way can promote the spread of non-native or invasive species (surrounding landscape largely natural or semi-natural) or it can be a refugium for native species (surrounding landscape heavily impacted by humans).

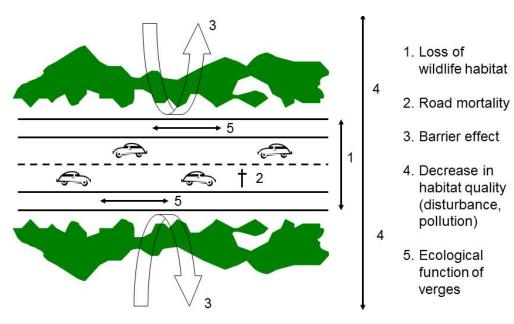


Figure 1: The effects of roads and traffic on wildlife.

If mitigation is required for habitat loss, barrier effects, a decrease in habitat quality in a zone adjacent to the road, or the ecological functioning of rights-of-way, other types of data are needed than Animal-Vehicle Collision (AVC) data. Examples of such data are: data on the quantity and quality of the habitat impacted, animal movement data, population viability analyses, data on noise or chemical pollutants, and the presence of non-native invasive species.

If only AVC data are used to identify and prioritize locations along highways that that may require mitigation measures for animals, then the concern is typically primarily with human safety and reducing direct road mortality of the animals. Depending on the region in North America, the most common large mammals and the most frequently reported large mammal species in crash and carcass removal databases include ungulates such as white-tailed deer (Odocoileus virginianus), mule deer (Odocoileus hemionus), elk (Cervus canadensis) and moose (Alces americanus). Crash data are typically collected by law enforcement personnel. For a crash to be entered into the database there is often a threshold (e.g. the minimum estimated vehicle repair cost is at least US \$1,000 and/or there are human injuries and human fatalities) (Huijser et al. 2007). Carcass data are typically collected by road maintenance crews when they remove carcasses of large mammals that are on the road or that are very visible from the road in the rightof-way and that are an immediate safety hazard or a distraction to drivers (Huijser et al. 2007). This may result in severe underreporting of the real number of AVCs (Lee et al. 2021). Note that carcass data are sometimes also collected or recorded by others, e.g. by personnel from natural resource management agencies, researchers, or the public. When identifying and prioritizing locations along highways for the reduction of collisions with wildlife, it is important to strike a balance between having substantial data and current data. Substantial data are needed to correctly identify the road sections of greatest concern, and this may require many years of data collection. However, road, traffic, and landscape characteristics typically change, and older data may no longer be representative of where collisions occur now and where measures are needed now.

If the concern is with direct road mortality for species or species groups other than common large mammals, then other data sources than crash data and carcass removal data may be required. A specific road-kill monitoring program may have to be developed as roadkill data on small and rare species are typically not available. Depending on the exact goals of the project and the associated requirements such data may be collected by personnel from natural resource management agencies, researchers or the public. Small species may require monitoring with slow speed, perhaps even traveling on foot (e.g. Teixeira et al. 2013). Rare species are not only rarely encountered, but the carcasses may be removed (legally or illegally) by others before agency personnel, researchers, or citizen scientists come by. If the interest is to reduce road mortality of rare species, it becomes increasingly likely that reducing roadkill is not only or not primarily about human safety; it becomes more about biological conservation. In this context, it may be a good strategy to not only focus on current road mortality hot spots, but to also address historic roadkill hot spots that may have acted as a population sink in the past and where the population is now so depleted that it no longer shows up as a hot spot for collisions (Teixeira et al. 2017). Therefore, sites that require mitigation for rare species may need to be primarily based on suitable habitat or corridors instead of carcass and crash data, which are inherently rare.

Decide on the Approach: Avoidance, Mitigation, or Compensation

While mitigation (reducing the severity of an impact) is common, avoidance is better and should generally be considered first (Cuperus et al. 1999). For example, the negative effects of roads and traffic may be avoided if a road is not constructed, or the most severe negative effects may be avoided by rerouting away from the most sensitive areas (Figure 2). If the effects cannot be avoided, mitigation is a logical second step. Mitigation is typically done in the road-effect zone (Figure 2) and may include measures aimed at reducing wildlife-vehicle collisions and reducing the barrier effect (e.g., through providing for safe wildlife crossing opportunities) (Huijser et al. 2008; Clevenger & Huijser 2011). However, mitigation may not always be possible, or the mitigation may not be sufficient. In such

situations, a third approach may be considered: compensation or mitigation off-site. Compensation may include increasing the size existing habitat patches, creating new habitat patches, or improving the connectivity between the habitat patches that would allow for larger, more connected, and more viable network populations. Finally, in some situations, a combination of avoidance, mitigation, and compensation may be implemented.

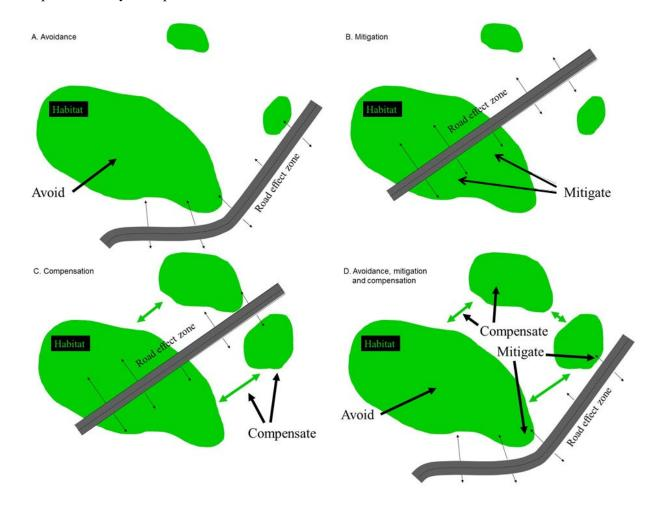


Figure 2: A three step approach: A. Avoidance, B. Mitigation, C. Compensation, D. Combination of avoidance, mitigation and compensation.

The Problem Definition and the Approach for this Project

For this project, the authors reviewed measures that aim to:

- 1. Improve human safety through reducing collisions with large animals, including large wild mammal species, select free roaming large feral species, and select free roaming large livestock species.
- 2. Improve or maintain habitat connectivity for terrestrial wildlife species and selected feral species through safe crossing opportunities.

For this project, "large wild mammal species" are species that have a body size and weight larger than a coyote (*Canis latrans*); "feral species" are defined as horses (*Equus ferus*, sometimes referred to as "mustangs" or "wild horses") and donkeys (*Equus africanus asinus*, sometimes referred to as "wild donkeys" or "burros") that have escaped from captivity, that have been set free on purpose, or that are descendants from such individuals, and that now live similar to a wild animal species; and "free roaming large livestock species" are defined as cattle and horses that are domesticated, that have owners, and that are kept and raised in an agricultural setting for food, other animal products, or physical labor, but whose movements are not fully restricted and that have access to some highway sections because livestock fences along the right-of-way are either absent or not functional. For this project "terrestrial wildlife species" include mammals (no minimum size for the species), reptiles, and amphibians that are fully or predominantly terrestrial (excluding flying species and arboreal species). Invertebrates are also excluded from this literature review.

For this literature review, the authors included articles in peer-reviewed journals, reports, and other publications and sources that related to AVCs and habitat connectivity across roads for terrestrial wildlife species, feral horses and donkeys, and free roaming large livestock species (i.e. cattle and horses). Although focused on North America, the review also included information from other parts of the world. Each of the authors of the literature review focused on mitigation measures that they were most familiar with given their previous experiences. This maximized the inclusion of relevant sources and a coherent synthesis for each measure or group of measures.

The report is divided into three main sections based on species size and whether the animals were wild species or domesticated species:

- 1. Large wild mammals (larger than a coyote);
- 2. Free roaming large feral species (i.e. "wild horses" and burros) and free roaming large livestock species (i.e. cattle and horses); and,
- 3. Small- to medium-sized animal species (i.e. mammals up to coyote size, reptiles, and amphibians).

The mitigation measures were further grouped into measures that seek to influence driver behavior, those that seek to influence animal presence or behavior around roads, and those that seek to physically separate animals from vehicles.

In addition to summarizing the effectiveness of the measures in reducing AVCs, the authors evaluated whether the measures also reduced the barrier effect of the road and traffic. While a reduction in AVCs could mean that more animals reach the other side of the road successfully, the authors of this report did not consider this to reduce the barrier effect of the transportation corridor. To reduce the barrier effect of a road, the measure needs to make it more attractive or easier for animals to successfully cross to the other side of the road. Lastly, when available, costs or relative costs of implementing the measure were documented.

References

Clevenger, A.P. & M.P. Huijser. 2011. Wildlife crossing structure handbook. Design and evaluation in North America. Department of Transportation, Federal Highway Administration, Washington D.C., USA. Available from the internet:

http://www.westerntransportationinstitute.org/documents/reports/425259 Final Report.pdf

Cuperus, R., K.J. Canters, H.A. Udo de Haes & D.S. Friedman. 1999. Guidelines for ecological compensation associated with highways. Biological Conservation 90: 41-51.

Huijser, M.P., J. Fuller, M.E. Wagner, A. Hardy & A.P. Clevenger. 2007. Animal-vehicle collision data collection. A synthesis of highway practice. NCHRP Synthesis 370. Project 20-05/Topic 37-12. Transportation Research Board of the National Academies, Washington DC, USA. Available from the internet: http://www.trb.org/news/blurb_detail.asp?id=8422

<u>Huijser, M.P.</u>, P. McGowen, J. Fuller, A. Hardy, A. Kociolek, A.P. Clevenger, D. Smith & R. Ament. 2008. Wildlife-vehicle collision reduction study. Report to Congress. U.S. Department of Transportation, Federal Highway Administration, Washington D.C., USA.

Lee, T.S., K. Rondeau, R. Schaufele, A.P. Clevenger & D. Duke. 2021. Developing a correction factor to apply to animal—vehicle collision data for improved road mitigation measures. Wildlife Research 48: 501–510. https://doi.org/10.1071/WR20090

Teixeira, F.Z., A.V.P. Coelho, I.B. Esperandio & A. Kindel. 2013. Vertebrate road mortality estimates: Effects of sampling methods and carcass removal. Biological Conservation 157: 317-323.

Teixeira, F.Z., A. Kindel, S.M. Hartz, S. Mitchell & L. Fahrig. 2017. When road-kill hotspots do not indicate the best sites for road-kill mitigation. Journal of Applied Ecology 54: 1544-1551.

CHAPTER 3

Large Wild Mammals

This chapter focuses on measures to reduce collisions with large wild mammals (larger than a coyote (*Canis latrans*)). The mitigation measures were further grouped into measures that seek to influence driver behavior, those that seek to influence animal presence or behavior around roads, and those that seek to physically separate animals from vehicles. The authors summarized the effectiveness of the measures in reducing Animal-Vehicle Collisions (AVCs) and evaluated whether these measures maintain or improve habitat connectivity for wildlife or have negative side effects on wildlife. While a reduction in AVCs could mean that more animals reach the other side of the road successfully, the authors of this report did not consider this to reduce the barrier effect of the transportation corridor. To reduce the barrier effect, the measure needs to "make it more attractive or easier for animals to successfully cross to the other side of the road". Lastly, when available, costs or relative costs of implementing the measure were documented.

Note that the identification and prioritization process for road sections that may qualify for mitigation measures influences the outcome. For example, road sections that have a high number of collisions with large and common wild mammals (e.g. deer and other large ungulate species) may be different from road sections where habitat connectivity is critical to the long-term presence of rare species in the landscape which may not have a body size that is large enough to be a threat to human safety (e.g. threatened or endangered amphibians and reptiles).

In the United States and Europe, most of the large wild mammal-vehicle collisions occur in the fall (October-December) with a smaller peak in the spring and early summer (May-June) (Groot Bruinderink & Hazebroek 1996, Huijser et al. 2008). Large wild mammal-vehicle collisions predominantly occur in the dark, especially around dusk till midnight, and around dawn (Groot Bruinderink & Hazebroek 1996, Huijser et al. 2008).

References

Groot Bruinderink, G.W.T.A. & E. Hazebroek. 1996. Ungulate traffic collisions in Europe. Conservation Biology 10:4: 1059-1067.

<u>Huijser, M.P.</u>, P. McGowen, J. Fuller, A. Hardy, A. Kociolek, A.P. Clevenger, D. Smith & R. Ament. 2008. Wildlife-vehicle collision reduction study. Report to Congress. U.S. Department of Transportation, Federal Highway Administration, Washington D.C., USA.

Mitigation Measures Aimed at Influencing Driver Behavior

Public Information

Summary

The effectiveness of education and public information campaigns in reducing AVCs is not known and could potentially be zero. Public knowledge and education efforts do not reduce the barrier effect of roads and traffic on wildlife as the measures do not make it any easier for animals to cross the road.

Detailed Information

Brief Descriptive Narrative

Public information and education campaigns aim to increase the driving public's awareness of AVCs and inform motorists how to avoid them or reduce their severity. Common methods to distribute information to the public is through media such as newspapers, mailed brochures, flyers, billboards, roadside kiosks, magazines; the internet, TV, and radio (e.g. WCPP 2019). Measuring or estimating the number of motorists who receive the information and then, as a result, implement behavioral changes based on the new information is difficult to quantify. However, it is thought important to target the right demographic, and it is essential be provide concrete suggestions, in this case safe driving tactics that can reduce the risk of a collision (Kioko et al. 2015, Rea et al. 2018, Riley & Marcoux 2006). However, strong beliefs and desires are not easily changed via education, and as a result many people do not want to receive further education (Kioko et al. 2015, Ramp et al. 2016, Urbanek et al. 2015). Furthermore, the accumulation of knowledge does not always translate into changing habits; motorists do not always make the correct maneuver even when they know what to do and what not to do (Vanlaar et al. 2019). Other more direct methods are information given during license and registration renewal, or driver education classes.

Driving simulators allow researchers to implement a comparative study between different groups; a control group and one exposed to education programs aimed at avoiding hazards (Antonson et al. 2015). Teenagers who used a computer-based education tool scored higher on both a driver behavior scale and rural safety scale (Kumfer et al. 2017). They demonstrated better knowledge and awareness while driving and were quicker at identifying hazards and quicker to react. Hazard perception training may result in drivers recognizing hazards earlier, identifying the risk, and braking earlier (Beanland et al. 2013, Riley & Marcoux 2006). Simulations were used to document the effectiveness of radio warning messages for collisions with wildlife. These messages caused the highest reduction in speed and were enhanced when coupled with wildlife warning signs (Jägerbran & Antonson 2016).

One method to identify if educational efforts are beneficial is through the distribution of surveys regarding AVCs and their causal factors. These surveys indicate that the general public's knowledge of the important factors association with collisions with deer is low (Riley & Marcoux 2006). Most drivers involved in collisions with deer believe their collision could not have been prevented (Kioko et al. 2015, Riley & Marcoux 2006). However, people that have had more exposure are more likely to think AVCs are not a serious issue (Ramp et al. 2016).

Collision Reduction/Direct Road Mortality Reduction

The effectiveness of education and public information campaigns in reducing AVCs is not known and could potentially be zero.

Barrier Effect Reduction

Public knowledge and education efforts do not reduce the barrier effect of roads and traffic on wildlife as the measures do not make it any easier for animals to cross the road.

Potential Undesirable Side Effects

There are no apparent undesirable side effects of public information or education campaigns or programs regarding AVCs.

Costs of the Measure

- Radio ads \$200 to \$5,000 a week.
- TV ads \$200 to \$1500 locally for 30 seconds. \$123,000 average for national broadcasts.
- 1000 mailed flyers about \$236, at \$0.05 a print and \$0.186 postage rates (2018 USPS postage rates).

References

Antonson, H., A. Jägerbrand & C. Ahlström. 2015. Experiencing moose and landscape while driving: a simulator and questionnaire study. Journal of Environmental Psychology 41: 91-100.

Beanland, V., N. Goode, P.M. Salmon & M.G. Lenné. 2013. Is there a case for driver training? A review of the efficacy of pre- and post-license driver training. Safety Science 51: 127-137.

Jägerbrand, A.K. & H. Antonson. 2016. Driving behaviour responses to a moose encounter, automatic speed camera, wildlife warning sign and radio message determined in a factorial simulator study. Accident Analysis and Prevention 86: 229-238.

Kioko, J., C. Kiffner, P. Phillips, C. Patterson-Abrolat, W. Collinson & S. Katers. 2015. Driver knowledge and attitudes on animal vehicle collisions in Northern Tanzania. Tropical Conservation Science 8(2): 352-366.

Kumfer, W., H. Liu, D. Wu, D. Wei & S. Sama. 2017. Development of a supplementary driver education tool for teenage drivers on rural roads. Safety Science 98: 136-144.

Ramp, D., V.K. Wilson & D.B. Croft. 2016. Contradiction and complacency shape attitudes towards the toll of roads on wildlife. Animals 40; doi:10.3390/ani6060040.

Rea, R.V., C.J. Johnson, D.A. Aitken, K.N. Child & G. Hesse. 2018. Dash cam videos on YouTubeTM offer insight into factors related to moose-vehicle collisions. Accident Analysis and Prevention 118: 207-213.

Riley, S.J. & A. Marcoux. 2006. Deer-vehicle collisions: an understanding of accident characteristics and drivers' attitudes, awareness, and involvement. Research Report RC-1475. Michigan Department of Transportation, Department of Fisheries and Wildlife, Michigan State University, Lansing, Michigan, USA.

Urbanek, R.E., C.K. Nielsen, M.A. Davenport, & B.D. Woodson. 2015. Perceived and desired outcomes of suburban deer management methods. The Journal of Wildlife Management 79(4): 647-661. DOI: 10.1002/jwmg.871

Vanlaar, W.G.M., H. Barrett, M.M. Hing, S.W. Brown & R.D. Robertson. 2019. Canadian wildlife-vehicle collisions: an examination of knowledge and behavior for collision prevention. Journal of Safety Research 68: 181-186.

WCPP. 2019. Wildlife collision prevention program. Annual report 2018/2019. Wildlife Collision Prevention Program / British Columbia Conservation Foundation https://www.wildlifecollisions.ca/docs/wcpp annualreport 18-19 final.pdf

Standard, Enhanced and Seasonal Warning Signs

Summary

Standard and enhanced wildlife warning signs are generally not effective in reducing wildlife-vehicle collisions, unless they are very time and location specific. Seasonal wildlife warning signs can reduce collisions with large wild mammals somewhat (9-50%), but data are sparse and variable. Warning signs do not reduce the barrier effect of roads and traffic.

Detailed Information

Brief Descriptive Narrative

Standard wildlife warning signs are typically manufactured in the same style as other traffic warning signs, which is usually country dependent. Most signs depict a stylized large mammal species that is common, widespread and large enough to be a safety concern for motorists (e.g. white-tailed deer in the United States). Enhanced wildlife warning signs tend to be larger than standard signs, they may have flashing lights or bright flags attached to them, and they may also include eye-catching or perhaps even disturbing illustrations, images of certain species that the warning relates to, collision statistics or other customized text. These characteristics aim to capture the attention of motorists and educate them about the safety and nature conservation impact of wildlife-vehicle collisions. Enhanced warning signs are generally more frequently observed and recalled by drivers than standard warning signs (Summala & Hietamaki 1984). They are normally installed at road sections that have a relatively high number of collisions or in areas where species of conservation concern occur. Temporal wildlife warning signs warn drivers of wildlife presence during specific times of the year or day. These signs tend to be species specific and may only be visible to drivers during the most hazardous time of the year or day (e.g. signs that fold in half and are removed in the off season, or variable message signs that are activated at certain times of the year or day (i.e. electronic signs with programmable text or symbols)). Seasonal warning signs may be placed where roads intersect migration corridors (e.g. mule deer migration routes in the western United States) or where species are attracted to the highway during specific times of the year (e.g. bighorn sheep licking road salt in specific areas in the Rocky Mountains in North America). If the warning relates to certain hours of the day, the signs may be permanent, but their message may be enhanced during the time of the day with peak wildlife activity (e.g. flashing lights around dusk and dawn) or the message may only be visible during the most hazardous hours of the day.

Standard and enhanced wildlife warning signs are typically considered effective if they result in a reduction in the number of collisions with large wild mammals. Other parameters may also be used to measure effectiveness, such as a reduction in vehicle speed or other driver responses such as touching the brakes or being more alert. While drivers may reduce vehicle speed in response to standard and enhanced signs (Pojar et al. 1975, Al-Ghamdi & AlGadhi 2004, Rogers 2004, Sullivan et al. 2004), the majority of studies of the effectiveness of these sign types in reducing collisions concluded that they were not effective (e.g. Pojar et al. 1975, Coulson 1982, Rogers 2004, Meyer 2006, Bullock et al. 2011). However, some have found standard warning signs to be effective (34% reduction in collisions) immediately after installation at recently identified hot spots (Found & Boyce 2011), or in conjunction with a fake animal (a snake) on the road (Collinson et al. 2019). Data on the effectiveness of temporal signs suggest that they can be effective in reducing collisions. Temporal warning signs can reduce collisions, although effectiveness varies substantially (9–50%) (Sullivan et al. 2004, CDOT 2012). These patterns of when seasonal, enhanced or temporal signs are or can be effective seems to be associated with the signs being more precise in location and time. However, most standard or enhanced wildlife warning signs are applied over long road sections and are not necessarily only applied at the times with the highest risk (review in Huijser et al. 2015). Implementing standard or enhanced wildlife warning signs may still be required or desirable to limit liability concerns. While standard and enhanced signs have some

educational value, one could also argue that drivers may wrongfully think that these sign types reduce collisions and consequently do not support more effective mitigation measures that may be more expensive.

Collision Reduction/Direct Road Mortality Reduction

Standard and enhanced wildlife warning signs: not effective in reducing wildlife-vehicle collisions, unless they are very time and location specific (Huijser et al. 2015). Seasonal wildlife warning signs can reduce collisions with large wild mammals somewhat (9-50%), but data are sparse and variable (Sullivan et al. 2004, CDOT 2012).

Barrier Effect Reduction

Wildlife warning signs aim to warn drivers and urge them to be more attentive to wildlife that may be on or near the road and/or reduce their speed. The primary goal of wildlife warning signs is to improve human safety by reducing the rate and severity of wildlife-vehicle collisions. The concern is not explicitly nor primarily with providing safe and effective crossing opportunities for wildlife because 1. Wildlife warning signs do not make it any more attractive for wildlife to approach and cross the road; 2. Warning signs do not change the fact that roads are linear open areas without cover with an unnatural substrate (usually asphalt or concrete) and traffic; 3. Wildlife warning signs do not reduce the traffic volume and animals still have to avoid vehicles while crossing the road; and 4. Wildlife warning signs should be located at wildlife-vehicle collision hotspots, not where wildlife crosses the road successfully or locations that need improved connectivity to enhance population viability. However, depending on the type of sign, drivers may be more attentive and may (slightly) reduce their speed. This may increase the rate of successful road crossings for some wildlife. However, in some situations, drivers feel that evasive maneuvers would be too dangerous to them or other humans, and they may choose to hit the animal. Other drivers will actually aim to hit and kill certain species, especially species that are small in body size and that are unlikely to result in vehicle damage (e.g. most reptile species including snakes), and they may use the information provided by the warning signs to be more alert and try and hit the animals (Ashley et al. 2007). In conclusion, wildlife warning signs do not reduce the barrier effect of a transportation corridor.

Potential Undesirable Side Effects

Signs cause distraction and this can lead to other crashes as drivers pay less attention to the road and other vehicles. This is especially true for enhanced wildlife warning signs that are designed to attract attention of the drivers, and this may be a reason to avoid implementing signs that are designed to attract more attention from drivers than "standard" wildlife warning signs. Signs that are relatively unique depicting unusual species are also frequently stolen (Gunson & Schueler 2012). Furthermore, warning signs for certain species may also make poachers more aware of where they should target their efforts.

Costs of the Measure

Seasonal wildlife warning signs were estimated at US\$ 400 for a large sign, and US\$ 80 for two flashing lights (Sullivan et al. 2004).

References

Al-Ghamdi, A.S. & S.A. AlGadhi. 2004. Warning signs as countermeasures to camel-vehicle collisions in Saudi Arabia. Accident Analysis & Prevention 36: 749-760.

Ashley, E.P., A. Kosloski & S.A. Petrie. 2007. Incidence of intentional vehicle–reptile collisions. Human Dimensions of Wildlife 12: 137-143.

Collinson, W.J., C. Marneweck & H.T. Davies-Mostert. 2019. Protecting the protected: reducing wildlife roadkill in protected areas. Animal Conservation 2019. doi:10.1111/acv.12481

Bullock, K.L., G. Malan & M.D. Pretorius. 2011. Mammal and bird road mortalities on the Upington to Twee Rivieren main road in the southern Kalahari, South Africa. African Zoology 46: 60-71.

Coulson, G.M. 1982. Road kills of Macropods on a section of highway in central Victoria Australia. Australian Wildlife Research 9: 21-26.

Found, R. & M.S. Boyce. 2011. Warning signs mitigate deer-vehicle collisions in an urban area. Wildlife Society Bulletin 35: 291-295.

Gunson, K.E. & F.W. Schueler. 2012. Effective placement of road mitigation using lessons learned from turtle crossing signs in Ontario. Ecological Restoration 30: 329-334.

Huijser, M.P., C. Mosler-Berger, M. Olsson & M. Strein. 2015. Wildlife warning signs and animal detection systems aimed at reducing wildlife-vehicle collisions. pp. 198-212. In: R. Van der Ree, C. Grilo & D. Smith. Ecology of roads: A practitioner's guide to impacts and mitigation. John Wiley & Sons Ltd. Chichester, United Kingdom.

Meyer, E. 2006. Assessing the effectiveness of deer warning signs. Final report. Report no. K-TRAN: KU-03-6. The University of Kansas, Lawrence, Kansas, USA.

Pojar, T.M., R.A. Prosence, D.F. Reed & T.N. Woodard. 1975. Effectiveness of a lighted, animated deer crossing sign. The Journal of Wildlife Management 39: 87-91.

Rogers, E. 2004. An ecological landscape study of deer-vehicle collisions in Kent County, Michigan. Report prepared for Kent County Road Commission, Grand Rapids, Michigan. White Water Associates, Amasa, Michigan, USA.

Sullivan, T.L., A.F. Williams, T.A. Messmer, L.A. Hellinga & S.Y. Kyrychenko. 2004. Effectiveness of temporary warning signs in reducing deer-vehicle collisions during mule deer migrations. Wildlife Society Bulletin 32: 907-915.

Summala, H. & J. Hietamaki. 1984. Drivers' immediate responses to traffic signs. Ergonomics 27: 205-216.

Roadside Animal Detection Systems

Summary

Animal detection systems use electronic sensors installed along the roadside to detect large animals (i.e. deer size and larger) that approach the road; signs are then activated to warn drivers. These signs are very specific in time and place. Animal detection systems can reduce wildlife-vehicle collisions with large mammals by 33-97% provided that the sensors detect the target species. However, animal detection systems should still be considered experimental and implementation should be regarded as a high-risk project as many projects fail because of technological, management, financial, or maintenance issues. Most animal detection systems are more difficult to develop for small or medium sized animal species because they are more difficult to detect reliably. Similar to standard, enhanced and seasonal warning signs, animal detection systems do not address the barrier effect of a highway and associated traffic.

Detailed Information

Brief Descriptive Narrative

Animal detection systems use electronic sensors installed along the roadside to detect large animals (i.e. deer size and larger) that approach the road; signs are then activated to warn drivers (Huijser et al. 2015). These signs are very specific in time and place. However, current animal detection systems are more difficult to develop for small or medium sized animal species because they are more difficult to detect reliably. The effectiveness of animal detection systems is variable, but they appear to reduce wildlife-vehicle collisions with large mammals by 33-97% provided that the sensors detect the target species reliably (Mosler-Berger & Romer 2003, Huijser et al. 2006, Dai et al. 2009, Gagnon et al. 2010, 2019, Strein 2010, MnDOT 2011, Sharafsaleh et al. 2012). Since the risk of severe crashes increases exponentially with increasing vehicle speed (Kloeden et al. 1997), it is useful to also evaluate the potential effect of activated warning signs associated with animal detection systems on vehicle speed. Drivers tend to reduce their speed somewhat (<5 km/h) (Kistler 1998, Muurinen & Ristola 1999, Hammond & Wade 2004, Huijser et al. 2006, Huijser et al. 2017, Grace et al. 2017) or more substantially $(\ge 5-22 \text{ km/h})$ in response to activated signs of animal detection systems (Kistler 1998, Kinley et al. 2003, Gordon et al. 2004, Gagnon et al. 2010, 2019, Sharafsaleh et al. 2012, Huijser et al. 2017). The greatest reductions in vehicle speed seem to occur when the signs are associated with advisory or mandatory speed limit reductions or if road conditions and visibility for drivers are poor (Kistler 1998, Muurinen & Ristola 1999, Huijser et al. 2017).

Actual and perceived reliability can differ as drivers may rarely see animals on or along the road when the warning signs are activated (Sharafsaleh et al. 2012), or they may see animals in the proximity of the road with the warning signs turned off as the animals are beyond the range of the sensors. Regardless, in order to inform the driver adequately, it is important that the warning signs are relatively close together. A driver should not pass a warning sign without being able to see and interpret the next warning sign should it be activated. This may require a modification of the guidelines for sign placement which tend to be based on static signs rather than signs that display no message at all unless a danger has been detected. Many animal detection systems have a portion of the warning signs visible all the time (e.g. an additional flashing light is activated after a detection has occurred). However, it is best if no message is displayed at all, unless an animal has been detected to minimize the likelihood that drivers ignore activated signs and to avoid oversaturating the roadside with signs. Additional standard signs spaced at relatively great distances can then still address potential liability issues.

Animal detection systems should still be considered experimental and implementation should be regarded as a high-risk project as many projects fail because of technological, management, financial, or maintenance issues (Huijser & McGowen 2003, Huijser et al. 2006, 2009a, 2009b, 2017, Sharafsaleh et al. 2012, Huijser et al. 2017). Detection systems are experimental with regard to the level of certainty that a system will be

operating as desired by a particular date - especially in detecting the target species with sufficient reliability - and a relatively wide and variable range of effectiveness in reducing wildlife-vehicle collisions. The latter is probably associated with the different types of detection technologies and the great variability in the signs presented to drivers. Note that animal detection systems do not address the barrier effect of a highway and associated traffic.

Collision Reduction/Direct Road Mortality Reduction

Animal detection systems can reduce wildlife-vehicle collisions with large mammals by 33-97% provided that the sensors detect the target species reliably (Mosler-Berger & Romer 2003, Huijser et al. 2006, Dai et al. 2009, Gagnon et al. 2010, Strein 2010, MnDOT 2011, Sharafsaleh et al. 2012). However, animal detection systems should still be considered experimental and implementation should be regarded as a high-risk project as many projects fail because of technological, management, financial, or maintenance issues. Most animal detection systems are more difficult to develop for small or medium sized animal species because they are harder to detect reliably, especially in tall vegetation.

Barrier Effect Reduction (=provision of safe crossing opportunities)

Similar to standard, enhanced and seasonal warning signs, animal detection systems do not address the barrier effect of a highway and associated traffic.

Potential Undesirable Side Effects

Since many animal detection system projects suffer from technological, management, financial, or maintenance issues, and because there can be a disconnect between perceived and actual reliability of the system by the public, animal detection systems are often viewed negatively by the public. Further, there are potential issues with liability if a system fails to detect a large mammal, or if sudden braking in response to an activated warning sign results in a rear-end collision. In addition, activated warning signs may also make poachers more aware of where and when they should target their efforts.

Costs of the Measure

Highly variable (e.g. \$65,000-\$333,000 per mile road length), depending on the technology topography, curvature, and access roads (Huijser et al. 2009c, Pers. comm. Deb Wambach, Montana Department of Transportation).

References

Dai, Q., R. Young & S. Vander Giessen. 2009. Evaluation of an active wildlife-sensing and driver warning system at Trapper's Point. FHWA-WY-09/03F. Department of Civil and Architectural Engineering, University of Wyoming, Laramie, Wyoming, USA.

Gagnon, J.W., N.L. Dodd, S.C. Sprague, K. Ogren & R.E. Schweinsburg. 2010. Preacher Canyon wildlife fence and crosswalk enhancement project evaluation. State Route 260. Final report – Project JPA 04-088. Arizona Game and Fish Department, Phoenix, Arizona, USA.

Gagnon, J.W., N.L. Dodd, S.C. Sprague, K.S. Ogren, C.D. Loberger & R.E. Schweinsburg. 2019. Animal-activated highway crosswalk: long-term impact on elk-vehicle collisions, vehicle speeds, and motorist braking response. Human Dimensions of Wildlife, 24:2, 132-147, DOI: 10.1080/10871209.2019.1551586

Gordon, K.M., M.C. McKinstry & S.H. Anderson. 2004. Motorist response to a deer-sensing warning system. Wildlife Society Bulletin 32: 565–573.

- Grace, M.K., D.J. Smith, R.F. Noss. 2017. Reducing the threat of wildlife-vehicle collisions during peak tourism periods using a roadside animal detection system. Accident Analysis and Prevention 109: 55-61.
- Hammond, C. & M.G. Wade. 2004. Deer avoidance: the assessment of real-world enhanced deer signage in a virtual environment. Final report. Minnesota Department of Transportation, St. Paul, Minnesota, USA. Available from: http://www.lrrb.gen.mn.us/pdf/200413.pdf
- Huijser, M.P. & P.T. McGowen. 2003. Overview of animal detection and animal warning systems in North America and Europe. Pages 368-382 in: C.L. Irwin, P. Garrett, and K.P. McDermott (eds.). 2003 Proceedings of the International Conference on Ecology and Transportation. Center for Transportation and the Environment, North Carolina State University, Raleigh, North Carolina, USA.
- <u>Huijser, M.P.</u>, P.T. McGowen, W. Camel, A. Hardy, P. Wright, A.P. Clevenger, L. Salsman & T. Wilson. 2006. Animal vehicle crash mitigation using advanced technology. Phase I: Review, design and implementation. SPR 3(076). FHWA-OR-TPF-07-01, Western Transportation Institute Montana State University, Bozeman, Montana, USA.
- Huijser, M.P., T.D. Holland, M. Blank, M.C. Greenwood, P.T. McGowen, B. Hubbard & S. Wang. 2009a. The comparison of animal detection systems in a test-bed: A quantitative comparison of system reliability and experiences with operation and maintenance. Final report. FHWA/MT-09-002/5048. Western Transportation Institute Montana State University, Bozeman, Montana, USA. Available from: http://www.westerntransportationinstitute.org/documents/reports/4W0049_Final_Report.pdf
- Huijser, M.P., T.D. Holland, A.V. Kociolek, A.M. Barkdoll & J.D. Schwalm. 2009b. Animal-vehicle crash mitigation using advanced technology. Phase II: System effectiveness and system acceptance. SPR3(076) & Misc. contract & agreement no. 17,363. Western Transportation Institute Montana State University, Bozeman, Montana, USA. Available from: http://www.oregon.gov/ODOT/TD/TP_RES/docs/Reports/2009/Animal_Vehicle_Ph2.pdf
- Huijser, M.P., J.W. Duffield, A.P. Clevenger, R.J. Ament & P.T. McGowen. 2009c. Cost–benefit analyses of mitigation measures aimed at reducing collisions with large ungulates in the United States and Canada; a decision support tool. Ecology and Society 14(2): 15. [online] URL: http://www.ecologyandsociety.org/viewissue.php?sf=41
- Huijser, M.P., C. Mosler-Berger, M. Olsson & M. Strein. 2015. Wildlife warning signs and animal detection systems aimed at reducing wildlife-vehicle collisions. pp. 198-212. In: R. Van der Ree, C. Grilo & D. Smith. Ecology of roads: A practitioner's guide to impacts and mitigation. John Wiley & Sons Ltd. Chichester, United Kingdom.
- Huijser, M.P., E.R. Fairbank & F.D. Abra. 2017. The reliability and effectiveness of a radar-based animal detection system. Report FHWA-ID-17-247. Idaho Department of Transportation (ITD), Boise, Idaho, USA.
- Kinley, T.A., N.J. Newhouse & H.N. Page. 2003. Evaluation of the wildlife protection system deployed on Highway 93 in Kootenay National Park during autumn, 2003. Sylvan Consulting Ltd., Invermere, British Columbia, Canada.
- Kistler, R. 1998. Wissenschaftliche Begleitung der Wildwarnanlagen Calstrom WWA-12-S. July 1995-November 1997. Schlussbericht. Infodienst Wildbiologie & Oekologie, Zurich, Switzerland.

Kloeden, C.N., A.J. McLean, V.M. Moore & G. Ponte. 1997. Traveling speed and the risk of crash involvement. Volume 1 – findings. NHMRC Road Accident Research Unit, University of Adelaide, Adelaide, Australia.

Minnesota Department of Transportation (MnDOT). 2011. Deer detection and warning system. MnDOT, St. Paul, MN. Available from: http://www.dot.state.mn.us/signs/deer.html

Mosler-Berger, Chr. & J. Romer. 2003. Wildwarnsystem CALSTROM. Wildbiologie 3: 1-12.

Muurinen, I. & T. Ristola. 1999. Elk accidents can be reduced by using transport telematics. Finncontact 7(1): 7-8. Available from: http://www.tiehallinto.fi/fc/fc199.pdf.

Sharafsaleh, M.(A.), M. Huijser, C. Nowakowski, M.C. Greenwood, L. Hayden, J. Felder & M. Wang. 2012. Evaluation of an animal warning system effectiveness. Phase Two – final report, California PATH research report, UCB-ITS-PRR-2012-12. California PATH Program, University of California at Berkeley, Berkeley, California, USA.

Strein, M. 2010. Restoring permeability of roads for wildlife: wildlife warning systems in practice. p. 77. Programme and book of abstracts. 2010 IENE international conference on ecology and transportation: improving connections in a changing environment. 27 September–1 October 2010, Velence, Hungary.

On-board Vehicle Animal Detection and Warning Systems

Summary

The effectiveness of on-board animal detection and warning systems in reducing AVCs is unknown. Similar to roadside animal detection systems, on-board animal detection systems do not address the barrier effect of a highway and associated traffic.

Detailed Information

Brief Descriptive Narrative

Driver assistance hardware and software and autonomous vehicles are rapidly being developed, introduced, and improved. Artificial intelligence is being combined with an array of on-board sensors; together they are transforming mobility (Hecht 2018). This technology aims to reduce the probability of crashes with large animal species. These sensors have already been incorporated into commercially produced vehicles. In addition to sensors integrated into vehicles, high risk road sections and high-risk times may also be identified through crash and carcass data collected by road maintenance personnel, law enforcement personnel, or the general public through a citizen science program. Such information may be based on historic data (e.g. accumulated over recent several years), but it can also be based on real-time observations using mobile devices and Global Positioning Systems (GPS) coordinates for observations of dead or alive animals on or near the road. Such route planners can also suggest alternative routes that have lower risk for AVCs.

Regardless of the level of human control of the vehicle, sensors and driver warning systems in vehicles are developed and implemented to address a wide range of potential collision situations, (i.e. rear-end crashes, crashes with pedestrians and bicyclists). Some of the sensors and driver warning systems are also aimed at reducing AVCs. There are five types of sensors used by the auto industry: long-range radar, short/medium-range radar, ultrasound, optical cameras and lidar (Hecht 2018). Lidar is used to identify moving wildlife and pedestrians. The different types of sensor technology have different uses and varying capabilities under different environmental conditions (Xique et al. 2018). Thus, having multiple sensor types and redundant warning systems has been found to increase reliability under varying environmental and traffic conditions (Dennis et al. 2018).

There are several driver assistance systems available commercially for vehicles in the United States that focus on large animals. A Swedish company has developed Autoliv which is a vehicle mounted night vision animal detection system used by several car manufacturers, including Audi, BMW, Mercedes and Daimler (Foslund & Bjarkefur 2014). The infrared-based system is designed to identify animals, partially occluded animals and animals at all angles. It has a very low level of false positives - one such event per year (Foslund & Bjarkefur 2014). Volvo has developed a radar-based system to identify large animals, so that it can operate effectively both day and night (Adams 2017).

Another type of vehicle-based driver warning system uses crowd sourced data sent to a driver's mobile device in a vehicle. Waze, the Israeli-developed app for mobile devices reports allows users to report dead or live animals along the road. Based on thousands of these reports, Waze creates a map of the most dangerous road segments for AVCs (Cohen 2017). Other applications that use crowd sourcing include Google Maps and Apple Maps. Such route planners can also suggest alternative routes that have lower risk for AVCs.

Commercial applications for on board driver warning systems for AVCs continue to be developed and improved, which increases the reliability of these systems in detecting large animals on or near roads. Most of the scientific journal articles and white papers on this topic are restricted to evaluating the technological capabilities and the reliability of the sensors and warning systems. Unfortunately, studies that evaluate the effectiveness in reducing AVCs are lacking.

Collision Reduction/Direct Road Mortality Reduction

There are no known studies evaluating the potential reduction in AVCs through the use of vehicle-based sensors and driver warning systems.

Barrier Effect Reduction

Vehicle-based identification systems focus on reducing crashes and do not reduce the barrier effect of roads and traffic.

Potential Undesirable Side Effects

The public may feel that AVC reductions based on vehicular detection systems protects them against crashes with large mammals. However, topography, tall vegetation in the right-of-way, and curves can all reduce the effective range of the sensors. In addition, not all animals are on or immediately adjacent to the road already when vehicles approach. Animals can also approach the road quickly and are not necessarily detected at the far end of the range of the sensors that typically can only cover the road ahead and a narrow strip adjacent to the pavement. Narrow rights-of-way, topography and vegetation severely limit the range of the sensors off to the side of vehicles. The limited detection range to the side of a road can suppress the effectiveness of on-board vehicle detection systems and lead to an erosion of confidence in the reliability and effectiveness of these systems. Collision avoidance systems in general allow vehicles to have smaller gaps between them. This increases the capacity of a road. Reduced gap times between vehicles and increased traffic volume can further increase the barrier effect of a road for wildlife.

Costs of the Measure

The price of vehicle-based animal detection systems is unknown as they have been incorporated into the overall cost of the vehicle. The cost for crowd sourcing applications for mobile devices, such as Waze, Google Map and Apple Map is usually zero. The normal cost of the mobile device, such as cellular phone or computer tablet, that uses the crowd sourcing application can vary from a couple hundred to over a thousand dollars per unit.

References

Adams, E. 2017. Volvo's cars now spot moose and hit the brakes for you. Wired Magazine, online at: https://www.wired.com/2017/01/volvos-cars-now-spot-moose-hit-brakes/

Cohen, B. 2017. Waze for wildlife: GPS app is looking out for animals. Online news from the Grapevine, https://www.fromthegrapevine.com/nature/waze-wildlife-popular-gps-app-looking-out-animals-roadkill

Dennis, E.P., W. Buller, I.J. Xique, Z.B. Fard, B. Hart & G. Brannon. 2018. Comparative analysis of sensor types for driver assistance and automated driving systems. Transportation Research Board.

Forslund D & J. Bjarkefur. 2014. Night vision animal detection. Proceedings of the IEEE Intelligent Vehicles Symposium, pages 737-742. June 8-11, 2014, Dearborn, Michigan, USA.

Hecht, J. 2018. Lidar for self-driving cars. Optics and Photonics News, January 2018: 27-33.

Xique, I.J., W. Buller, Z.B. Fard, E.P. Dennis & B. Hart. 2018. Evaluating complementary strengths and weaknesses of ADAS sensors. Proceedings of the IEEE 88th Vehicular Technology Conference (VTC-Fall), 27-30 August 2018, Chicago, Illinois, USA. DOI 10.1109/VTCFall.2018.8690901

Increase Visibility: Roadway Lighting

Summary

Roadway lighting may reduce AVCs by 57-68%, but it is unclear if reductions in AVCs along lighted roadways are because of increased visibility of the animals to drivers or because animals avoid the roadway lighting. Highway lighting may increase the barrier effect of roads and traffic for light-repelled species and cause disorientation to migrating birds.

Detailed Information

Brief Descriptive Narrative

Roadway lighting is the installation of lights, typically on poles, along the road network to increase visibility to motorists. During the dark hours, the lights allow drivers to identify hazards at greater distance, giving them more time to avoid a crash. The amount of illumination provided by each lighting unit is a function of the strength of the bulb, the light reflector, and the height of the pole. The type of light source (e.g. LED lights vs high pressure sodium lights), the color (e.g. amber, white, green, or red), and the area that is lighted all influence visibility to drivers and have a wide variety of effects on different species groups.

Lighting can be considered in high-risk areas to reduce AVCs, but the lights may increase the barrier effect of the road and traffic for some species. In addition, other species may be attracted to the lights and experience higher risk of AVCs. In general, lights should not be installed at or near wildlife crossing structures (i.e. underpasses or overpasses) or in areas where wildlife connectivity is an objective. Lighting at-grade crossing opportunities at a gap in a wildlife fence can be considered, but such at-grade crossing opportunities do not reduce the barrier effect of roads and traffic to begin with; they are mostly an AVC reduction measure that still allows wildlife to cross at a select few locations where a gap in the fence is provided.

Collision Reduction/Direct Road Mortality Reduction

Roadway lighting may reduce AVCs by 57-68% (McDonald 1991, Riley & Marcoux 2006, Wanvik 2009), but it is unclear if reductions in AVCs along lighted roadways are because of increased visibility of the animals to drivers or because animals avoid the roadway lighting. In one study, vehicle speed did not change with lighting, but when deer decoys were present, drivers significantly decreased their speed (Reed & Woodard 1981).

Highway lighting increases a motorist's sight distance on the road and along the roadside, allowing them to better identify hazards. Limited forward vision and associated time to respond to animals on or near the road results in elevated risk of AVCs (Sullivan 2009). Many vehicle headlights do not allow drivers to see large mammals on the road in the dark early enough to be able to stop before hitting the animal when traveling at highway speeds (Mastro et al. 2010, Huijser et al. 2017). In addition to this, not all animals are on the roadway travel lanes, but they may be off the pavement in the right-of-way. Highway lighting increases the distance at which drivers are able to detect hazards on or near the roadway. This can also help reduce AVCs. To avoid collisions with animals and allow for the safe passage of both motorists and animals, lighting should be placed appropriately along highways (AASHTO 2018, Fors & Carlson 2015).

Barrier Effect Reduction

One experimental study found that the installation of highway lighting did not change the locations where deer cross the road (Reed & Woodard 1981), but it is unclear if reductions in AVCs along lighted roadways are related to increased visibility of the animals to drivers or to animals avoiding the roadway lighting (McDonald 1991, Riley and Marcoux 2006). Highway lighting may increase the barrier effect of roads and traffic for light-repelled species (Gaston et al. 2014, Langen et al. 2015, Spoelstra et al. 2015). The

placement of lighting can be considered at at-grade crossings (e.g. gaps in a wildlife fence) and does not reduce the barrier effect of the road and traffic. The purpose of roadway lighting is to reduce collisions, not to increase habitat connectivity. Only lighting the highway or an at-grade crossing opportunity when vehicles approach can reduce the negative impacts of lights on wildlife, especially when traffic volume is low. Restricting the lighted areas to those that need to be lighted for the drivers also reduces the impact of lighting on wildlife. For example, only the road and the area immediately adjacent to the pavement may need to be lit; the lights can be directed to not light the areas further away from the road or the sky.

Potential Undesirable Side Effects

The physical effects of lighting are spill light, sky glow, and glare, and can impact the natural environment and motorists both on and off the roadway (Lutkevich et al. 2012). Artificial lighting can have a variety of effects on invertebrates, amphibians, birds, small terrestrial mammals, and bats, but the effect can depend on the light color (Rotics et al. 2011, Berthinussen & Altringham 2012, Langen et al. 2015, Spoelstra et al. 2015, 2017, van Grunsven et al. 2017, van Langevelde et al. 2017). In addition, some species may be attracted to the lights and experience higher risk of AVCs. Highway lighting can attract insects which can cause direct mortality. Alive and dead insects along the roadway can attract other scavengers which also may die from getting hit by vehicles (Langen et al. 2015, Muñoz et al. 2015). Streetlights have recently been shown to change the community composition of ground-dwelling invertebrates such as ants and beetles, which can in turn influence food web dynamics (Davies et al. 2012). These adverse effects can create hazardous conditions. Light-distracted species may suffer mortality due to distractions from normal behavior such as feeding or foraging (Gaston & Bennie, 2014). Since artificial lighting of roadways can negatively affect animal physiology, behavior and predation rates, the use of artificial lighting to reduce AVCs may require its own set of mitigation measures to reduce its negative effects on wildlife (Blackwell et al. 2015).

Costs of the Measure

The cost of highway lighting is not only a function of pole size, reflectors and bulbs, but also influenced by the location and the proximity of the electric grid. Rural roads may have poor access to utilities which increases the cost of construction. The average cost of a streetlight pole is generally around \$4,000 per light. The price increases rapidly when the length of the road being lit increases and with the need for associated utility, installation and maintenance costs.

References

AASHTO. 2018. Roadway Lighting Design Guide. 7TH edition. American Association of State Highway and Transportation Officials, United States.

Berthinussen A & J. Altringham. 2012. The effect of a major road on bat activity and diversity. Journal of Applied Ecology 49: 82-89.

Blackwell, B.F., T.L. DeVault & T.W. Seamans. 2015. Understanding and mitigating the negative effects of road lighting on ecosystems. Chapter 18 in: Handbook of Road Ecology, van der Ree, R., D.J. Smith & C. Grilo (eds.). Wiley Blackwell, New York, USA.

Davies, T.W., J. Bennie & K.J. Gaston. 2012. Street lighting changes the composition of invertebrate communities. Biology Letters 8(5): 764-767.

Fors, C. & A. Carlson. 2015. Revision of criteria for selection of road lighting class: a pre study. VTI rapport 882A. Swedish National Road and Transport Research Institute, Sweden.

Gaston, K.J. & J. Bennie. 2014. Demographic effects of artificial nighttime lighting on animal populations. Environmental Review 22: 323-330.

Gaston, K.J., S. Gaston, J. Bennie & J. Hopkins. 2015. Benefits and costs of artificial nighttime lighting of the environment. Environmental Review 23(1): 14-23. dx.doi.org/10.1139/er-2014-0041.

Grunsven, R.H.A. van, R. Creemers, K. Joosten, M. Donners & E.M. Veenendaal. 2017. Behaviour of migrating toads under artificial lights differs from other phases of their life cycle. Amphibia-Reptilia 38(1): 49-55. doi:10.1163/15685381-00003081

Huijser M.P., E.R. Fairbank & F.D. Abra. 2017. The reliability and effectiveness of a radar-based animal detection system. Report FHWA-ID-17-247. Idaho Department of Transportation (ITD), Boise, Idaho, USA.

Langen, T.A., K.M. Andrews, S.P. Brady, N.E. Karraker & D.J. Smith. 2015. Road effects on habitat quality for small animals. Chapter 4 in: Roads and Ecological Infrastructure: Concepts and Applications for Small Mammals, Edition 1. John Hopkins University Press.

Langevelde, F. van, R.H.A. van Grunsven, E.M. Veenendaal & T.P.M. Fijen. 2017. Artificial night lighting inhibits feeding in moths. Biology Letters 13(3): 20160874.

Lutkevich, P., D. McLean & J. Cheung. 2012. Federal Highway Administration lighting handbook. U.S. Department of Transportation, Federal Highway Administration, Washington, D.C., USA.

Mastro, L.L., M.R. Conover & S.N. Frey. 2010. Factors influencing a motorist's ability to detect deer at night. Landscape and Urban Planning 94: 250-254.

McDonald, M. G. 1991. Moose movement and mortality associated with the Glenn Highway expansion, Anchorage, Alaska. Alces 27(1): 208-219.

Muñoz, P.T., F.P. Torres & A.G. Megías. 2015. Effects of roads on insects: a review. Biodiversity Conservation 24(3): 659-682.

Reed, D.F. & T.N. Woodard. 1981. Effectiveness of highway lighting in reducing deer-vehicle accidents. The Journal of Wildlife Management 45(3): 721-726.

Riley, S.J. & A. Marcoux. 2006. Deer-vehicle collisions: an understanding of accident characteristics and drivers' attitudes, awareness, and involvement. Research Report RC-1475. Michigan Department of Transportation, Department of Fisheries and Wildlife, Michigan State University, Lansing, Michigan, USA.

Rotics, S., T. Dayan & N. Kronfeld-Schor. 2011. Effect of artificial night lighting on temporally partitioned spiny mice. Journal of Mammalogy 92(1): 159-168.

Spoelstra, K., R.H.A. van Grunsven, M. Donners, P. Gienapp, M.E. Huigens, R. Slaterus, F. Berendse, M.E. Visser & E. Veenendaal. 2015. Experimental illumination of natural habitat - an experimental set-up to assess the direct and indirect ecological consequences of artificial light of different spectral composition. Philosophical Transactions: Biological Sciences 370(1667): 1-8.

Spoelstra K, R.H.A. van Grunsven, J.J.C. Ramakers, K.B. Ferguson, T. Raap, M. Donners M, E.M. Veenendaal & M.E. Visser. 2017. Response of bats to light with different spectra: light-shy and agile bat

presence is affected by white and green, but not red light. Proceedings Biological Sciences 284(1855): 20170075. http://dx.doi.org/10.1098/rspb.2017.0075

Sullivan, J.M. 2009. Relationships between lighting and animal-vehicle collisions. Report No. UMTRI-2009-35. The University of Michigan Transportation Research Institute, Ann Arbor, Michigan, USA.

Wanvik, P.O. 2009. Effects of road lighting: An analysis based on Dutch accident statistics 1987-2006. Accident Analysis and Prevention 41: 123-128.

Increase Visibility: Vegetation Management

Summary

Shrubs, trees, and unmown grasses and herbs along highways may be associated with higher numbers of AVCs as the animals are less visible to drivers. Clearing brush and other vegetation may reduce AVCs up to 50 percent, but it may also not be effective at all, and can even attract ungulates to the right-of-way vegetation because of regrowth. Vegetation mowing and clearing can both positively and negatively affect the habitat for various species in the right-of-way. It can also increase the barrier effect of roads and traffic, especially for species that depend on cover.

Detailed Information

Brief Descriptive Narrative

Management of roadside vegetation by clearing brush and mowing grasses and forbs can increase the visibility of animals along the highway allowing drivers more time to react to their presence. Shrubs, trees, and unmown grasses along highways can result in more AVCs as the animals are less visible to drivers. Clearing brush and other vegetation may reduce AVCs up to 50 percent (Hegland & Hamre 2018), but it may also not be effective at all (Lindstrøm 2016). The area immediately adjacent to the pavement, the "clear zone", must remain clear of obstacles including trees and shrubs. This allows drivers that have run off the pavement with their vehicle to regain control before hitting a large object. However, much of the vegetation beyond the clear zone to the edge of the right-of-way, is not cut or mown on a regular basis. This area can be the focus of active vegetation management with the aim of improving visibility of large mammals and reducing AVCs. However, there are mixed data on the effectiveness of this measure in reducing AVCs, and whether it increases the barrier effect of the road and traffic to wildlife.

Research on the effectiveness of vegetation clearing has shown varying results. In one study in Norway, roadside vegetation reduction had no effect on moose or roe deer collisions (Lindstrøm 2016). Other studies found that roadside vegetation clearance decreased AVCs. Collisions with red deer (Cervus elaphus, closely related to elk), were reduced by 53% (Meisingset et al. 2014), but only in winter. Roadside clearing reduced collisions with deer (Seiler 2005) and moose (Lavsund & Sandegren 1991). When open land on road verges increased from 60 percent to 100 percent, collisions with red deer were 50% lower in Norway (Hegland & Hamre 2018). Decreasing the mowing rates or vegetation clearing in Maryland and New York highway rights-of-way did not result in a detectable increase in collisions with deer (Barnum & Alt 2013). Similarly, there was no increase in collisions with wildlife after planting 950,000 wildlife friendly shrubs and trees along 4-lane highways in Indiana (Roach & Kilpatrick 1985). In addition, cover or vegetation clearing adjacent to the road did not affect the probability of collisions with moose (Rea et al. 2018). It appears changes in the landscape beyond the right-of-way, and the timing and frequency of mowing or cutting and potential regrowth contribute to varying effectiveness in collision reduction (Guyton et al. 2014, Rea et al. 2010, Rea et al. 2014, Canal et al. 2019). In addition, increasing grass-herb vegetation in a forested environment could also attract large herbivores to the right-of-way rather than reduce their numbers and presence along the transportation corridor (review in Huijser & Clevenger 2006). The use of less palatable species (e.g. avoid clover) when seeding or planting in the right-of-way can also help reduce the attraction of the right-of-way vegetation to herbivores (Rea 2003, Guyton et al. 2014).

Collision Reduction/Direct Road Mortality Reduction

Vegetation clearing can result in about 50% reduction in WVCs, but it may also not be effective at all.

Barrier Effect Reduction

Vegetation mowing and clearing can both positively and negatively affect the habitat for various species in the right-of-way (Huijser & Clevenger 2006, Silva et al. 2019). It can also affect the barrier effect of roads and traffic for species that depend on cover (Huijser & Clevenger 2006, Lewis et al. 2011, Kite et al. 2016).

Potential Undesirable Side Effects

Cutting and mowing may increase the nutritional value of vegetation for foraging by ungulates. The regrowth and new sprouts of the vegetation after cutting can be an attractant to ungulates, although it depends on the timing of the cutting (Rea 2003, Guyton et al. 2014). However, in Newfoundland, vegetation cutting reduced the attractiveness of the vegetation to moose (Tanner and Leroux 2015).

Costs of the Measure

Mowing roadsides cost \$30 USD per acre for the Illinois Department of Transportation in 1997 (Caylor 1998), which based on the Consumer Price Index (online at: https://cpiinflationcalculator.com/) would be \$47.25/acre in 2019. It costs the Idaho Transportation Department \$204/acre to mow its roadsides or \$55.76 per person hour in 2018 (pers. comm., Cathy Ford, Roadside Program Administrator, Idaho Transportation Department). Roadside brush cutting cost the Idaho Transportation Department \$24.08/person hour in 2018 (pers. comm., Cathy Ford, Roadside Program Administrator, Idaho Transportation Department).

References

Barnum SA, Alt G. 2013. The effect of reduced roadside mowing on rate of deer-vehicle collisions. Transportation Research Board, Washington, DC.

Canal, D., C. Camacho, B. Martín, M. de Lucas & M. Ferrer. 2019. Fine-scale determinants of vertebrate roadkills across a biodiversity hotspot in Southern Spain Biodiversity and Conservation 28: 3239-3256. https://doi.org/10.1007/s10531-019-01817-5

Caylor P. 1998. Herbicides help Illinois DOT control roadside weeds. American City and County 113: 17-18.

Guyton, J., J. Jones & E. Entsminger. 2014. Alternative mowing regimes' influence on native plants and beer: SS228 Final Project Report. Report no. FHWA/MDOT-RD-14-228. Mississippi State University Departments of Wildlife Fisheries and Aquaculture and Department of Biochemistry, Molecular Biology, Entomology, and Plant Pathology, Starkville, Mississippi, USA.

Hegland, S.J. & L.N. Hamre 2018. Scale-dependent effects of landscape composition and configuration on deer vehicle collisions and their relevance to mitigation and planning options. Landscape and Urban Planning 169: 178-184.

Huijser, M.P. & A.P. Clevenger. 2006. Habitat and corridor function of rights-of-way. Pages 233-254 in: J. Davenport & J.L. Davenport (Eds.): The ecology of transportation: managing mobility for the environment. Series: Environmental Pollution, Vol. 10. Springer, The Netherlands.

Kite, R., T. Nelson, G. Stenhouse & C. Darimont. 2016. A movement-driven approach to quantifying grizzly bear (*Ursus arctos*) near-road movement patterns in west-central Alberta, Canada. Biological Conservation 195: 24-32.

Lavsund S & F. Sandegren. 1991. Moose vehicle relations in Sweden: a review. Alces 27: 118-126.

Lewis, J.S., J.L. Rachlow, J.S. Horne, E.O. Garton, W.L. Wakkinen, J. Hayden & P. Zager. 2011. Identifying habitat characteristics to predict highway crossing areas for black bears within a human-modified landscape. Landscape and Urban Planning 101: 99-107.

Lindstrøm, I.M., 2016. No mitigating effects of roadside vegetation clearing on ungulate-vehicle collisions in Nord-Trøndelag. MSc thesis, Norwegian University of Science and Technology, Trondheim, Norway.

Meisingset, E.L, L.E. Loe, O. Brekkum & A. Mysterud. 2014. Targeting mitigation efforts: The role of speed limit and road edge clearance for deer–vehicle collisions. Journal of Wildlife Management 78: 679-688. doi.org/10.1002/jwmg.712

Rea, R.V. 2003. Modifying roadside vegetation management practices to reduce vehicular collisions with moose *Alces alces*. Wildlife Biology 9(4): 81-89. DOI: 10.2981/wlb.2003.030

Rea, R.V., K.N. Child, D.P. Spata & D. MacDonald. 2010. Road and rail side vegetation management implications of habitat use by moose relative to brush cutting season. Environmental Management 46: 101-109. DOI 10.1007/s00267-010-9502-6

Rea, R.V., C.J. Johnson & S. Emmons. 2014. Characterizing moose–vehicle collision hotspots in northern British Columbia. Journal of Fish and Wildlife Management 5(1): 46-58. doi: 10.3996/062013-JFWM-042

Rea, R.V., C.J. Johnson, D.A. Aitken, K.N. Child & G. Hesse. 2018. Dash cam videos on YouTubeTM offer insights into factors related to moose-vehicle collisions. Accident Analysis and Prevention 118: 207-213.

Roach, G.L. & R.D. Kirkpatrick. 1985. Wildlife use of roadside woody plantings In Indiana. *Transportation Research Record*, 1016.

Seiler, A. 2005. Predicting locations of moose-vehicle collisions in Sweden. Journal of Applied Ecology 42: 371-382.

Silva, C., M.P. Simoes, A. Mira & S.M. Santos. 2019. Factors influencing predator roadkills: The availability of prey in road verges. Journal of Environmental Management 247: 644-650.

Tanner A.L. & S.J. Leroux. 2015. Effect of roadside vegetation cutting on moose browsing. PLoS ONE 10(8): e0133155. https://doi.org/10.1371/journal.pone.0133155

Increase Visibility: Widen Road Striping

Summary

Wider reflective highway striping may make an animal more visible to drivers, and narrower lanes, obtained through wider striping, could result in lower operating speed of a vehicle because the driver may perceive the design speed of a highway to be lower than it really is. However, the effect of wider striping and narrower lanes on potentially reducing AVCs is not known. Wider striping and narrower lanes does not reduce the barrier effect for wildlife.

Detailed Information

Brief Descriptive Narrative

If reflective highway striping is applied in wider lines, than an animal's presence on the road may be more noticeable; it's body would block part of the striping and the break in the reflective striping could alert the driver, even if the animal itself is difficult to see in the dark. If a driver detects the animal earlier, the driver may be able to avoid a crash. In addition, wider striping makes drivers perceive the road to be narrower than it really is. This may result in lower vehicle speeds (see other section in this report on traffic calming and reducing design speed).

Collision Reduction/Direct Road Mortality Reduction Unknown (Huijser et al. 2008).

Barrier Effect Reduction (=provision of safe crossing opportunities)

Does not reduce the barrier effect.

Potential Undesirable Side Effects
Potentially more slippery road surface, especially for motorcyclists.

Costs of the Measure Unknown

References

Huijser, M.P., P. McGowen, J. Fuller, A. Hardy, A. Kociolek, A.P. Clevenger, D. Smith & R. Ament. 2008. Wildlife-vehicle collision reduction study. Report to Congress. U.S. Department of Transportation, Federal Highway Administration, Washington D.C., USA.

Reduce Traffic Volume on Road Network

Summary

The effect of traffic volume on AVCs with large wild mammals is mixed. However, the occurrence of collisions is highest on low volume two lane roads. Wider roads (e.g. four lanes or wider) with higher traffic volume may be more of a barrier to animals, and therefore generally have fewer reported collisions. Therefore, the relationship between traffic volume and AVCs is not necessarily linear. While reducing traffic volume from an intermediate level to a lower level can reduce AVCs, reducing traffic volume from a high level to a lower level can increase rather than decrease AVCs.

Detailed Information

Brief Descriptive Narrative

Reducing traffic volume results in longer gaps between vehicles, allowing wildlife to more easily cross the road. However, the relationship between traffic volume and AVCs is not necessarily linear. While reducing traffic volume from an intermediate level to a lower level can reduce AVCs, reducing traffic volume from a high level to a lower level can increase rather than decrease AVCs.

Collision Reduction/Direct Road Mortality Reduction

In a literature review, 22 of 64 (34%) studies found that, for the range of traffic volume studied, increases in traffic volume were positively correlated with wildlife road mortality rates for all taxonomic groups (Bennett 2017) and for terrestrial mammals (Shilling et al. 2021). Other research suggests that the effects of traffic volume are variable, coincide with high ungulate activity around dusk and dawn, or are non-existent (Bissonette & Kassar 2008, Steiner et al. 2014). In some cases, reduced traffic volume can result in an increase in AVCs, presumably through increased wildlife presence on the road (Abraham & Mumma 2021). There is substantial evidence that the effects of traffic volume on AVCs are species specific (Ree et al. 2011, Jacobson et al. 2016). Each species has a different response to traffic volume and perceives threats at different levels. The type of response to traffic influences the likelihood of an animal being on the road to begin with and what it does when traffic approaches. While lowering traffic volume on an individual road can reduce AVCs, it is not good practice to build multiple low traffic volume roads rather than one high traffic volume road that is properly mitigated. A properly mitigated high volume road, e.g. equipped with wildlife fences and underpasses and overpasses, is better than several parallel low volume roads that result in more habitat loss and higher levels of habitat degradation and fragmentation (Rhodes et al. 2014).

Barrier Effect Reduction

As traffic volume increases, gaps between vehicles decrease, making it harder for animals to cross the road (e.g. Waller & Servheen 2005). This is in addition to the disturbance in a zone adjacent to the road that may keep animals from approaching the road to begin with (Bennett 2017). Examples of such disturbances include wildlife seeing the moving vehicles and experiencing the associated noise and light. Ungulates tend to avoid crossing roads during high traffic volume hours (Kušta et al. 2017, Wattles et al. 2018). This suggests that some species perceive roads as a more substantial barrier when the traffic volume is high (Huseby 2013), but some species may also experience the road as a barrier at low traffic volumes (Jacobson et al. 2016). For some species, the open unnatural substrate of a road itself may be a barrier, regardless of the traffic volume. Nonetheless, lowering traffic volume can reduce the overall barrier effect of a transportation corridor, at least for some species.

Potential Undesirable Side Effects

While reducing traffic volume from an intermediate level to a lower level can reduce AVCs, reducing traffic volume from a high level to a lower level can increase rather than decrease AVCs. Therefore, a planned reduction in traffic volume should be carefully assessed for each location. However, for nearly all roads, traffic volume will continue to increase over time. Even "old" road can experience higher use when a "new" road is built (Nowakowski et al., 2021). Thus, reducing traffic volume as a mitigation method is more likely used in the context of concentrating traffic on roads where collisions with wildlife are less of an issue.

Costs of the Measure

Changing traffic volumes can be achieved by closing roads, altering traffic routes, and other methods that restrict the number of vehicles on a road. However, if reducing traffic volume on one road means constructing or reconstructing other roads, this measure can be quite expensive. In addition, the problems may be moved to the other roads, unless these other roads have fewer issues with wildlife-vehicle collisions.

References

Abraham, J.O. & M.A. Mumma. 2021. Elevated wildlife-vehicle collision rates during the COVID-19 pandemic. Scientifc Reports 11:20391. https://doi.org/10.1038/s41598-021-99233-9

Bennett, V.J. 2017. Effects of road density and pattern on the conservation of species and biodiversity. Current Landscape Ecology Reports 2: 1-11.

Bissonette, J.A. & C.A. Kassar. 2008. Locations of deer-vehicle collisions are unrelated to traffic volume or posted speed limit. Human-Wildlife Conflicts 2(1): 122-130.

Huseby, O. 2013. Spatio-temporal variation in moose-vehicle collisions: the effect of varying traffic intensity and light conditions. Norwegian University of Science and Technology, Department of Biology. Norway.

Jacobson, S.L., L.L Bliss-Ketchum, C.E. de Rivera & W.P. Smith. 2016. A behavior-based framework for assessing barrier effects to wildlife from vehicle traffic volume. Ecosphere 7(4): e01345. 10.1002/ecs2.1345.

Kušta, T., Z. Keken, M. Ježek, M. Holá & P. Šmíd. 2017. The effect of traffic intensity and animal activity on probability of ungulate-vehicle collisions in the Czech Republic. Safety Science 91: 105-113.

Nowakowski, K., A. Ważna, P. Kurek, J. Cichocki, J. Bojarski & G. Gabryś. 2021. Long arm of motorway - The impact of enced Road on the Mortality of European Badgers

Rhodes, J.R., D. Lunney, J. Callaghan & C.A. McAlpine. 2014. A few large roads or many small ones? How to accommodate growth in vehicle numbers to minimize impacts on wildlife. PLoS ONE 9(3): e91093. doi:10.1371/journal.pone.0091093.

Shilling, F., T. Nguyen, M. Saleh, M.K. Kyaw, K. Tapia, G. Trujillo, M. Bejarano, D. Waetjen, J. Peterson, G. Kalisz, R. Sejour, S. Croston & E. Ham. 2021. A reprieve from US wildlife mortality on roads during the COVID-19 pandemic. Biological Conservation 256 (2021) 109013.

Steiner, W., F. Leisch & K. Hackländer. 2014. A review of the temporal pattern of deer-vehicle accidents: impacts of seasonal, diurnal and lunar effects in Cervids. Accidents Analysis and Prevention 66: 18-181.

van der Ree, R., J.A.G. Jaeger, E.A. van der Grift & A.P. Clevenger. 2011. Effects of roads and traffic on wildlife populations and landscape function: road ecology is moving toward larger scales. Ecology and Society 16(1): 48.

Waller, J.S. & C. Servheen. 2005. Effects of transportation infrastructure on grizzly bears in Northwestern Montana. The Journal of Wildlife Management 69(3): 985-1000.

Wattles, D.W., K.A. Zeller & S. Destefano. 2018. Response of moose to a high-density road network. The Journal of Wildlife Management 82(5): 929-939. DOI: 10.1002/jwmg.21459.

Reduce Posted Speed Limit

Summary

Speed management is often suggested as a strategy to reduce wildlife-vehicle collisions. However, speed management is complex, and not an effective strategy to reduce AVCs along through roads in rural areas. Furthermore, reducing vehicle speed does not necessarily reduce the barrier effect of the transportation corridor.

Detailed Information

Brief Descriptive Narrative

Speed management is often suggested as a strategy to reduce wildlife-vehicle collisions. However, speed management is complex, and it is important to distinguish between three types of "speed":

- The design speed of a highway. This is used by engineers who then design the associated road characteristics such as lane and shoulder width, curvature, access density, and sight distance. These characteristics physically allow drivers to drive a certain speed in a safe and responsible manner.
- The posted speed limit. This is the legal speed limit depicted on signs. This is typically a the 85th percentile of the vehicle speeds and should not exceed the design speed of a road.
- The operating speed of the vehicles. This is the speed that drivers drive their vehicles at.

Most collisions with large wild mammals happen between dusk and dawn when visibility is limited (Huijser et al. 2007). However, the design speed, posted speed limit and operating speed of major highways is typically too high and the head lights of vehicles do not shine far enough to detect large mammals early enough to allow drivers to stop their vehicle in time (Huijser et al. 2017). With median headlights (low beam) and a 1.5 second reaction time, drivers can, at a maximum, drive about 40 mi/h (64 km/h) and still avoid a collision (Huijser et al. 2017). Higher vehicle speeds do not allow most drivers with median headlights to avoid a collision with a large mammal on the highway, unless the animal moves out of the way, or unless the driver makes the vehicle depart its lane, which is typically not advisable. Since half the cars have headlights that have a shorter reach, an operating speed of 40 mi/h (64 km/h) would still not allow half the drivers to stop their vehicle in time. To allow (almost) all drivers to stop their vehicle in time, operating speed may need to be as low as 25-30 mi/h (Huijser et al. 2017). This is far lower than the design speed of most roads.

Most drivers drive a speed (operating speed) that is close to or higher than the design speed of a rural road (Fitzpatrick et al. 2003, Jiang et al. 2016, Donnell et al. 2018). If the posted speed limit is substantially reduced below the design speed for a rural road section through a sensitive area, and if the design speed remains the same for this road section, the following scenario is likely:

- Most drivers will ignore the lower posted speed limit and continue to drive a speed close to or higher than the design speed of the highway.
- Some drivers will adhere to the lowered posted speed limit.
- The mix of fast and slow-moving vehicles on a highway is referred to as "speed dispersion" and this is associated with more interaction between vehicles, dangerous driving behavior (e.g. irresponsible maneuvers to overtake slow vehicles) and an overall increase in crashes (Huang et al. 2013, Elvik 2014).

For these reasons alone, it is never a good idea to implement a posted speed limit that is substantially lower than the design speed of a highway. Transportation and law enforcement agencies typically respond to drivers who ignore the posted speed limit and who drive a speed that is close to the design speed of a

road by increasing enforcement of the lowered posted speed limit (e.g. through radar measurements of vehicle speed and fining the speeders). If the radar posts are at fixed locations, drivers who travel the road section regularly will quickly learn about the location of the radar posts and lower the speed of their vehicle only in the immediate vicinity of the radar posts. This leads to further speed variation and associated risks, additional use of fuel through braking and acceleration, and the road sections in between the radar posts do not actually have slower moving traffic. Finally, drivers that do get "caught" are likely to experience the situation as "unjust". One cannot reasonably be expected to drive "slow" on a highway that has "wide" lanes, "wide" shoulders, "gentle" curvature and "long" sight distances. This is likely to eventually result in pressure to make the posted speed limit more consistent with the design speed of the road.

Suggestions and considerations:

- It is not an effective or wise mitigation strategy to implement a posted speed limit that is substantially lower than the design speed of a highway.
- Only consider lowering the posted speed limit if the design speed is reduced accordingly. Depending
 on the purpose of a highway, lowering the design speed and lowering the posted speed limit may be
 in direct conflict with the need for "efficient" transportation and this may therefore not be a viable
 strategy for most highways.
- For speed management to be substantially effective as a measure to reduce collisions with large mammals for more than half the drivers, the design speed, mandatory speed limit, and actual operating speed of the vehicles at night may need to be 35-40 miles per hour (56-64 km/h) at a maximum (Huijser et al. 2015, Huijser et al. 2017).

Collision Reduction/Direct Road Mortality Reduction

With median headlights (low beam) and a 1.5 second reaction time, about half the drivers can, at a maximum, drive 40 mi/h (64 km/h) and still avoid a collision with a large mammal (moose size) (Huijser et al. 2017). This is not a feasible mitigation measures for through roads that are also meant to provide efficient transportation (i.e. short travel times). However, reducing the posted speed limit on one road can also be used to encourage drivers to use other roads that are safer and better equipped to deal with high traffic volume, high vehicle speed, and that may have robust mitigation measures in place to reduce collisions with large mammals. In addition, reducing the posted speed limit or having a very low posted speed limit, can also be an option for "Park Roads" or other roads for which "efficient" transportation is not necessarily the most important purpose. For example, the main purpose of "Park Roads" is to allow for access to areas to experience the landscape and wildlife from the road, and to allow for access to trailheads and non-motorized forms of transportation. Two types of roads through Yellowstone National Park demonstrate this concept. "Park roads" (posted speed limit typically 45 mi/h (72 km/h)) had lower AVCs with large mammals than a road that is managed as a through-road rather than a park road (posted speed limit 55 mi/h (88 km/h)) (Gunther et al. 1998).

Barrier Effect Reduction (=provision of safe crossing opportunities)

Reducing vehicle speed does not necessarily reduce the barrier effect of the transportation corridor.

Potential Undesirable Side Effects

A posted speed limit that is substantially below the design speed of a highway results in speed dispersion; a mix of fast and slow-moving vehicles. This is associated with more interaction between vehicles, dangerous driving behavior (e.g. irresponsible maneuvers to overtake slow vehicles) and an overall increase in crashes (Huang et al. 2013, Elvik 2014).

Costs of the Measure Not evaluated

References

Donnell, E., K. Kersavage & L. Fontana Tierney. 2018. Self-enforcing roadways: A guidance report. Publication No. FHWA-HRT-17-098. Institute of Transportation Engineers, Washington, DC, USA.

Elvik, R. 2014. Speed and road safety - new models. TØI report: 1296/2014. Transportøkonomisk institutt, Oslo, Norway.

Fitzpatrick, K., P. Carlson, M.A. Brewer, M.D. Wooldridge & S.-P. Miaou. 2003. Design speed, operating speed, and posted speed practices. NCHRP Report 504. National Cooperative Highway Research Program, Transportation Research Board of the National Academies, Washington D.C., USA.

Gunther K., M. Biel & H. Robinson. 1998. Factors influencing the frequency of road killed wildlife in Yellowstone National Park. In: Evink, G.L., P. Garrett, D. Zeigler & J. Berry (eds.). Proceedings of the International Conference on Wildlife Ecology and Transportation: 32-42. Fort Myers, Florida, USA. FL-ER-69-98. Florida Department of Transportation, Tallahassee, Florida, USA.

Huang, B. Y. Zhang, J. Lu & L. Lu. 2013. A simulation study for minimizing operating speed variation of multilane highways by controlling access. Procedia - Social and Behavioral Sciences 96: 2767-2781.

Huijser, M.P., P. McGowen, J. Fuller, A. Hardy, A. Kociolek, A.P. Clevenger, D. Smith & R. Ament. 2008. Wildlife-vehicle collision reduction study. Report to Congress. U.S. Department of Transportation, Federal Highway Administration, Washington D.C., USA.

Huijser, M.P., C. Mosler-Berger, M. Olsson & M. Strein. 2015. Wildlife warning signs and animal detection systems aimed at reducing wildlife-vehicle collisions. pp. 198-212. In: R. Van der Ree, C. Grilo & D. Smith (eds.). Ecology of roads: A practitioner's guide to impacts and mitigation. John Wiley & Sons Ltd. Chichester, United Kingdom.

Huijser, M.P., E.R. Fairbank & F.D. Abra. 2017. The reliability and effectiveness of a radar-based animal detection system. Report FHWA-ID-17-247. Idaho Department of Transportation (ITD), Boise, Idaho, USA.

Jiang, Z. K. Jadaan & Y. Ouyang. 2016. Speed harmonization—Design speed vs. operating speed. FHWA-ICT-16-019. Illinois Center for Transportation, Department of Civil and Environmental Engineering, University of Illinois at Urbana-Champaign, 205 North Mathews Avenue, MC-250, Urbana, Illinois, USA.

Reduce Vehicle Speed: Posting Lower Speed Limits at Night

Summary

There is no consistent reduction in AVCs with reduced night-time speed limits on rural highways. In addition, reducing vehicle speed does not necessarily reduce the barrier effect of the transportation corridor.

Detailed Information

Brief Descriptive Narrative

While several studies have found that higher speed limits increase the risk of AVCs, few studies have documented changes in AVCs when reduced speed limits are implemented (Bissonette & Kassar 2008). This may be because the reduction in posted speed limit is often insufficient, and because substantial reductions in posted speed limit that are well below the design speed of a road are unlikely to be observed (see previous section on reduced posted speed limit). Studies on moose from Maine in the USA and from Sweden report that the probability of hitting a moose increases with increased speed (Danks & Porter 2010, Neumann et al. 2012). Danks and Porter (2010) found that the odds of hitting a moose increased by 35% with each 8 km/h (5 mi/h) increase in speed limit, with the highest odds of hitting a moose occurred when speed limits were >72 km/h (45 mi/h) (Danks & Porter 2010). Meisingset et al. (2014) modeled deer-vehicle collision risk as a function of speed limit, season, road characteristics, and habitat features, and found that the relative risk for collisions with deer increased with higher speed limits. A change in speed limit from 50 km/h (31 mi/h) to 60–70 km/hr (37-44 mi/h) and from 50 (31 mi/h) to 80 km/h (50 mi/h), increased relative risk by a factor 3.9 and 8.6, respectively, and the increase in relative risk from 50 (31 mi/h) to 80 km/h (50 mi/h) was lower for secondary roads compared to major roads (Meisingset et al. 2014).

Despite the fact that higher posted speed limits are known to increase risk of AVCs, and that reducing posted speed limits appears an attractive mitigation measure for reducing AVCs due to its easy implementation over long distances at relatively low-cost, very little research exists to date on the impacts of reducing posted speed limits on AVCs. A study in Jasper National Park, Canada compared bighorn sheep crash rates for eight years before and eight years after reducing the posted speed limit (Bertwistle 1999). Bertwistle (1999) found a slight increase in the number of crashes, but this was potentially associated with substantial increases in traffic volume and bighorn sheep habituating to vehicles and not leaving the road when vehicles approached (Bertwistle 1999).

The Colorado Department of Transportation conducted a study resulting from the passing of a "wildlife crossing zones" bill, which included provisions to implement and enforce reduced night-time speed limits at over 100 miles of marked wildlife crossing zones throughout the state (CDOT 2014). Posted speed limits were reduced to 55 mi/h (88 km/h) from dusk to dawn, a 10-15 mi/h (16-24 km/h) decrease. Collisions with large wild animals were compared for two years before and two years after posted speed limit reductions in 14 areas (CDOT 2014). The study found that the reduced posted night-time speed limits were ineffective in providing the desired reduction in operating speed, with drivers exceeding the night-time posted speed limit by an average of 7 mi/h (11 km/h), even with a 43% increase in the number of law enforcement citations distributed during the study period (CDOT 2014). In 8 of the 14 study areas collisions with wildlife decreased during the study, while in the other 6 of the 14 study areas these collisions increased (CDOT 2014). Overall, the DOT concluded that the night-time posted speed limit reductions were ineffective due to poor driver compliance and variable effectiveness in collision reduction.

Both of the studies described above suffered from a study design problem: comparing collision rates before and after the reduction in speed limit without controls where the posted speed limit remained the same. Not having controls means that the assumption is that all other factors, other than the reduction in the posted speed limit, remain the same before and after implementation of the measure. However, in reality,

wildlife population size, traffic volume, and other factors can change over time (Riginos et al. 2019). In pursuit of more conclusive knowledge on the effectiveness of reducing night-time speed limits on lowering rates of AVCs, Riginos et al. (2019) conducted a study with both spatial and temporal controls in Wyoming. In this study, posted speed limits were reduced from 70 mi/h (113 km/h) to 55mi/h (88 km/h) seasonally at 6 road sections (during seasonal migration, and during winter in winter habitat of mule deer). The seasonal nature of the posted speed limit reduction targeted the times of year with the highest risk for collisions with mule deer, and this also made it less likely that drivers would habituate to the signs and ignore the reduced posted speed limit (see Huijser et al. 2015, Sullivan et al. 2004). Overall, the results showed that, on average, drivers did respond to the reduced posted speed limits, but the speed reduction was only 3-5 mi/h (5-8 km/h). This is substantially less than the 15 mi/h (24 km/h) reduction that was required based on the signs (Riginos et al. 2019). At the 3 road sections through mule deer winter habitat, there was no evidence of an effect of reduced night-time speed limits on either crashes or carcass counts (Riginos et al. 2019). Crash rates were 20-70% higher under reduced speed limits, while carcass rates remained almost identical (Riginos et al. 2019). At road sections through migration corridors for mule deer, there was some indication that the reduced night-time speed limits resulted in reduced numbers of crashes and carcasses. The average number of crashes per mile was 31% lower in reduced night-time speed limit road sections compared to the controls. However, this was not statistically significant (Riginos et al. 2019). The average number of carcasses per mile was 19% lower in road sections with reduced night-time speed limit than in the controls, and this result was statistically significant (Riginos et al. 2019). Overall, driver compliance with the reduced night-time speed limit was low, even with law enforcement presence, and there was no consistent reduction in AVCs across the study sites.

Collision Reduction/Direct Road Mortality Reduction No consistent reduction in AVCs was found.

Barrier Effect Reduction (=provision of safe crossing opportunities)
Reducing vehicle speed does not necessarily reduce the barrier effect of the transportation corridor.

Potential Undesirable Side Effects

Reducing the posted speed limit far below the design speed of a road can lead to speed dispersion; a mixture of fast- and slow-moving vehicles on the same road (speed dispersion). This is associated with an overall increase in crashes (see section on reducing the posted speed limit and Huijser et al. 2007). It is considered good practice for the posted speed limit to be very similar to the design speed of a highway.

Costs of the Measure

In the most recent case study in Wyoming, there were 3 types of signs installed: the 70 mi/h (113 km/h) day / 55 mi/h (88 km/h) night signs with solar flashing beacons, "Caution watch for wildlife on road next 5 miles" signs, and "end night speed limit" signs. A total of 57 signs were deployed across the 66 road miles studied. A total of 26 signs with solar flashing beacons were purchased at a total price of US \$70,200.

References

Bissonette, J.A. & C.A. Kassar. 2008. Locations of deer-vehicle collisions are unrelated to traffic volume or posted speed limit. Human-Wildlife Conflicts 2: 122-130.

Bertwistle, J. 1999. The effects of reduced speed zones on reducing bighorn sheep and elk collisions with vehicles on the Yellowhead Highway in Jasper National Park. In the Proceedings of the International Conference on Wildlife Ecology and Transportation. Held in Missoula, Montana, USA, September 13 to 16 1999, pp. 727-735.

CDOT. 2014. Colorado Department of Transportation Final Report – HB 1238 Wildlife Crossing Zones. 2014. Denver, Colorado, USA.

Danks, Z.D., & W.F. Porter. 2010. Temporal, spatial, and landscape habitat characteristics of moose-vehicle collisions in Western Maine. The Journal of Wildlife Management 74(6): 1229-1241.

<u>Huijser, M.P.</u>, P. McGowen, J. Fuller, A. Hardy, A. Kociolek, A.P. Clevenger, D. Smith & R. Ament. 2008. Wildlife-vehicle collision reduction study. Report to Congress. U.S. Department of Transportation, Federal Highway Administration, Washington D.C., USA.

Huijser, M.P., C. Mosler-Berger, M. Olsson & M. Strein. 2015. Wildlife warning signs and animal detection systems aimed at reducing wildlife-vehicle collisions. In Handbook of Road Ecology. van der Ree, R., D.J. Smith, and C. Grilo, eds. Wiley Blackwell: Chichester, United Kingdom.

Meisingset, E.L., L.E. Loe, Ø. Brekkum & A. Mysterud. 2014. Targeting mitigation efforts: The role of speed limit and road edge clearance for deer-vehicle collisions. The Journal of Wildlife Management 78(4): 679-688.

Neumann, W., G. Ericsson, H. Dettki, N. Bunnefeld, N.S. Keuler, D.P. Helmers & V.C. Radeloff. 2012. Difference in spatiotemporal patterns of wildlife road-crossings and wildlife-vehicle collisions. Biological Conservation 145(1): 70-78.

<u>Riginos, C.</u>, E. Fairbank, E. Hansen, J. Kolek & M. Huijser. 2019. Effectiveness of night-time speed limit reduction in reducing wildlife-vehicle collisions. Report No. FHWA-WY-1904F. Northern Rockies Conservation Cooperative, Jackson / The Nature Conservancy, Lander, Wyoming, USA. https://rosap.ntl.bts.gov/view/dot/42488

Sullivan, T.L., A.F. Williams, T.A. Messmer & L.A. Hellinga. 2004. Effectiveness of temporary warning signs in reducing deer-vehicle collisions during mule deer migrations. Wildlife Society Bulletin 32: 907-915.

Reduce Vehicle Speed and Traffic Volume: Traffic Calming Measures

Summary

Though little information is available, speed bumps have been reported to decrease mammal mortality by 59 percent. Reduced traffic volume also improves permeability of a road to animals.

Detailed Information

Brief Descriptive Narrative

Traffic calming relies on physical changes to the roadway such as speed bumps, rumble strips, bulbouts, wider striping, narrower lanes, or adding curves to the road. The aim is to reduce vehicle speed and to reduce traffic volume through discouraging people from using the route and encourage them to choose another route instead. Adding traffic calming features also takes greater attention from drivers, potentially making them more alert to their surroundings, including the potential presence of large animals. Reduced vehicle speed, more alert drivers, and fewer vehicles can be directed at reducing AVCs, but it is most often used in residential areas and in areas with non-motorized road users (e.g. bicyclists, pedestrians). Recent developments include using hedgerows, plantings or railings on bridges to decrease traffic speed (e.g. Jaarsma et al. 2013).

Van Langevelde et al. (2008) make the case for traffic calming in rural areas through a combination of narrower pavement width and lower vehicle speeds on minor roads in the Netherlands and elsewhere, which would allow for safer native mammal movement. Theoretical modeling showed that traffic calming on minor roads at a regional scale could improve the population persistence of roe deer (Van Langevelde & Jaarsma 2009). In Spain, traffic calming was found to protect one species of amphibian, a toad, *Lissotriton helveticus*, but not a newt, *Alytes obstetricans* (Garcia-Gonzalez et al. 2012).

Collision Reduction/Direct Road Mortality Reduction

The use of a series of rumble strips and associated mitigation measures deployed as a trial at 3 roadkill hot spots on a road in Tasmania, Australia, decreased mammalian roadkill by 59 percent (Lester 2015).

Barrier Effect Reduction

Lower traffic speed and traffic volume can increase successful wildlife crossings of low volume roads, from small to large animal species (e.g. Gagnon et al. 2007). It is uncertain if traffic calming on high volume roads increases permeability. However, traffic calming on high volume roads is typically not realistic to begin with.

Potential Undesirable Side Effects

If rumble strips are selected as the traffic calming measure, they create noise when vehicles pass over them and it is louder the faster the traffic is moving over the strips. Such noise could adversely affect the movement of wildlife near the road. Other measures, e.g. speed bumps, can result in lower vehicle speed on the spots the speed bumps or bulb-outs have been installed, but not necessarily in the road sections between the speed bumps or bulb-outs. However, braking before an obstacle, and subsequent acceleration after passing an obstacle can result in higher fuel consumption, increased pollution, higher noise levels and unsafe driving to make up for lost time. Physical obstacles may result in maintenance challenges where snow needs to be removed from the roadway.

Costs of the Measure

According to the FHWA, the cost of installing a rumble strip is about \$2.84 per linear yard (\$5,000/mile). Milling rumble strips varies depending on whether the substrate is asphalt or concrete and for other reasons (FHWA 2015). In Montana, center line rumble strips vary in width between 6-8 inches (15-20 cm) (MDT 2019). For wildlife crossings, a milled rumble strip would normally traverse the entire lane, perpendicular to the direction of traffic. This results in higher costs than for the normal application of rumble strips, but the perpendicular application is at select spots only and not continuous. Rubber rumble strips come in different lengths (i.e., 6, 8 or 10 ft (1.8, 2.4 or 3.0 m) long) Thus, they vary in cost between US \$78-\$105 for each one. Those that are made of recycled rubber cost substantially more. Some may come with yellow safety striping. Depending on the site and speed, the number of rubber strips to be installed will vary. Treating two lanes of highway with a series of five strips at one location could cost around US \$1,000 plus the installation fees.

Speed bumps are much larger than the rumble strips and are 2.5 to 4 inches (6-10 cm) high at the center. They usually are 10 ft (3 m) long and costs vary, but average US \$2,500 for each bump (Bushnell et al. 2013)

References

Bushell M.A., B.W. Poole, C.V. Zegeer & D.A. Rodriguez. 2013. Costs for pedestrian and bicyclist infrastructure improvements: A resource for researchers, engineers, planners and the general public. Highway Safety Research Center, University of North Carolina, Chapel Hill, North Carolina, USA.

Gagnon, J.W., T.C. Theimer, N.L. Dodd, S. Boe & R.E. Schweinsburg. 2007. Traffic volume alters elk distribution and highway crossings in Arizona. The Journal of Wildlife Management 71(7): 2318-2323.

FHWA. 2015. Rumble strips and rumble stripes. US Department of Transportation. Federal Highway Administration, Washington D.C., USA.

https://safety.fhwa.dot.gov/roadway_dept/pavement/rumble_strips/faqs.cfm

Garcia-Gonzalez C., D. Campo, I.G. Pola & E. Garcia-Vazquez. 2012. Rural road networks as barriers to gene flow for amphibians: Species-dependent mitigation by traffic calming. Landscape and Urban Planning 104: 171-180. dx.doi.org/10.1016/j.landurbplan.2011.10.012

Jaarsma, C.F., F. van Langevelde & R. Beunen. 2013. Landscape ecology and rural roads: Traffic calming for improving both landscape and wildlife? Ekológia (Bratislava) 32: 352-360. doi:10.2478/eko-2013-0032

Lester, D. 2015. Effective wildlife roadkill mitigation. Journal of Traffic and Transportation Engineering 3: 42-51. doi: 10.17265/2328-2142/2015.01.005

MDT. 2019. Rumble strips - saving lives. Montana Department of Transportation, Helena, Montana, USA. https://www.mdt.mt.gov/visionzero/rumblestrips/

van Langevelde F., C. van Dooremalen & C.F. Jaarsma. 2008. Traffic mortality and the role of minor roads. Journal of Environmental Management 90: 660-667.

van Langevelde, F., & C.F. Jaarsma. 2009. Modeling the effect of traffic calming on local animal population persistence. Ecology and Society 14(2): 39. [online] URL: http://www.ecologyandsociety.org/vol14/iss2/art39/

Mitigation Measures Aimed at Influencing Animal Behavior or Population Size

Visual or Audio Signals Along Roadside

Summary

Wildlife reflectors and audio signals do not change the behavior of large animals along roads and are, in general, not associated with a reduction in collisions with large wild mammals. Visual and audio signals do not reduce the barrier effect of roads and traffic. Rather, if they are effective to begin with, they would increase the barrier effect of the transportation corridor.

Detailed Information

Brief Descriptive Narrative

Visual and audio signals are sometimes placed in the right-of-way with the goal of reducing AVCs. Visual signals are typically reflectors that reflect the light from the headlights of approaching vehicles onto the road and into the adjacent right-of-way. Audio signals may be activated by the headlight of the approaching vehicles. As a result of these visual or audio stimuli, large ungulates are hypothesized to display behavior that would reduce the probability of a collision. They can become more alert and aware of the approaching vehicle or they may move away from the road surface and adjacent right-of-way.

In recent years several extensive reviews of wildlife warning reflector studies have been conducted (Benten et al. 2018a, Brieger et al. 2016, D'Angelo & van der Ree 2015), with the most recent (Benten et al. 2018a) finding and reviewing 76 publications evaluating the effectiveness of reflectors between 1964 and 2017. Warning reflectors have been produced since the 1960's and come in a variety of brands and colors (white, red, amber, blue, green (Benten et al. 2018a)). While some studies have documented decreased AVCs after reflectors were installed, these were primarily studies which employ only a beforeafter approach, and thus lacked a control to imply causation. In addition, most of these studies were short (<12 months) and had test sites shorter than 5 km (3 mi) in length (Benten et al. 2018a). Most studies have either been inconclusive or show no effect of the reflectors in reducing collisions with large wild mammals, and some studies have even shown an increase in AVCs after installation rather than a decrease (D'Angelo & van der Ree 2015, Benten et al. 2018a, Brieger at al. 2016). Reflectors are aimed at eliciting a behavioral response from animals in the immediate vicinity of a moving vehicle, such as a directional flight away from the moving vehicle, or increased vigilance (stop and observe) (D'Angelo & van der Ree 2015). However, in a behavioral study, reflectors did not result in less dangerous deer behavior. Rather, reflectors were associated with more dangerous deer behavior (D'Angelo et al. 2006). In addition, a study by Ujvári et al. (1998) showed that deer habituated quickly to reflectors, with deer fleeing from a reflector placed at a bait site 99% of the time the first night of the study, but showing increasing indifference to the stimuli over the course of the 16-day study (Ujvari et al. 1998). Interestingly, another study found that covering the reflectors with white canvas bags resulted in decreased carcass rates and decreased accident-causing deer behavior over the course of the treatment (Riginos et al. 2018). However, the white canvas bags were alternated in short bursts which may have remained a novel stimulus over the course of observation (Riginos et al. 2018). Overall, the literature on this topic suggests that wildlife warning reflectors are not an effective strategy to mitigate wildlife-vehicle collisions (Benten et al. 2018a, 2018b, Brieger et al. 2016, 2017, D'Angelo & van der Ree 2015).

Auditory deterrents have been used to warn animals of approaching trains (Babinska-Werka et al. 2015, Backs et al. 2017). In a test of a train-triggered wildlife warning system in Poland, animals reacted to trains

earlier and were more likely to leave the track when a precisely timed acoustic warning (mimicking multiple animal distress calls) was provided (Babinska-Werka et al. 2015). They noted that for wildlife to learn to associate the noise with danger, the warning system must function properly and only signal when a train is imminently approaching so that the noise is always associated with the danger or fear of the train. False positives (i.e. if the system is producing noise when no train is approaching) could cause animals to habituate to the noise and no longer associate it with danger. Backs et al. (2017) studied a simple and lowcost method to warn wildlife of an approaching train and found it to be successful in identifying approaching trains and signaling at the desired temporal precision, but they did not measure wildlife responses to the system (Backs et al. 2017). While this may be an effective method to reduce train collisions with wildlife, the situation for roads is more complex. First, the volume of trains is generally much lower than road traffic volume, so these systems would be activated much more frequently along roads than on railroads. On many roads, the auditory signal may be activated for a much larger portion of each day. For the train studies, the signals were activated for ≥20 seconds before the train arrived, which, if that was the case for each passing car on a busy road could mean that the signal would be active for a large portion of the day. This could cause animals that are frequently in the vicinity of the road to become habituated to the signal and to no longer associate it with an impending threat. Alternatively, the near continuous noise of the warning signal could increase the barrier effect of a road and further deteriorate the habitat quality in a zone adjacent to the road. Regardless, testing audio warning signals along a road did not change in long-term behavioral effects of deer (Ujvári et al. 2004). Overall, audio signals in the right-of-way have not been studied for their effectiveness in reducing collisions with large animals along roads, and there are a number of complexities that make their application on roads much less feasible and likely much less likely to be effective than along railroads.

Collision Reduction/Direct Road Mortality Reduction

Reflectors: While the reports on effectiveness in reducing collisions with large wild mammals varies greatly (0-97% reduction in collisions (Riginos et al. 2018)), all of the major reviews conducted on this topic conclude that reflectors are, in general, not effective in reducing collisions with large mammals, at least not on the long term.

Auditory signals in the right-of-way: No effectiveness data were available for roads.

Barrier Effect Reduction

None. Should these measures work as intended though, the barrier effect of the road corridor would increase.

Potential Undesirable Side Effects

Reflectors: An increase in animal-vehicle collisions is possible because deer displayed more dangerous behavior with some reflector colors (D'Angelo et al. 2006).

Auditory signals: Continuous activation along busy roads would likely increase the barrier effect and would also reduce the habitat quality in a zone adjacent to the road.

Costs of the Measure

The typical cost for one mile (1.6 km) of reflectors ranges from US \$3,400–\$4,000, depending upon quantities purchased. Most reflectors average 12.5 years of service thus costing \$272 to \$320 per mile per year. The total cost of installation with reflectors, posts, equipment, and labor is \$10,000–\$15,000 per mile. Thereafter, only maintenance expenses are required. Based on several states' maintenance records, the cost per mile per year to maintain the reflectors is \$500 (Streiter-lite 2019). The following passage is from the Montana Department of Transportation Research Program report on maintaining reflector systems: "In general, the maintenance of the reflector system is time consuming and challenging. Summertime they are difficult to run mowers around because of the spacing and have required some hand mowing between them

to address visibility issues. Wintertime is a concern since the system tends to be damaged or misaligned by accidents and plows and reflectors get covered with snow and debris" (MDT 2016).

References

Babińska-Werka, J., D. Krauze-Gryz, M. Wasilewski & K. Jasińska. 2015. Effectiveness of an acoustic wildlife warning device using natural calls to reduce the risk of train collisions with animals. Transportation Research Part D: Transport and Environment 38: 6-14.

Backs, J.A.J., J.A. Nychka & C. Cassidy St. Clair. 2017. Warning systems triggered by trains could reduce collisions with wildlife. Ecological Engineering 106: 563-569.

Benten, A., P. Annighöfer & T. Vor. 2018a. Wildlife warning reflectors' potential to mitigate wildlifevehicle collisions—a review on the evaluation methods. Frontiers in Ecology and Evolution 6: 37.

Benten, A., T. Hothorn, T. Vor & C. Ammer. 2018b. Wildlife warning reflectors do not mitigate wildlifevehicle collisions on roads. Accident Analysis & Prevention 120: 64-73.

Brieger, F., R. Hagen, D. Vetter, C.F. Dormann & I. Storch. 2016. Effectiveness of light-reflecting devices: A systematic reanalysis of animal-vehicle collision data. Accident Analysis & Prevention 97: 242-260.

Brieger, F., R. Hagen, M. Kröschel, F. Hartig, I. Petersen, S. Ortmann & R. Suchant. 2017. Do roe deer react to wildlife warning reflectors? A test combining a controlled experiment with field observations. European journal of wildlife research 63(5): 72.

D'Angelo, G. & R. van der Ree. 2015. Use of reflectors and auditory deterrents to prevent wildlife-vehicle collisions. pp. 213-218. In: R. Van der Ree, C. Grilo & D. Smith. Ecology of roads: A practitioner's guide to impacts and mitigation. John Wiley & Sons Ltd. Chichester, United Kingdom.

D'Angelo, G.J., J.G. D'Angelo, G.R. Gallagher, D.A. Osborn, K.V. Miller & R.J. Warren. 2006. Evaluation of Wildlife Warning Reflectors for Altering White-Tailed Deer Behavior Along Roadways. Wildlife Society Bulletin 34(4): 1175-1183.

MDT, Montana Department of Transportation. 2016. Evaluation of Streiter-light wild animal highway warning system on reducing vehicle-animal collisions. Helena, MT: Experimental features evaluation report, HSIP 69-1(22)2, MDT. Online at: https://www.mdt.mt.gov/other/webdata/external/research/docs/epsl/streiter_lite/evaluation.pdf

Riginos, C., M.W. Graham, M.J. Davis, A.B. Johnson, A.B. May, K.W. Ryer, & L.E. Hall. 2018. Wildlife warning reflectors and white canvas reduce deer-vehicle collisions and risky road-crossing behavior. Wildlife Society Bulletin 42(1): 119-130.

Streiter-lite. 2019. Streiter-lite website. Online at: https://sites.google.com/site/strieterlite/costs

Ujvári, M., H.J. Baagøe, & A.B. Madsen. 1998. Effectiveness of wildlife warning reflectors in reducing deer-vehicle collisions: a behavioral study. The Journal of wildlife management 62(3): 1094-1099.

Ujvári, M., H.J. Baagøe & A.B. Madsen. 2004: Effectiveness of acoustic road markings in reducing deervehicle collisions: a behavioural study. Wildlife Biology 10: 155-159.

Deer Whistles Installed on Vehicles

Summary

Deer whistles mounted on vehicles are meant to emit sounds audible to deer and warn them of an approaching vehicle. However, when exposed to deer whistles, deer do not display behavior that would potentially reduce the likelihood of a collision. If deer whistles have the effect claimed by the manufacturers, they could potentially increase the barrier effect of a road and reduce the habitat quality in a zone adjacent to the road.

Detailed Information

Brief Descriptive Narrative

Few scientific evaluations of auditory deterrents to reduce collisions with large wild animals have been conducted. Romin and Dalton (1992) found that mule deer behavior did not change in response to either of two brands of deer whistles (Sav-a-Life Deer Alert and Game Trackers Game Saver; reported in Huijser et al. 2008). Free-ranging mule-deer did not respond to vehicles with deer-whistles attached any different than they did to vehicles without whistles (Romin and Dalton 1992). A study on the range of deer hearing range and found that white-tailed deer hear within the range of 0.25–30 kilohertz (kHz), with best sensitivity between 4–8 kHz (D'Angelo et al. 2007). Because the upper limit of human hearing lies at about 20 kHz, and white-tailed deer can detect frequencies to at least 30 kHz, auditory deterrents at ultrasonic frequencies (>20kHz) may be audible to deer without being audible to humans (D'Angelo et al. 2007). Deer-whistle manufacturers claim to produce products that emit sound at frequencies of ≥15kHz (review in Valitzski et al. 2009), while others reported that the sound frequencies emitted by deer whistles generally falls within the range of 3-12 kHz and may not even be audible to deer when combined with the masking effect of road and car noise (Scheifele et al. 2003).

Valitzski et al. (2009) conducted a study using high-tech sound emitting devices and speakers mounted to the front and sides of a vehicle to test deer reactions. By only sampling during favorable conditions (when there was no heavy precipitation, fog, or high winds that could hinder sound from traveling at the calibrated intensities), based on deer hearing abilities (D'Angelo et al. 2007), and the researcher's calibration, all treatments tested were audible to deer within the "area of influence" (10 m along each side of the road). This study is unique in that it replicates what deer whistles claim to do (deliver pure-tone sounds at the right frequencies and high enough levels to be audible by deer) using fully calibrated and monitored sound equipment, thereby removing any influence of malfunctioning, improperly mounted, or poorly manufactured products. They recorded 319 observations of deer responses to the test vehicle and scored deer responses as: 1) negative reaction- the deer behavior was more likely to result in a collision; 2) positive reaction- the deer behavior was less likely to result in a collision; and 3) neutral reaction- no change in risk of a collision. The same researcher scored all deer reactions to eliminate any observer bias. They had six sound treatments that were randomly assigned to deer including a control (no sound), and 5 pure-tone sounds ranging from 0.28kHz-28kHz (0.28kHz, 1kHz, 8kHz, 15kHz, 28kHz). They found that none of the pure tone sounds they tested altered deer behavior in a way that would reduce the likelihood of a collision (Valitzski et al. 2009). Given the lack of response by deer to sound treatments, the authors concluded that "deer confronted with a vehicle and additional stimuli from auditory deterrents may: 1) have too little time to react as desired, 2) lack the neurological ability to process the alarm information efficiently and respond as desired, or 3) not recognize the sounds we tested as threatening." They conclude that auditory deterrents do not appear to be appropriate for prevention of collisions with deer (Valitzski et al. 2009).

Collision Reduction/Direct Road Mortality Reduction

Deer whistles do not appear to reduce the likelihood of collisions with deer.

Barrier Effect Reduction (=provision of safe crossing opportunities)

Deer whistles do not reduce the barrier effect of roads and traffic.

Potential Undesirable Side Effects

If deer whistles have the effect claimed by the manufacturers, they could potentially increase the barrier effect of a road and reduce the habitat quality in a zone adjacent to the road.

Costs of the Measure

Available from online merchants for less than \$10 (USD).

References

D'Angelo, G.J., A.R. De Chicchis, D.A. Osborn, G.R. Gallagher, R.J. Warren & K.V. Miller. 2007. Hearing range of white-tailed deer as determined by auditory brainstem response. The Journal of Wildlife Management 71(4): 1238-1242.

<u>Huijser, M.P.</u>, P. McGowen, J. Fuller, A. Hardy, A. Kociolek, A.P. Clevenger, D. Smith & R. Ament. 2008. Wildlife-vehicle collision reduction study. Report to Congress. U.S. Department of Transportation, Federal Highway Administration, Washington D.C., USA.

Romin, L.A. & L.B. Dalton. 1992. Lack of response by mule deer to wildlife warning whistles. Wildlife Society Bulletin 20(4): 382-384.

Scheifele, P. M., D.G. Browning & L.M. Collins-Scheifele. 2003. Analysis and effectiveness of deer whistles for motor vehicles: frequencies, levels, and animal threshold responses. Acoustics Research Letters Online 4(3): 71-76.

Valitzski, S.A., G.J. D'Angelo, G.R. Gallagher, D.A. Osborn, K.V. Miller, & R.J. Warren. 2009. Deer responses to sounds from a vehicle-mounted sound-production system. The Journal of Wildlife Management 73(7): 1072-1076.

Olfactory Repellants

Summary

Olfactory repellents are intended to reduce the presence of large wild mammals on and adjacent to a road. Scents that repel large wild mammals, mainly ungulates, can reduce collisions with large wild mammals by 26-43%. Repellents may increase the barrier effect of roads, alter animal behavior near the repellents, and reduce the habitat quality in a zone adjacent to the road.

Detailed Information

Brief Descriptive Narrative

Olfactory and other chemical repellents are designed to deter animals away from the location where they are applied. Commonly used repellents include synthesized animal odors, natural predator excretions, bittering agents, garlic, particulates, and putrescent eggs (Kinley et al. 2003). Relatively few studies have been conducted to investigate their effectiveness in reducing collisions. By using a before-after-control-impact (BACI) design, collisions with large wild mammals decreased between 26- 43% along roads in the Czech Republic (Bíl et al. 2018). Another study estimated that the application of olfactory repellents resulted in a 29% reduction in collisions with roe deer (*Capreolus capreolus*) along sections of roads and railways in the Czech Republic, but it was based on a very small sample size (7 road-killed roe deer before application, and 6 and 4 after application) (Kušta et al. 2015). In addition, the comparison in this study was based on before-after comparison only; the study design did not include control sites.

There are multiple companies that produce olfactory scents, and their ability to repel wildlife is extremely variable (Reidinger and Miller 2013, Seamans et al. 2016). Often, they do not work as well as they are advertised. Some repellents can keep animals from highly palatable food sources (Cox et al. 2015), while deer can become habituated to others (Elmeros et al. 2011). The type of scent selected depends on the species that is targeted. For example, repellents used to target deer did not repel reptiles and amphibians (Kušta et al. 2015).

Collision Reduction/Direct Road Mortality Reduction

Olfactory repellents can reduce collisions with large wild mammals by 26-43% (Kušta et al. 2015, Bíl et al. 2018).

Barrier Effect Reduction

The purpose of olfactory repellents is to create a barrier around the area where the scent is applied. When applied along roads, this means repellents increase the barrier effect of the transportation corridor. In addition, the repellents may also result in reduced habitat quality in a zone adjacent to the road.

Potential Undesirable Side Effects

Repellents may increase the barrier effect of roads, alter animal behavior near the repellents, and reduce the habitat quality in a zone adjacent to the road.

Costs of the Measure

The cost of a 32-ounce container of liquid chemical olfactory repellent can run as low as \$20 - \$40. One container can cover approximately 1,000 ft². In addition to this, the costs of labor and repeated applications should be considered.

References

Bíl, M., R. Andrášik, T. Bartonička, Z. Křivanánková & J. Sedoník. 2018. An evaluation of odor repellent effectiveness in prevention of wildlife-vehicle collisions. Journal of Environmental Management 205: 209-214.

Cox, T.E., P.J. Murray, A.J. Bensen, G.P. Hall & X. Li. 2015. Do fecal odors from native and non-naïve predators cause a habitat shift among macropods? Wildlife Society Bulletin 39(1): 159-164. DOI: 10.1002/wsb.509.

Elmeros, M., J.K. Winbladh, P.N. Anderson, A.B. Madsen & J.T. Christensen. 2011. Effectiveness of odour repellents on red deer (*Cervus elaphus*) and roe deer (*Capreolus capreolus*): a field test. European Journal of Wildlife Research 57(6): 1223-1226.

Kinley, T.A., N.J. Newhouse & H.N. Page. 2003. Evaluation of the wildlife protection system deployed on Highway 93 in Kootenay National Park during autumn, 2003. Sylvan Consulting Ltd., Invermere, British Columbia, Canada.

Kušta, T., Z. Keken & Z. Kůta. 2015. Effectiveness and costs of odor repellents in wildlife-vehicle collisions: a case study in Central Bohemia, Czech Republic. Transportation Research Part D 38 (2015) 1-5.

Reidinger, T. & J.E. Miller. 2013. Wildlife damage management: prevention, problem solving, and conflict resolution. The John Hopkins University Press, Baltimore.

Seamans, T.W., B.F. Blackwell & K.E. Linnell. 2016. Use of predator hair to enhance perceived risk to white-tailed deer in a foraging context. Human-Wildlife Interactions 10(2): 300-311.

Hazing or Aversive Conditioning of Wildlife

Summary

While data are limited, hazing appears to be not effective at reducing collisions with large ungulates, at least not how it has been applied so far (Sielecki 2004, Thomas 2005). Hazing does not reduce the barrier effect of transportation corridors. In some cases, if hazing is "effective" in scaring wildlife away from the road, it can increase the barrier effect of the transportation corridor.

Detailed Information

Brief Descriptive Narrative

Aversive conditioning or hazing is a technique that uses a negative stimulus to cause fear, pain, avoidance, or irritation in an animal engaged in an unwanted behavior. (Mazur 2010, Proppe et al. 2017, Found et al. 2018). Types of measures tried used include pyrotechnics (imitating gunshot sounds), predatorresembling chasing by humans and dogs, chasing with snowmobiles and helicopters, lasers, pepper-spray, throwing/using slingshots to project rocks, shooting with rubber slugs, and changing hunting regimes to extend game species' fear of running into humans going for more than just discreet hunting seasons and areas (Mazur 2010, Cromsigt et al. 2013, Bonnell and Breck, 2016, Proppe et al. 2017, Found et al. 2018). It is primarily used as to keep wildlife from accessing areas where they come into conflict with humans such as urban areas, crop fields, and campsites (Mazur 2010, Proppe et al. 2017, Bonnell and Breck 2016, Found et al. 2018). This context differs significantly from road applications which are linear, often over long distances. Hazing has not been applied at a large scale for ungulates along rural roads in multifunctional landscapes, presumably because of the relatively high level of continuous effort and associated costs, and the likelihood of habituation. Hazing or aversive conditioning has been used with some success to keep wildlife from entering or staying at specific areas where conflict with human activities are likely (Kloppers et al. 2005, Mazur 2010, Found et al. 2018). These applications have all been essentially directed towards maintaining a perimeter around conflict zones. In addition, the effectiveness of hazing is generally measured in terms of producing a flight response, and while this may temporarily move animals away from a conflict area, the treatment must be administered frequently (Kloppers et al. 2005, Mazur 2010, Found et al. 2018). Such frequent interactions with humans and hazing activities may also cause wildlife to become more habituated to humans and hazing situations, diminishing hazing effectiveness over time (Mazur 2010, Found et al. 2018). Wildlife responses to hazing also varies greatly depending on the species, whether or not they are already habituated to human activities, age-class, differences in individual animal's personality traits, and landscape variables, such as the presence of predators (Kloppers et al. 2005, Mazur 2010, Bonnell and Breck 2016, Found et al. 2018, Found & St. Clair 2018). Hazing was not effective efforts to reduce collisions with moose (Alces americanus) in Alaska (Thomas 2005). In British Columbia, Roosevelt elk (Cervus canadensis roosevelti) were relocated when hazing failed as a WVC mitigation measure (Sielecki 2004). Green and blue lasers were found to be ineffective as frightening devices to disperse deer at night (VerCauteren et al. 2006). During treatment and control (observation with no laser) behavioral experiments, deer saw and followed the laser light and appeared to be more curious than frightened (VerCauteren et al. 2006). Lights and water sprays have only limited effectiveness on dispersing white-tailed deer (Odocoileus virginianus) (DeNicola et al. 2000). Hazing with sounds (e.g., pyrotechnics, cannons, guns, and helicopters) may offer a temporary solution for dispersing animals, but noise is a consideration in areas of human populations (DeNicola et al. 2000, Peterson 2003). Aversive conditioning treatments resembling predatory chases by humans and dogs were effective in increasing flight responses in 24 moderately habituated radio-collared elk (Cervus canadensis); habituated animals have been associated with collisions in Banff National Park (Kloppers et al. 2005). Natural wolf activity, however, appeared to reduce the efficacy of the aversive conditioning techniques (i.e., elk remained closer to town

sites) (Kloppers et al. 2005). Aversive conditioning has shown some success in keeping grizzly bears off roadsides (Gibeau et al. 1996).

Active hazing of animals using helicopters can cost in the tens of thousands of dollars, depending on the number of days hazing is required. Using personnel to haze can cost approximately \$200/day for the individual plus additional costs of vehicles, gas, etc. Hazing could potentially increase the barrier effect by driving animals away from roads.

Collision Reduction/Direct Road Mortality Reduction

While data are limited, hazing appears to be not effective at reducing collisions with large ungulates, at least not how it has been applied so far (Sielecki 2004, Thomas 2005). In addition, hazing can cause animals to panic, and some flight responses can be towards the road rather than away from the road (Proppe et al. 2017)).

Barrier Effect Reduction (=provision of safe crossing opportunities)

Hazing does not reduce the barrier effect of transportation corridors. In some cases, if hazing is "effective" in scaring wildlife away from the road, it can increase the barrier effect of the transportation corridor.

Potential Undesirable Side Effects

If hazing is effective in keeping wildlife away from roads it increases the barrier effect. Because hazing usually exposes wildlife to contact with humans, animals may also become more habituated to humans and their hazing efforts, potentially leading to more conflicts in the future (Found et al. 2018). Hazing also subjects wildlife to frequent bouts of increased stress, which may affect their survival probability (Proppe et al. 2017).

Costs of the Measure

Wyoming Game and Fish Department uses pyrotechnics, snowmobiles, and helicopters for hazing operations to keep elk from foraging on hay crop stores and reduce the risk of disease transmission by keeping cattle and elk separated during winter months when large numbers of elk congregate in lower elevation areas. The Game and Fish Department has spent between \$1,000 and \$10,000 in most years using helicopters to haze elk in the Bridger-Teton area. Annual snowmobile operation costs in this area routinely exceed \$10,000. These costs are in addition to personnel salaries, which they estimated to be \$176/game warden/day (Hamilton 2008)).

Mazur (2010) used aversive conditioning to keep wild and food-conditioned black bears out of campsites, garbage cans, and other conflict areas. They used a variety of methods including chasing, throwing rocks, slingshots, pepper spray, and shooting with rubber slugs. They found that the costs of firearms, ammunition, and training was about \$400 per year (the authors did not specify if this was per person or total costs), and that personnel salaries prorated by the portion of time spent on aversive conditioning costs were around \$4,200/person/year. They noted that while aversive conditioning can be successful to drive bears away from developed areas, the results are short-lived especially with bears that were already food conditioned (they measured effectiveness in terms of hours the bears stayed away). They found that the main uses for aversive conditioning with food-conditioned bears was to: 1) Modify unacceptable behaviors (i.e. grabbing food off a picnic table occupied by people) to those deemed acceptable for human safety (i.e. waiting until the people had moved out of the area before scavenging for food), 2) Keep bears out of the area for long enough to install bear-proof facilities, and 3) Keep females with cubs out of developed areas so the cubs do not learn the undesired behavior from their mother.

References

Bonnell, M.A. & S. Breck. 2016. Using coyote hazing at the community level to change coyote behavior and reduce human-coyote conflict in urban environments. In: Proceedings of the Vertebrate Pest Conference 27(27).

Cromsigt, J.P., D.P. Kuijper, M. Adam, R.L. Beschta, M. Churski, A. Eycott, G.I. Kerley, A. Mysterud, H. Schmidt, & K. West. 2013. Hunting for fear: innovating management of human-wildlife conflicts. Journal of Applied Ecology 50(3): 544-549.

DeNicola, A.J., K.C. VerCauteren, P.D. Curtis & S.E. Hygnstrom. 2000. Managing White-Tailed Deer in Suburban Environments: A Technical Guide. A publication of the Cornell Cooperative Extension, The Wildlife Society–Wildlife Damage Management Working Group, and the Northeast Wildlife Damage Research and Outreach Cooperative.

Found, R., E.L. Kloppers, T.E. Hurd & C. Cassady St. Clair. 2018. Intermediate frequency of aversive conditioning best restores wariness in habituated elk (*Cervus canadensis*). PloS one, 13(6), e0199216.

Found, R. & C. Cassady St. Clair. 2018. Personality influences wildlife responses to aversive conditioning. The Journal of Wildlife Management, 82(4): 747-755.

Gibeau, M.L. & K. Heuer. 1996. Effects of transportation corridors on large carnivores in the Bow River Valley, Alberta. In: Evink, G.L., P. Garrett, D. Zeigler, and J. Berry (eds.). Proceedings of the Transportation Related Wildlife Mortality Seminar: Trends in Addressing Transportation Related Wildlife Mortality. FL-ER-58-96. Florida Department of Transportation, Tallahassee, Flotida, USA.

Hamilton, C. 2008. Bridger-Teton National Forest's Long-Term Special Use Authorization for Wyoming Game and Fish Commission to Use National Forest System Lands for Their Winter Elk Management Programs, Environmental Impact Statement. Jackson, WY. Online at: https://play.google.com/books/reader?id=F0Y3AQAAMAAJ&pg=GBS.PR1

Kloppers, E.L., C. Cassady St. Clair & T.E. Hurd. 2005. Predator-resembling aversive conditioning for managing habituated wildlife. Ecology and Society 10(1): 31. [online] URL: http://www.ecologyandsociety.org/vol10/iss1/art31/

Mazur, R.L. 2010. Does aversive conditioning reduce human - black bear conflict? The Journal of Wildlife Management, 74(1): 48-54.

Peterson, M.N. 2003. Management Strategies for Endangered Florida Key Deer. MSc. Thesis. Texas A&M University, College Station, Texas, USA.

Proppe, D.S., N. McMillan, J.V. Congdon & C.B. Sturdy. 2017. Mitigating road impacts on animals through learning principles. Animal cognition, 20(1): 19-31.

Sielecki, L.E. 2004. WARS 1983–2002—Wildlife Accident Reporting and Mitigation in British Columbia: Special Annual Report. Ministry of Transportation, Engineering Branch. Environmental Management Section. Victoria, British Columbia, Canada.

Thomas, S.E. 1995. Moose Vehicle Accidents on Alaska's Rural Highways. Alaska Department of Transportation and Public Facilities, Central Region, Design and Construction Division, Alaska, USA.

VerCauteren, K.C., J.M. Gilsdorf, S.E. Hygnstrom, P.B. Fioranelli, J.A. Wilson & S. Barras. 2006. Green and blue lasers are ineffective for dispersing deer at night. Wildlife Society Bulletin 34(2): 371-374.

Wildlife Crossing Personnel or Guards that Stop Traffic

Summary

In some cases, agency personnel direct traffic or help guide animals across the road. It ois unknown id this effort reduced collisions, though it seems likely. If traffic is halted to allow animals to approach and cross the road, the effort reduces the barrier effect of the road and traffic.

Detailed Information

Brief Descriptive Narrative

In some cases, agency personnel direct traffic or help guide animals across the road. This situation typically occurs in National Parks where mini-traffic jams (referred to as "animal jams") occur as vehicles stop on the highway to view wildlife. In some cases, this traffic control is conducted by park staff. In other situations, it may be conducted by volunteers. The efforts are typically directed at managing traffic flow and not having people block the road with their vehicles. In addition, if animals appear interested in crossing the road, personnel may stop traffic so that animals have an opportunity to come close to the road and successfully cross to the other side. Wildlife crossing personnel or crossing guards typically manage traffic flow to avoid having people block the road with their vehicles as they watch wildlife on or alongside the road. If animals appear interested in crossing the road, personnel may stop traffic so that animals have an opportunity to come close to the road and successfully cross to the other side. This effort can be conducted by agency personnel or volunteers. For example, Bugle Corps in Rocky Mountain National Park manages traffic along the park's roads during the Rocky Mountain elk (*Cervus elaphus nelsoni*) rutting (breeding) season (USA Today, 2006).

Collision Reduction/Direct Road Mortality Reduction Unknown

Barrier Effect Reduction (=provision of safe crossing opportunities)

Unknown. However, if the personnel or volunteers stop traffic to allow animals to approach and cross the road, the effort reduces the barrier effect of the road and traffic.

Potential Undesirable Side Effects

People directing traffic are at risk because of close proximity to vehicles in combination with distracted drivers. However, an unmanaged traffic jam associated with wildlife on or near the road also represents a dangerous situation for pedestrians, wildlife, and people in their vehicles.

Costs of the Measure

Personnel costs or staff time to train volunteers to act as wildlife guards.

References

USA Today. 2006. 'Bugle Corps' clears the way for randy elk. USA Today. Retrieved from: http://www.usatoday.com/news/nation/2006-09-24-bugle-corps_x.htm

Deicing Alternatives that are a Non-attractant to Animals

Summary

While removing road salt pools is likely to reduce collisions with moose, there were no studies identified that evaluated the potential benefits of reducing the amount of road salt or applying alternatives to road salt on collisions with large mammals in general. Eliminating or reducing road salt, or applying alternatives to road salt, does not reduce the barrier effect of the transportation corridor. If road salts or alternative deicers are combined with repellents, they have the potential to increase the barrier effect of the transportation corridor.

Detailed Information

Brief Descriptive Narrative

Road salts (e.g. sodium chloride (NaCl)) are substances used on roads to combat slippery conditions as a result of snow and ice. Distributing salt to the road surface results in a lower freezing point of water, and allows for better grip of the vehicles' tires on the pavement. Some animal species, especially moose (*Alces americanus*) and bighorn sheep (*Ovis canadensis*), are known to be attracted to roads and adjacent rights-of-ways because of road salt (Huijser et al. 2008, Laurian et al. 2008, Grossman et al. 2011). The animals are attracted to the salt licks because they provide essential minerals. Animals that spend more time on and adjacent to highways are at increased risk of being hit by vehicles. While reducing or eliminating road salt can result in fewer collisions with large wild mammals, road safety for people would deteriorate. Therefore, potential alternative deicers have been investigated over the last few decades. The objective is to identify alternative deicers that are at least as effective in combatting slippery road conditions as road salt, but that are not, or far less, attractive to wildlife. However, many alternatives to road salt are also detrimental to the environment and quantitative data on the potential to reduce collisions with large wild mammals are lacking.

Chloride salts are often added to sand or gravel in winter road maintenance to combat slippery roads. While such chemicals reduce snow and ice on the road surface, they can also attract some wildlife species to the road surface and adjacent rights-of-way. This can result in an increase in collisions with vehicles, especially in areas where natural salt licks are limited (Brownlee et al. 2000). Examples of large mammal species known to be attracted to roads and adjacent rights-of-ways because of road salt are moose (*Alces americanus*) and bighorn sheep (*Ovis canadensis*) (Huijser et al. 2008, Laurian et al. 2008, Grossman et al. 2011). However, the use of road salt is also known to negatively affect water quality, aquatic species (e.f. amphibians), vegetation, and birds (e.g. Mineau and Brownlee 2005, Laurian et al. 2012, Cosentino et al. 2014).

A study of radio-collared moose in New Hampshire determined that their home ranges converged on the area containing roadside salt (NaCl) licks formed by runoff of road salt (Miller and Litvaitis 1992). These roadside salt licks increased the probability of moose-vehicle collisions and increased brain worm infections in moose and white-tailed deer (Miller and Litvaitis 1992). Based on modeling GPS movements of moose in relationship to salt pools, there was an estimated 49% reduction in road crossings when salt pools were removed (Grosman et al. 2009). Statistical models estimate a 22-79% reduction in moose road crossings with the removal of salt pools (Grosman et al. 2011). While reducing or eliminating chlorides and favoring the use of alternative deicers (without salt) seems an advisable strategy to reduce the attractiveness of road corridors to certain wildlife species, great care must be given to the effectiveness to combatting slippery road conditions in winter. Road salt (NaCl) can be mixed with calcium chloride (CaCl₂) or magnesium chloride (MgCl₂) and organic additives. Some of the alternatives or mixtures have greater melting ability and penetrates ice faster (Government of Canada, 2001). These mixtures have a lower freezing point. Some additives to road salt can reduce the attractiveness to ungulates while others do not, or evidence is lacking

(Brown et al. 2000, Cryotech 2019), but no evidence is provided. Organic matter is also being tested as a sustainable deicer, with current applications including organic waste, wastewater, cheese brine, pickle brine, potato juice, and beet juice (EDI 2015, Reddington 2018, Schuler and Relyea 2018). There were no studies identified that directly evaluated the effect of road salts, reducing road salts, or the application of alternatives to road salt on collisions with large wild mammals.

Collision Reduction/Direct Road Mortality Reduction

While removing road salt pools is likely to reduce collisions with moose, there were no studies identified that evaluated the potential benefits of reducing the amount of road salt or applying alternatives to road salt on collisions with large mammals.

Barrier Effect Reduction

Eliminating or reducing road salt, or applying alternatives to road salt, does not reduce the barrier effect of the transportation corridor. If road salts or alternative deicers are combined with repellents, they have the potential to increase the barrier effect of the transportation corridor.

Potential Undesirable Side Effects

Some deicing alternatives may be similarly damaging to the environment as traditional road salt (Hanslin 2011, Harless et al. 2011, Nutile and Solan 2019) while others can be more damaging and reduce oxygen concentration in water, have detrimental effects on aquatic species and the ecosystem (e.g., Jouiti et al. 2003, Harless et al. 2011, Schuler et al. 2017, Schuler and Relyea 2018).

Costs of the Measure

The cost to remove salt pools can be expensive, as some will require earth-work and additional changes to the geometric design of the road. The costs for de-icing alternatives is highly variable. However, acetates maybe about 10 times as expensive as traditional road salts (Kelting and Laxson 2010). Nonetheless, costbenefit ratios can be complex depending on the parameters included (Fay et al. 2015).

References

Brown, W.K, W.K. Hall, L.R. Linton, R.E. Huenefeld & L.A. Shipley. 2000. Repellency of three compounds to caribou. Wildlife Society Bulletin 28(2): 365-371.

Brownlee, L., P. Mineau & A. Baril. 2000. Canadian Environmental Protection Act Priority Substances List: Supporting Documents for Road Salts: Road Salts and Wildlife: An Assessment of the Risk. Report submitted to the Environmental Resource Group on Road Salts, Commercial Chemicals Evaluation Branch, Environment Canada: Hull, Quebec, Canada.

Cosentino, B.J., D.M. Marsh, K.S. Jones, J.J. Apodaca, C. Bates, J. Beach, K.H. Beard, K. Becklin, J.M. Bell, C. Crockett, G. Fawson, J. Fjelsted, E.A. Forys, K.S. Genet, M. Grover, J. Holmes, K. Indeck, N.E. Karraker, E.S. Kilpatrick, T.A. Langen, S.G. Mugel, A. Molina, J.R. Vonesh, R.J. Weaver & A. Willey. 2014. Citizen science reveals widespread negative effects of roads on amphibian distributions. Biological Conservation 180: 31–38. doi:10.1016/j.biocon.2014.09.027

Cryotech Deicing Technology. 2019. Cryotech CMA Calcium Magnesium Acetate. http://www.cryotech.com/cryotech-cma-commercial.

EDI Environmental Dynamics Inc. 2015. Large Mammal-Vehicle Collisions: Review of Mitigations and Analysis of Collisions in Yukon. Prepared for the Yukon Government's Preventing Yukon Wildlife Collisions Interdepartmental Working Group.

Fay, L., D. Veneziano, A. Muthumani, X. Shi, A. Kroon, C. Falero, M. Janson & S. Petersen. 2015. Benefit-Cost of Various Winter Maintenance Strategies. Western Transportation Institute- Montana State University, Bozeman, Montana, USA.

Government of Canada – Department of Environment and Health. 2001. Priority Substances List Assessment Report – Road Salts. Canadian Environmental Protection Act 1999.

Grosman, P.D., J.A.G. Jaeger, P.M. Biron, C. Dussault & J.P. Ouellet. 2009. Reducing moose-vehicle collisions through salt pool removal and displacement: an agent-based modeling approach. Ecology and Society 14(2): 17.

Grosman, P.D., J.A.G. Jaeger, P.M. Biron, C. Dussault & J.P. Ouellet. 2011. Trade-off between road avoidance and attraction by roadside salt pools in moose: an agent-based model to assess measures for reducing moose-vehicle collisions. Ecological Modelling 222 (2011): 1423-1435.

Hanslin, H.M. 2011. Short-term effects of alternative de-icing chemicals on tree sapling performance. Urban Forestry & Urban Greening 10(1): 53-59.

Harless, M.L., C.J. Huckins, J.B. Grant & T.G. Pypker. 2011. Effects of six chemical deicers on larval wood frogs (*Rana sylvatica*). Environmental Toxicology and Chemistry 30(7): 1637-1641.

<u>Huijser, M.P.</u>, K.J.S. Paul, L. Oechsli, R. Ament, A.P. Clevenger & A. Ford. 2008. Wildlife-vehicle collision and crossing mitigation plan for Hwy 93S in Kootenay and Banff National Park and the roads in and around Radium Hot Springs. Report 4W1929 B, Western Transportation Institute – Montana State University, Bozeman, Montana, USA.

Joutti, A., E. Schultz, P. Pessala, T. Nystfin & P. Hellstén. 2003. Ecotoxicity of Alternative De-icers. Journal of Soils & Sediments 3(4): 269-272.

Kelting, D.L. & C.L. Laxson. 2010. Review of Effects and Costs of Road De-icing with Recommendations for Winter Road Management in the Adirondack Park. Adirondack Watershed Institute Report # AWI2010-01. Adirondack Watershed Institute, Paul Smiths, New York, USA.

Laurian, C., C. Dussault, J.P. Ouellet, R. Courtois, M. Poulin & L. Breton. 2008. Behavioral adaptions of moose to roadside salt pools. The Journal of Wildlife Management 72(5): 1094-1100.

Laurian, C., C. Dussault, J.P. Ouellet, R. Courtois & M. Poulin. 2012. Interactions between a large herbivore and a road network. Ecoscience 19(1): 69-79.

Miller B.K. & J.A. Litvaitis. 1992. Use of roadside salt licks by moose (*Alces alces*) in northern New Hampshire. Canadian Field-Naturalist 106: 112–117.

Mineau, P. & L. Brownlee. 2005. Road salts and birds: an assessment of the risk with particular emphasis on winter finch mortality. Wildlife Society Bulletin 33(3): 835-841.

Nutile, S.A. & M.E. Solan 2019. Toxicity testing of "eco-friendly" de-icing formulations using *Chironomus dilutus*. Environmental Pollution 246: 408-413.

Reddington, H. 2018. Sand verse salt and the battle to de-ice winter roads. Retrieved from https://studybreaks.com/news-politics/de-ice-winter-roads/.

Schuler, M.S., W.D. Hintz, D.K. Jones, L.A. Lind, B.M. Mattes, A.B. Stoler, K.A. Sudol & R.A. Relyea. 2017. How common road salts and organic additives alter freshwater food webs: in search of safer alternatives. Journal of Applied Ecology 54: 1353-1361.

Schuler, M.S. & R.A. Relyea. 2018. Road salt and organic additives affect mosquito growth and survival: an emerging problem in wetlands. Oikos 127(6): 866-874.

Reduce Nutritional Value of Roadside Vegetation

Summary

Vegetation clearing can result in about 50% reduction in collisions with large mammals, but it may also not be effective at all. See the section on "increasing visibility: vegetation management" for more details. Vegetation mowing and clearing can both positively and negatively affect the habitat for various species in the right-of-way. It can negatively affect the barrier effect of roads and traffic for species that depend on cover.

Detailed Information

Brief Descriptive Narrative

Roadside vegetation can attract wildlife, including deer and bear species, to roads and increase the likelihood of collisions (Reinhart et al. 2001). Vegetation along roads may start to grow earlier in the season (light, partially sloped towards the sun) than in surrounding forested habitat (Bellis and Graves 1971, Feldhamer et al. 1986, Kinley et al. 2003). Relatively green and abundant vegetation along roads has also been reported in relatively dry areas (Lee et al. 2004). Run-off from roads and relatively high levels of nitrogen deposition (Angold 1997) may also help explain the sometimes relatively abundant and attractive vegetation in rights-of-way.

Some management efforts of vegetation in the right of way are focused on making the vegetation less of an attractant to wildlife (i.e., by planting unpalatable species, reducing forage quality, removing shrubs, or applying noxious chemicals) (e.g. Rea 2003). However, cutting and mowing may also increase the nutritional value of vegetation for foraging by ungulates. The regrowth and new sprouts of the vegetation after cutting can be an attractant to ungulates, although it depends on the timing of the cutting (Rea 2003, Guyton et al. 2014). However, in Newfoundland, vegetation cutting reduced the attractiveness of the vegetation to moose (Tanner and Leroux 2015). Dandelion and clover in roadside vegetation can be especially attractive to bears (Reinhart et al. 2001). See the section on "increasing visibility: vegetation management" for more details.

Collision Reduction/Direct Road Mortality Reduction

Vegetation clearing can result in about 50% reduction in collisions with large mammals, but it may also not be effective at all. See the section on "increasing visibility: vegetation management" for more details.

Barrier Effect Reduction

Vegetation mowing and clearing can both positively and negatively affect the habitat for various species in the right-of-way (Huijser and Clevenger 2006, Silva et al. 2019). It can negatively affect the barrier effect of roads and traffic for species that depend on cover (Huijser and Clevenger 2006, Lewis et al. 2011, Kite et al. 2016).

Potential Undesirable Side Effects

Cutting and mowing may increase rather than decrease the nutritional value of vegetation for foraging by ungulates. The regrowth and new sprouts of the vegetation after cutting can be an attractant to ungulates, although it depends on the timing of the cutting (Rea 2003, Guyton et al. 2014). However, in Newfoundland, vegetation cutting reduced the attractiveness of the vegetation to moose (Tanner and Leroux 2015).

Costs of the Measure

See the section on "increasing visibility: vegetation management" for more details.

References

Angold, P.G. 1997. The impact of a road upon adjacent heathland vegetation: Effects on plant species composition. Journal of Applied Ecology 34(2): 409-417.

Bellis, E.D. & H.B. Graves. 1971. Collision of vehicles with deer studied on Pennsylvania interstate road section. Highway Research News 43: 13-16.

Feldhamer, G.A., J.E. Gates, D.M. Harman, A.J. Lorange & K.R. Dixon. 1986. Effects of interstate highway fencing on white-tailed deer (Odocoileus virginianus) activity. Journal of Wildlife Management 50(3): 497–503.

Guyton, J., J. Jones & E. Entsminger. 2014. Alternative Mowing Regimes'Influence on Native Plantsand Deer: SS228 Final Project Report. Report no. FHWA/MDOT-RD-14-228. Mississippi State University Departments of Wildlife Fisheries and Aquaculture and Department of Biochemistry, Molecular Biology, Entomology, and Plant Pathology, Starkville, Mississippi, USA.

Huijser, M.P. & A.P. Clevenger. 2006. Habitat and corridor function of rights-of-way. Pages 233-254 in: J. Davenport & J.L. Davenport (Eds.): The ecology of transportation: managing mobility for the environment. Series: Environmental Pollution, Vol. 10. Springer, The Netherlands.

Kinley, T.A., N.J. Newhouse & H.N. Page. 2003. Evaluation of the Wildlife Protection System Deployed on Highway 93 in Kootenay National Park During Autumn, 2003. November 17, 2003. Sylvan Consulting Ltd. Invermere, British Columbia, Canada.

Kite, R. T. Nelson, G. Stenhouse & C. Darimont. 2016. A movement-driven approach to quantifying grizzly bear (*Ursus arctos*) near-road movement patterns in west-central Alberta, Canada. Biological Conservation 195 (2016) 24-32.

Lee, E., U. Klöcker, D.B. Croft & D. Ramp. 2004. Kangaroo-vehicle collisions in Australia's sheep rangelands, during and following drought periods. Australian Mammalogy 26: 215-226.

Lewis, J.S., J.L. Rachlow, J.S. Horne, E.O. Garton, W.L. Wakkinen, J. Hayden & P. Zager. 2011. Identifying habitat characteristics to predict highway crossing areas for black bears within a human-modified landscape. Landscape and Urban Planning 101: 99-107.

Rea RV. 2003. Modifying roadside vegetation management practices to reduce vehicular collisions with moose *Alces alces*. Wildlife Biology, 9(4):81-9. DOI: 10.2981/wlb.2003.030

Reinhart, D.P., M.A. Haroldson, D.J. Mattson & K.A. Gunther. 2001. Effects of exotic species on Yellowstone's grizzly bears. Western North American Naturalist 61(3): 277-288.

Silva, C., M.P. Simoes, A. Mira & S.M. Santos. 2019. Factors influencing predator roadkills: The availability of prey in road verges. Journal of Environmental Management 247: 644–650.

Tanner, A.L. & S.J. Leroux. 2015. Effect of roadside vegetation cutting on moose browsing. *PLoS ONE*, 10(8): e0133155. https://doi.org/10.1371/journal.pone.0133155

Alter Wildlife Habitat Outside of Right-of-Way and Intercept Feeding

Summary

Intercept feeding is a specific form of habitat alteration; instead of reducing the quantity or quality of the habitat, food is provided away from the road with the intent that that will keep animals from coming close to the road where they may be hit by vehicles. For habitat alteration measures to result in a substantial reduction in collisions with large wild mammals, the activities would have to take place on a very large spatial scale and take a long time to take effect. For intercept feeding the benefits may be temporary, and result in negative side effects. The effectiveness of this measure in reducing AVCs is unknown. Habitat alterations away from the road do not decrease the barrier effect of the transportation corridor. However, if intercept feeding is successful, fewer individuals may approach and cross the road.

Detailed Information

Brief Descriptive Narrative

When there is a matrix of good cover with good feeding habitat, deer population densities are typically relatively high. The size of the herd can be reduced through culling, relocation, or anti-fertility treatment, but if the habitat remains similar, deer densities will quickly return to their original levels, partly as the result of density-dependent fertility. Therefore, habitat alterations that limit the population density in certain areas can be considered. Intercept feeding is a specific form of habitat alteration; instead of reducing the quantity or quality of the habitat, food is provided away from the road with the intent that that will keep animals from coming close to the road where they may be hit by vehicles. For habitat alteration measures to result in a substantial reduction in collisions with large wild mammals, the activities would have to take place on a very large spatial scale and take a long time to take effect. For intercept feeding the benefits may be temporary, and result in negative side effects. In addition, approval and coordination with the landowners would be required, and changes in land use are likely problematic. However, habitat alteration, does have the potential to reduce the frequency and level of population culling, relocation, and anti-fertility treatment needed to reduce deer population density to an "accepted" level.

Population density for a wildlife species usually heavily depends on the quality of their habitat. For example, an abundance of food and cover, in combination with an absence of predators and hunting, allows for relatively high deer population densities (e.g. Porter and Underwood 1999, Côté et al. 2004). In general, good feeding habitat for deer may include young forests (e.g., in harvested areas that have been replanted or that have naturally regenerated), agricultural lands (hay or alfalfa meadows, especially if they are fertilized and irrigated, and crop lands), lawns and gardens (including golf courses), and riparian habitat. Good cover is provided by forests or shrubland. When there is a matrix of good cover with good feeding habitat, deer population densities are typically relatively high. The size of the herd can be reduced through culling, relocation, or anti-fertility treatment, but if the habitat remains similar, deer densities will quickly return to their original levels, partly as the result of density-dependent fertility. Therefore, habitat alterations that limit the population density in certain areas can be considered. These measures may include reducing the amount of edge habitat by having larger patches of cover and feeding habitat or reducing the quality and quantity of the available food (e.g. Pettorelli et al. 2005). Reducing the quality of the available food may be achieved by certain mowing or cutting practices, allowing for natural succession to more mature forests (where applicable) with different grass-herb and shrub vegetation on the forest floor, and reducing or stopping irrigation and the use of fertilizers (Gill et al. 1996). Reducing the quantity of the available food can be achieved by allowing the natural succession to more mature forests (where applicable) with less grass-herb and shrub vegetation on the forest floor, or making prime feeding habitat unavailable to the deer, e.g., through the use of wildlife fencing (Gill et al. 1996).

Intercept feeding is a specific form of habitat alteration; instead of reducing the quantity or quality of the habitat, food is provided away from the road with the intent that that will keep animals from coming close to the road where they may be hit by vehicles. An experiment with intercept feeding for mule deer indicated that collisions may have been reduced by about 50% (Wood and Wolfe 1988). However, no information was provided on the number of DVCs before intercept feeding stations were operational. After testing the effectiveness of scent marking, forest clearing, and supplemental feeding, researchers in Norway concluded that these combined efforts might help reduce (but not eliminate) moose-train collisions if applied over long distances (Andreassen et al. 2005). Attempts at discouraging animals from accessing road salt using intercept mineral baiting were unsuccessful in Jasper National Park, Canada (Bertwistle 1997). Diversionary salt licks have been testes to reduce mortality of small populations of Mountain goats (*Oreamnus americanus*) (<50 individuals) in select locations in British Columbia, Canada. For these small populations, mortality of even a few individuals represents an unacceptable loss for the population (Harper 2019). No results are available at this time.

Intercept feeding may work in some cases, such as for short-term reductions in areas of high deer concentrations or in combination with other mitigation measures (Wood and Wolfe 1988, Farrell et al. 2002, Knapp 2005). However, intercept feeding is labor intensive and may create a dependency on supplemental food and may eventually increase population size (Wood & Wolfe 1988, Farrell et al. 2002). In addition, non-natural high concentrations of wildlife may also increase the transmission rate and spread of contagious diseases.

For habitat alteration measures to result in a substantial reduction in collisions with large wild mammals, the activities would have to take place on a very large spatial scale and take a long time to take effect. For intercept feeding the benefits may be temporary, and result in negative side effects. In addition, approval and coordination with the landowners would be required, and changes in land use are likely problematic. However, habitat alteration, does have the potential to reduce the frequency and level of population culling, relocation, and anti-fertility treatment needed to reduce deer population density to an "accepted" level.

Collision Reduction/Direct Road Mortality Reduction Insufficient information.

Barrier Effect Reduction

Habitat alterations away from the road do not decrease the barrier effect of the transportation corridor. However, if intercept feeding is successful, fewer individuals may approach and cross the road.

Potential Undesirable Side Effects

Intercept feeding may lead to dependency of wildlife on unnatural food sources and increased transmission of diseases.

Costs of the Measure Unknown but likely highly variable.

References

Andreassen, H.P., H. Gundersen & T. Storaas. 2005. The effect of scent-marking, forest clearing, and supplemental feeding on moose-train collisions. Journal of Wildlife Management 69(3): 1125-1132.

Bertwistle, J. 1997. Performance evaluation of mitigation measures in Jasper National Park, Alberta. In: Clevenger, A.P., and K. Wells (eds.). Proceedings of the Second Roads, Rails and the Environment

Workshop: 65–71. Parks Canada, Banff National Park, Alberta & Columbia Mountains Institute of Applied Ecology, Revelstoke, Canada.

Côté, S.D., T.P. Rooney, J.P. Tremblay, C. Dussault & D.M. Waller. 2004. Ecological impacts of deer overabundance. Annual Review of Ecology, Evolution, and Systematics 35: 113-147.

Farrell J.E., L.R. Irby & P.T. McGowen. 2002. Strategies for ungulate-vehicle collision mitigation. Intermountain Journal of Sciences 8: 1-18.

Gill, R.M.A., A.L. Johnson, A. Francis, K. Hiscocks & A.J. Peace. 1996. Changes in roe deer (*Capreolus capreolus* L.) population density in response to forest habitat succession. Forest Ecology and Management 88(1-2): 31-41.

Harper, T. 2019. Needs more salt: Kootenay goats lured away from B.C. highways with diversionary licks. Coast Mountain News. Retrieved from: https://www.coastmountainnews.com/news/needs-more-salt-kootenay-goats-lured-away-from-b-c-highways-with-diversionary-licks/

<u>Huijser, M.P.</u>, P. McGowen, J. Fuller, A. Hardy, A. Kociolek, A.P. Clevenger, D. Smith & R. Ament. 2008. Wildlife-vehicle collision reduction study. Report to Congress. U.S. Department of Transportation, Federal Highway Administration, Washington D.C., USA.

Huijser, M.P. & P.T. McGowen. 2010. Reducing wildlife-vehicle collisions. *In:* Beckmann, J.P., A.P. Clevenger, M.P. Huijser & J.A. Hilty (eds.). 2010. Safe Passages. Highways, Wildlife, and Habitat Connectivity. Island Press. Washington D.C., USA.

Knapp, K. 2005. Crash reduction factors for deer vehicle crash countermeasures. Transportation Research Record 1908: 172-179.

Pettorelli, N., J.-M. Gaillard, N.G. Yoccoz, P. Duncan, D. Maillard, D. Delorme, G. Van Laere & C. Toigo. 2005. The response of fawn survival to changes in habitat quality varies according to cohort quality and spatial scale. Journal of Animal Ecology 74(5): 972-981.

Porter, W.F. & H.B. Underwood. 1999. Of elephants and blind men: deer management in the U.S. National Parks. Ecological Applications 9(1): 3-9.

Wood, P. & M.L. Wolfe. 1988. Intercept feeding as a means of reducing deer vehicle collisions. Wildlife Society Bulletin 16: 376-380.

Expand Road Median

Summary

Wide vegetated medians may allow animals to cross the lanes for one travel direction and rest and assess traffic going in the opposite direction before completing their crossing. However, wide medians may provide food and shelter from some human disturbances (e.g. hunting) and can be associated with higher risk of collisions rather than lower risk. It is unclear whether a vegetated median reduces the barrier effect of roads.

Detailed Information

Brief Descriptive Narrative

Crossing multiple lanes of traffic, especially when vehicles are moving in high volume in opposite directions, is a difficult task for any animal. It has been suggested that wider medians can provide a "refuge" for the animals and allow them a chance to stop and reevaluate. The assumption is that expanded, vegetated medians may allow animals to deal with only one direction of traffic at a time, giving them the opportunity to stop halfway and wait for an adequate gap in traffic before attempting to cross the remaining lanes. However, a literature review found that it was unclear whether a vegetated median improved the crossing opportunity for wildlife (Clevenger and Kociolek 2006). Moreover, wide medians have been associated with higher risk of collisions with large wild ungulates rather than lower risk (Prendergast 2009). Median barriers (e.g. concrete "Jersey" barriers, guardrails, and cable barriers) can increase the barrier effect of roads and increase collisions if an animal spends more time figuring out how to cross such a barrier (Clevenger and Kociolek 2013).

Collision Reduction/Direct Road Mortality Reduction

Wider median barriers have not been documented to reduce collisions with large wild mammals. To the contrary, wider median barriers may be associated with higher risk of these types of collisions.

Barrier Effect Reduction (=provision of safe crossing opportunities)

Expanded, vegetated medians may allow animals to deal with only one direction of traffic at a time, giving them the opportunity to stop halfway and wait for an adequate gap in traffic before attempting to cross the remaining lanes. However, a literature review found that it was unclear whether a vegetated median improved the crossing opportunity for wildlife (Clevenger and Kociolek 2006). Medians with barriers (such as concrete "Jersey" barriers, metal guardrails, or cables) can actually increase the barrier effect of roads.

Potential Undesirable Side Effects

Wide medians may have attractive vegetation for large wild ungulates, and despite their proximity to traffic, they may also have little disturbance from people. Food and shelter from humans (e.g. hunters) may cause animals to spend more time in wide medians and, as a result, increase the probability of collisions with vehicles.

Costs of the Measure Unknown

References

Clevenger, A. P. & A.V. Kociolek. 2006. Highway median impacts on wildlife movement and mortality: state of the practice survey and gap analysis (No. F/CA/MI-2006/09). California. Dept. of Transportation.

Clevenger, A.P. & A.V. Kociolek. 2013. Potential impacts of highway median barriers on wildlife: State of the practice and gap analysis. Environmental management 52(5): 1299-1312.

Prendergast, A. 2009. In Colorado, it's not about why the wildlife cross the road, but whether they'll survive the trip. Westword, 30 July 2009. https://www.westword.com/news/in-colorado-its-not-about-why-the-wildlife-cross-the-road-but-whether-theyll-survive-the-trip-5104655

Wildlife Culling

Summary

Depending on the extent of deer population reduction and the size of the culling area, collisions with deer were reduced by 68.4% on average (range 30-94%). Culling animals does not reduce the barrier effect of transportation infrastructure and traffic

Detailed Information

Brief Descriptive Narrative

Culling is the process of killing animals in an effort to reduce their population size because of humanwildlife conflicts, disease, or conflicts with other species (Urbanek et al. 2011, Williams et al. 2013, Muller et al. 2014, Mawson et al. 2016). In some cases, especially on islands, the objective is to not just reduce the population size of a species, but to eradicate a non-native species from the area with the goal to restore native species (Portelli and Carlile 2020, Serr et al. 2020). In this report the focus is on reducing the population size of large wild mammal species rather than eliminating these populations altogether. Culling to reduce the population size of large wild mammals has been applied to both native (e.g. deer species) and non-native species (e.g. feral hogs) (Massei et al. 2011, McCann et al. 2016, Mysterud et al. 2019, Portelli and Carlile 2020). Culling methods for large mammals include trapping and euthanizing animals, increased hunting efforts (e.g. firearms or archery by the public) through higher quotas and special permits (e.g. sharpshooting by professionals in (sub)urban areas) (Doerr et al. 2001). Reducing a white-tailed deer population by 46% in Bloomington (Minnesota) was associated with a 30% reduction in deer-vehicle collisions in the same area (Doerr et al. 2001). In New Jersey, three cities reduced urban deer populations in an effort to reduce collisions. The average deer population was reduced by 67% and this was associated with a 67% reduction in collisions with deer (DeNicola and Williams 2008). In the 2,200 ha community of Sea Pines on Hilton Head Island, sharpshooters reduced the population by approximately 50% and reduced collisions with deer by 80% (Warren, 2011). The Hemlock Farms Community Association is a >4,500-acre community located in Pike County, Pennsylvania. The deer population was reduced by 84% and this was associated by a 94% reduction in collisions with deer (D'Angelo et al. 2012). Three townships in New Jersey reduced deer populations by 52% on average and then collisions with deer decreased by 71% (Williams et al. 2013). The removal of animals is more effective in reducing populations size than sterilization programs because survival contributes more to population growth in deer populations than fecundity (Grund 2011). Nonetheless, culling must be carefully evaluated, including for ethical, economic, social and ecological aspects (Warren 2011).

Besides active culling by people, large wild ungulate population size may also be reduced through the reintroduction of predators. A few years after bobcats were restored onto Cumberland Island, deer herd abundance on the island decreased by about 50% and age- and sex-specific bodyweights of deer increased significantly. The growth rate of the deer population was reduced because bobcats were targeting the fawns (Warren 2011). Deer population models showed that cougars could reduce deer densities and deer-vehicle collisions by 22% in Eastern United States, preventing over 21,000 human injuries and 155 fatalities within 30 years of re-establishment (Gilbert et al. 2017). Before-after-control-impact analyses showed that cougars reduced deer-vehicle collisions by 9% within 8 years of establishment (Gilbert et al. 2017).

Collision Reduction/Direct Road Mortality Reduction

Depending on the extent of deer population reduction and the size of the culling area, collisions with deer were reduced by 68.4% on average (range 30-94%).

Barrier Effect Reduction (=provision of safe crossing opportunities)

Culling animals does not reduce the barrier effect of transportation infrastructure and traffic. However, reduced deer density may result in increased movement from neighboring areas, including across roads.

Potential Undesirable Side Effects

Culling or mass killing is not always supported by the public (Warren 2011, Urbanek et al. 2015). In general, the public is more accepting of non-lethal methods (e.g. anti-fertility treatments) (Urbanek et al. 2015). However, culling may be less stressful compared to capturing and also potential relocation of animals (Williams et al. 2008). In addition, there are concerns about allowing for general hunting by the public vs. professional sharpshooters, and hunting method and associated success rate (e.g. firearm vs. bow and arrow) (Weckel and Rockwell 2013).

Costs of the Measure

The costs to administer a culling program depends on the extent of the operation. Culling can be done from ground, vehicle, or helicopter. Financial incentives to commercial hunters tend to be more cost-effective than funded culling (Nugent and Choqunot 2004). Replacement hunts, where a hunter can harvest more than one deer, are also cost-efficient in terms of deer harvested and can meet high population reduction goals (Hubbard and Nielsen, 2011). The effectiveness of these types of hunts depends on forest density and the experience of the hunters. Costs for controlled hunts ranged from \$117 to \$120/deer, depredation hunts using conservation officers and park rangers ranged from \$70 to \$121/deer, and using police officers as sharpshooters was about \$194/deer (Doerr et al. 2001, Hygnstrom et al. 2011). Raiho et al. (2015) estimated costs for culling at \$350 per white-tailed deer doe. However, culling costs can be offset by savings through fewer collisions and reducing vehicle repair costs (DeNicola and Williams 2008).

The costs for the removal of feral hogs through culling is more varied. Costs ranged from \$3,118/hog for the removal of 200 hogs, to \$283/hog for the removal of over 12,000 hogs, illustrating the benefits of scale. These costs associated with culling feral hogs included personnel, transportation, dogs, housing, traps, trapping support, firearms, exclusion fencing, administration, and miscellaneous supplies (McCann and Garcelon 2008).

References

D'Angelo, G.J., Wenner, W.L. & M.S. Keegan. 2012. White-tailed deer damage management in a forested high-density residential community. Pp. 277-281. In: R.M. Timm (Ed.). Proceedings of the 25th Vertebrate Pest Conference. University of California, Davis. California, USA.

DeNicola, A.J. & S.C. Williams. 2008. Sharpshooting suburban white-tailed deer reduces deer-vehicle collisions. Human-Wildlife Interactions 2(1): 10.

Doerr, M.L., J.B. McAninch & E.P. Wiggers. 2001. Comparison of four methods to reduce white-tailed deer abundance in an urban community. Wildlife Society Bulletin 29(4): 1105-1113.

Gilbert, S.L., K.J. Sivy, C.B. Pozzanghera, A. DuBour, K. Overduijn, M.M. Smith, J. Zhou, J.M. Little & L.R. Prugh. 2017. Socioeconomic benefits of large carnivore recolonization through reduced wildlifevehicle collisions. Conservation Letters 10(4): 431-439.

Grund, M.D. 2011. Survival analysis and computer simulations of lethal and contraceptive management strategies for urban deer. Human-Wildlife Interactions 5(1): 5. DOI: https://doi.org/10.26077/h5qc-r596

Hampton, J.O. & D.M. Forsyth. 2016. An assessment of animal welfare for the culling or peri-urban kangaroos. Wildlife Research 43: 261-266.

Hubbard, R.D. & C.K. Nielsen. 2011. Cost-benefit analysis of managed shotgun hunts for suburban white-tailed deer. Human-Wildlife Interactions 5(1): 13-22.

Hygnstrom, S.E., G.W. Garabrandt & K.C. Vercauteren. 2011. Fifteen years of urban deer management: the Fontenelle forest experience. Wildlife Society Bulletin 35(3): 126-136. DOI: 10.1002/wsb.56.

McCann, B.E. & D.K. Garcelon. 2008. Eradication of feral hogs from Pinnacles National Monument. Journal of Wildlife Management 72: 1287-1295.

McCann, B.E., W. Whitworth & R.A. Newman. 2016. Efficacy of non-lead ammunition for culling elk at Theodore Roosevelt National Park. Human—Wildlife Interactions 10(2): 11. DOI: https://doi.org/10.26077/8gma-q214

Mawson, P.R., J.O. Hampton & B. Dooley. 2016. Subsidized commercial harvesting for cost-effective wildlife management in urban areas: a case study with kangaroo sharpshooting. Wildlife Society Bulletin 40(2): 251-260. DOI: 10.1002/wsb.656.

Massei, G., S. Roy & R. Bunting. 2011. Too many hogs? A review of methods to mitigate impact by wild boar and feral hogs. Human-Wildlife Interactions 5(1): 79-99.

Muller, L.I., A.M. Hackworth, N.R. Giffen, J.W. Evans, J. Henning, G.J. Hickling & P. Allen. 2014. Spatial and temporal relationships between deer harvest and deer-vehicle collisions at Oak Ridge Reservation, Tennessee. Wildlife Society Bulletin 38(4): 812-820. DOI: 10.1002/wsb.446.

Mysterud, A., O. Strand & C.M. Rolandsen. 2019. Efficacy of recreational hunters and marksmen for host culling to combat chronic wasting disease in reindeer. Wildlife Society bulletin 43(4): 683-692.

Nugent, G. & D. Choquenot. 2004. Comparing cost-effectiveness of commercial harvesting, state-funded culling, and recreational deer hunting in New Zealand. Wildlife Society Bulletin 32(2): 481-492.

Portelli D. & N. Carlile. 2020. Preventing the extinction of the Lord Howe Woodhen (*Hypotaenidia sylvestris*) through predator eradication and population augmentation. Ornithological science 18(2): 169-175.

Serr, M.E., R.X. Valdez, K.S. Barnhill-Dilling, J. Godwin, T. Kuiken & M. Booker. 2020. Scenario analysis on the use of rodenticides and sex-biasing gene drives for the removal of invasive house mice on islands. Biological Invasions. https://doi.org/10.1007/s10530-019-02192-6

Urbanek, R.E., K.R. Allen, & C.K. Nielsen. 2011. Urban and suburban deer management by state wildlife-conservation agencies. Wildlife Society Bulletin 35(3): 310-315. DOI: 10.1002/wsb.37.

Urbanek, R.E., C.K. Nielsen, M.A. Davenport & B.D. Woodson. 2015. Perceived and desired outcomes of suburban deer management methods. The Journal of Wildlife Management 79(4): 647-661. DOI: 10.1002/jwmg.871

Warren, R.J. 2011. Deer overabundance in the USA: recent advances in population control. Animal Production Science 51: 259-266.

Weckel, M., R.F. Rockwell & A. Wincorn. 2011. The sustainability of controlled archery programs: the motivation and satisfaction of suburban hunters. Wildlife Society Bulletin 35(3): 330-337. DOI: 10.1002/wsb.57

Williams, S.C., A.J. DeNicola & I.M. Ortega. 2008. Behavior responses of white-tailed deer subjected to lethal management. Canadian Journal of Zoology 86(12): 1358-1366.

Williams, S.C., A.J. DeNicola, T. Almendinger & J. Maddock. 2013. Evaluation of organized hunting as a management technique for overabundant white-tailed deer in suburban landscapes. Wildlife Society Bulletin 37(1): 137-145. DOI: 10.1002/wsb.236.

Wildlife Relocation

Summary

Wildlife relocation involves the capture, transport, and release of animals to another location. Depending on the extent of deer population reduction and the size of the area, collisions with deer may be reduced by 68.4% on average (range 30-94%) (see previous section on wildlife culling). However, while seemingly more humane than culling (or killing), wildlife relocation is, in general, not recommended. Relocating animals does not reduce the barrier effect of transportation infrastructure and traffic.

Detailed Information

Brief Descriptive Narrative

Wildlife relocation involves the capture, transport, and release of animals to another location. It is typically considered for individual animals that are considered a danger or a nuisance to people (e.g. habituated bears) of for a species whose population size is considered "too high". This may be based on human-wildlife conflicts, or because the population size is higher than what is considered desirable for other reasons (e.g. above the carrying capacity of the habitat). However, the fate of the released animals on another location is often unknown, and there may be conflicts (e.g. territory, disease transmission) with the animals that are already present on the release location.

On Hilton Head Island, South Carolina, a white-tailed deer (*Odocoileus virginianus*) relocation experiment was conducted (Cromwell et al. 1999). The relocated deer experienced relatively high mortality from capture-related causes, and 50 percent of the relocated deer dispersed from their release site. For the relationship between deer population size (or reduction in population size) and collisions with vehicles see the section on wildlife culling. The effect of all population size reduction projects can be seriously diminished if it is an open population that allows the individuals from neighboring populations to fill the gaps or that allows the relocated individuals to return.

Collision Reduction/Direct Road Mortality Reduction

Depending on the extent of deer population reduction and the size of the area, collisions with deer may be reduced by 68.4% on average (range 30-94%) (see previous section on wildlife culling).

Barrier Effect Reduction (=provision of safe crossing opportunities)

Relocating animals does not reduce the barrier effect of transportation infrastructure and traffic. However, relocated animals may disperse from the release site, resulting in increased movements across roads at or near the release site.

Potential Undesirable Side Effects

With an open population or relocation over relatively short distances, individuals from neighboring populations may fill the gaps or a substantial portion of the relocated individuals may return to the original location, seriously limiting the effectiveness of this measure (Cromwell et al. 1999). In one study, 50 percent of the relocated deer did not remain in their release area (Cromwell et al. 1999). The effort will have to be repeated periodically as the deer population will grow back to the same levels (growth, immigration, including of individuals that were relocated) if the habitat conditions remain similar; it is not a one-time-only measure. Relocated individuals tend to experience a lower survival rate and increased human-induced mortality, including from the capturing effort (Cromwell et al. 1999). Relocation of deer can result in the spread of infectious diseases (Beringer et al. 2002). Relocated individuals may compete with individuals that are already present at the release site, or they may contribute to the growth and

overpopulation at the release site and the negative effects associated with overpopulation (Porter et al. 1999). The effort may not be favored or accepted by the public, especially in areas that have a high degree of ecological integrity ("hands-off" approach). Wildlife relocation is, in general, not recommended (Craven et al. 1998).

Costs of the Measure

The costs for relocation were estimated at \$387 per relocated deer (Beringer et al. 2002). Others estimated these costs at \$431 or \$400–2,931 per deer (DeNicola et al. 2000).

References

Beringer, J., L.P. Hansen, J.A. Demand, J. Sartwell, M. Wallendorf & R. Mange. 2002. Efficacy of translocation to control urban deer in Missouri: costs, efficiency, and outcome. Wildlife Society Bulletin 30(3): 767-774.

Craven, S., T. Barnes & G. Kania. 1998. Toward a professional position on the translocation of problem wildlife. Wildlife Society Bulletin 26(1): 171-177.

Cromwell, J.A., R.J. Warren & D.W. Henderson. 1999. Live-capture and small-scale relocation of urban deer on Hilton Head Island, South Carolina. Wildlife Society Bulletin 27(4): 1025–1031.

DeNicola, A.J., K.C. VerCauteren, P.D. Curtis & S.E. Hygnstrom. 2000. Managing white-tailed deer in suburban environments: A technical guide. A publication of the Cornell Cooperative Extension, The Wildlife Society–Wildlife Damage Management Working Group, and the Northeast Wildlife Damage Research and Outreach Cooperative.

Porter, W.F. & H.B. Underwood. 1999. Of elephants and blind men: deer management in the U.S. National Parks. Ecological Applications 9(1): 3-9.

Warren, R.J. 2011. Deer overabundance in the USA: recent advances in population control. Animal Production Science 51: 259-266.

Anti-fertility Treatment

Summary

Reducing deer population size can result in near proportional reduction in collisions with vehicles. Antifertility treatment does not reduce the barrier effect of roads and vehicles.

Detailed Information

Brief Descriptive Narrative

Anti-fertility treatments have been used to lower reproduction animal populations that were considered over-abundant. Examples of species that have been subject to the treatments include white-tailed deer and feral horses (Fagerstone et al. 2010, Massei and Cowan 2014, Ransom et al 2014). Most recent studies of anti-fertility treatment have focused on immune-contraceptive vaccines (especially PZP and GnRH vaccines), which can prevent ovulation, sperm production, or fertilization (Massei and Cowan 2014). These vaccines are typically administered through injection either by trapping animals and injecting them by hand, or by darting them remotely (Fagerstone et al. 2010, Warren 2011, Ransom et al. 2010, Ransom et al. 2014, Massei and Cowan 2014). Immuno-contraceptive vaccines can impede reproduction for multiple years with a single dose and are often pursued to control populations where lethal management (such as culling) is either illegal, impractical, or strongly opposed by one or more stakeholders (Fagerstone et al. 2010, Warren 2011, Massei and Cowan 2014, Raiho et al. 2015). Several recent reviews of anti-fertility treatments for wildlife and feral animal control have been conducted (Fagerstone et al. 2010, Warren 2011, Massei and Cowan 2014, Ransom et al 2014).

Ransom et al. (2014) reviewed 479 scientific papers on wildlife fertility control, and found that overall, anti-fertility treatment is best suited to maintain population densities rather than reduce them. Reduction of population growth is possible in small, and "closed" or isolated populations that have no influx (immigration) of individuals from other populations that can undo the effects of lower birth rates. Depending the degree in which the population is closed or open, 50-90% of the females must be treated to achieve a moderate reduction in population growth (Ransom et al. 2014). Several studies suggest that, in cases where a substantial reduction in population is necessary to reduce human-wildlife conflict, culling be used first to reduce population size, followed by anti-fertility treatment to maintain the desired population levels (Fagerstone et al. 2010, Ransom et al 2014, Massei and Cowan 2014, Raiho et al. 2015). Anti-fertility treatments in recent literature are primarily focused on immune-contraceptive vaccines generally administered via injection.

Collision Reduction/Direct Road Mortality Reduction

DeNicola and Williams (2008) suggest that reducing deer population size can result in near proportional reduction in collisions with vehicles. The literature on anti-fertility treatment suggests that it is better suited to maintain populations rather than reduce them. Reductions in population size are most likely to be realized in small, isolated populations, and, even then a majority of animals must be treated regularly for long periods of time, from 5-10 years (Ransom et al. 2014, Massei and Cowan 2014).

Barrier Effect Reduction

Anti-fertility treatment does not reduce the barrier effect of roads and vehicles.

Potential Undesirable Side Effects

Immuno-contraceptive vaccines can cause injection-site lesions in some animals, and can have numerous unintended consequences including: altering population demographics, social behavior, fitness, ecosystem interactions, and survival in a variety of ways depending on the species and type of vaccine used (Massei

et al. 2014, Ransom et al. 2010, Ransom et al. 2014). Ransom et al. 2014 suggests the need for research to expand the "birth-centric" theme of the existing literature to include more thoughtful methods that consider births, deaths, immigration, emigration, gene flow, and ecological interactions (Ransom et al. 2014).

Costs of the Measure

The most recent available numbers from Raiho et al. (2015) are that it costs \$750 per doe for contraceptive fertility control.

References

DeNicola, A.J. & S.C. Williams. 2008. Sharpshooting suburban white-tailed deer reduces deer-vehicle collisions. Human-Wildlife Conflicts 2(1): 28-33.

Fagerstone, K.A., L.A. Miller, G. Killian & C.A. Yoder. 2010. Review of issues concerning the use of reproductive inhibitors, with particular emphasis on resolving human-wildlife conflicts in North America. Integrative Zoology 5(1): 15-30.

Massei, G. & D. Cowan. 2014. Fertility control to mitigate human–wildlife conflicts: a review. Wildlife Research, 41(1): 1-21.

Raiho, A.M., M.B. Hooten, S. Bates & N.T. Hobbs. 2015. Forecasting the effects of fertility control on overabundant ungulates: white-tailed deer in the National Capital Region. PLoS One, 10(12), e0143122.

Ransom, J. I., B.S. Cade & N.T Hobbs. 2010. Influences of immunocontraception on time budgets, social behavior, and body condition in feral horses. Applied Animal Behaviour Science, 124(1-2): 51-60.

Ransom, J.I., J.G. Powers, N.T. Hobbs & D.L. Baker. 2014. Ecological feedbacks can reduce population-level efficacy of wildlife fertility control. Journal of Applied Ecology 51(1): 259-269.

Warren, R.J. 2011. Deer overabundance in the USA: recent advances in population control. Animal Production Science 51: 259-266.

Mitigation Measures Aimed at Separating Animals from the Road

Wildlife Barriers: Fences, Boulders, and Walls

Summary

Long fences (>3 mi (5 km) road length) typically result in >80% (average 84%) reduction in collisions with large mammals. Short fences (≤ 3 mi (≤5 km) road length) have lower (52.7%) and more variable (0-94%) effectiveness, probably because of fence-end effects. A well designed, constructed and maintained wildlife barrier is a near absolute barrier for the target species and potential other species, fragmenting their populations, and putting them at higher risk of local or regional extirpation. Therefore, as a rule, wildlife barriers should only be implemented in combination with wildlife crossing structures. Fences increase the wildlife use of structures and thereby help decrease the barrier effect further compared to wildlife crossing structures that are not associated with fences. Fences in combination with wildlife crossing structures can result in higher permeability of a highway than an unmitigated highway.

Detailed Information

Brief Descriptive Narrative

Wildlife barriers are designed to keep animals off the highway. Fences are the most frequently used barrier type, but in some cases walls or rows of boulders have been used. The type of barrier, the height of the barrier, fence material, posts, and potential fence overhang or fence dig barrier all depend on the target species' capability to jump, climb, dig, or push through obstacles. In most cases there are multiple target species that inform the design of a barrier. For example, it is not uncommon to also attach finer mesh fence for medium sized mammals or plastic sheets for reptiles or amphibians to a taller fence that is primarily designed for large ungulates. A well designed, constructed and maintained wildlife barrier is a near absolute barrier for the target species and potential other species, fragmenting their populations, and putting them at higher risk of local or regional extirpation. Therefore, as a rule, wildlife barriers should only be implemented in combination with wildlife crossing structures.

Wildlife barriers have two main objectives: 1) to keep animals off the highway, reduce collisions, improve human safety, and reduce unnatural mortality for wildlife, and 2) to guide animals to crossing structures that allow for safe daily, seasonal and dispersal movements between the areas on either side of a highway (Dodd et al. 2007a, Gagnon et al. 2010, Huijser et al. 2015, 2016a). Barriers for large mammals mostly consist of fences. Large ungulate fences are typically 8 ft (2.4 m) tall, have wooden posts and 6 x 9 inch (about 15x18 cm) openings in mesh wire fence material and vertical length of the mesh may be reduce closer to the bottom to exclude medium-sized mammals. Species that can climb or jump well such as black bear or mountain lions require taller fences (10-12 ft; 3.0-3.7 m) with metal poles, smaller mesh sizes (e.g. chain-link), and an overhang on top of the fence angled away from the road. The fence should be flush to the ground to prevent animals from crawling under the fence. Special attachments, rubber flaps or chains attached to the main fence may be required at stream crossings (Kruidering et al. 2005). If the target species are able to dig, a buried fence or "apron" may have to be attached to the main fence and dug into the soil, angling away (45°) from the road (Clevenger and Huijser 2011). The buried fence may consist of a 4-5 ft (1.0-1.2 m) wide galvanized chain-link fence that is attached to the bottom of the actual fence. The buried fence should extend approximately 3.5 ft (1.1 m) under the ground (Clevenger and Huijser 2011). Electric fencing for large ungulates can be lower than mesh wire fences; e.g. about 7 ft (2.1 m) (Leblond et al. 2007, Phillips et al. 2011, Clevenger and Huijser

Opaque fencing is also sometimes thought to be more effective than woven wire mesh fencing allowing for reduced fence height. However, if animals are not naïve and know what may be on the other side of an

opaque fence, there may not be any measurable benefit from opaque fencing compared to woven wire mesh fencing, suggesting that fence height for ungulates would still have to be about 8 ft (2.4 m), even if the ungulates cannot see through the fence (Stull et al. 2011).

Fence height may have to be adjusted if the fence is positioned on a slope. For example, fence height may be measured about 3.3 ft (1 m) from the fence on the "safe side" of the fence (Kruidering et al. 2005). Note that swaths of large boulders (>30 inches (>0.75 cm) in diameter) have been used as an alternative to wildlife fencing for elk in Arizona, but the use of large rocks as a barrier should be considered experimental (Dodd et al. 2007b). In road sections where landscape aesthetics and an unobstructed view of the landscape from the road are important, wildlife fences may not be desirable. In such situations, consider barrier walls integrated into the roadbed instead.

Collision Reduction/Direct Road Mortality Reduction

Long fences (>3 mi (5 km) road length) typically result in >80% (average 84%) reduction in collisions with large mammals (Huijser et al. 2016a). Short fences (\leq 3 mi (\leq 5 km) road length) have lower (52.7%) and more variable (0-94%) effectiveness, probably because of fence-end effects (Huijser et al. 2016a).

Barrier Effect Reduction (=provision of safe crossing opportunities)

Fences, as a stand-alone measure, do not reduce the barrier effect of transportation infrastructure. A well designed, constructed and maintained wildlife barrier is a near absolute barrier for the target species and potential other species, fragmenting their populations, and putting them at higher risk of local or regional extirpation (Jaeger and Fahrig 2004). Therefore, as a rule, wildlife barriers should only be implemented in combination with wildlife crossing structures. However, fences can help reduce the barrier effect of highways if they are combined with wildlife crossing structures (see separate section). Fences can help guide animals to crossing structures that allow for safe daily, seasonal or dispersal movements between the areas on either side of a highway (Dodd et al. 2007a, Gagnon et al. 2010, Huijser et al. 2015, 2016). Fences increase the wildlife use of structures and thereby help decrease the barrier effect further compared to wildlife crossing structures that are not associated with fences (Dodd et al. 2007a, Gagnon et al. 2010). Fences in combination with wildlife crossing structures can result in higher permeability of a highway than an unmitigated highway (Huijser et al. 2016b).

Potential Undesirable Side Effects

A well designed, constructed and maintained wildlife barrier is a near absolute barrier for the target species and potential other species, fragmenting their populations, and putting them at higher risk of local or regional extirpation. Therefore, as a rule, wildlife barriers should only be implemented in combination with wildlife crossing structures. Furthermore, wildlife may be injured or killed in fences, e.g. through entanglement or low flying birds (especially grouse species) (e.g. Baines & Summers 1997, Dobson 2001). Careful design, oversight during construction, and fence maintenance is essential. Fences should have a tight connection to crossing structures or wingwalls associated with crossing structures, leaving no gaps for animals to access the fenced road corridor or places where they may get trapped between a fence and a wingwall. Access roads, and fence-end placement and treatments should be directed at reducing a fence end run (high number of animals crossing the highway at a fence-end) and intrusions into the fenced road corridor. These treatments may consist of wildlife guards (similar to cattle guards), electrified mats, or conductive concrete. Wildlife guards are typically a substantial barrier to ungulates (though there is concern about ungulates getting injured when they do trey to cross), but not to species with paws (e.g. bears, canids, felids). Species with paws may require an electrified barrier. Despite these efforts, some animals will end up in the fenced road corridor. While wildlife jump-outs or escape ramps are often used to allow animals to jump to the safe side of the fence, their design (height and other features) may need to be improved upon, especially when there are different species that have different jumping and climbing ability (Huijser et al. 2015).

Costs of the Measure

The costs for 2.4 m (8 ft) high wildlife fencing along US Highway 93 on the Flathead Reservation in Montana varied depending on the road section concerned: US\$26, US\$38, US\$41 per m in 2006 (material and installation combined) (Personal communication Pat Basting, Montana Department of Transportation; review in Huijser et al. 2009). A finer mesh fence was dug into the soil and attached to the wildlife fence for some fence sections at an additional cost of US\$12 per m (Personal communication Pat Basting, Montana Department of Transportation; review in Huijser et al. 2009). In the Canadian National Parks in the Rocky Mountains, the costs for fences with wooden posts, including design and oversight during construction, varied between US\$ 68.2/m (no apron) – US \$ 88.0/m (with apron) (Personal communication Terry McGuire, McGuire Consulting) (in 2019 US\$). With steel posts the costs varied between US\$ 71.0/m (no apron) – US \$ 96.8/m (with apron) (Personal communication Terry McGuire, McGuire Consulting) (in 2019 US\$).

References

Baines, D. & R.W. Summers. 1997. Assessment of bird collisions with deer fences in Scottish Forests. Journal of Applied Ecology 34(4): 941-948.

Clevenger, A.P. & M.P. Huijser. 2011. Wildlife crossing structure handbook. Design and evaluation in North America. Department of Transportation, Federal Highway Administration, Washington D.C., USA.

Dobson, J.D. 2001. Marking fences to reduce bird collisions in woodlands. Scottish Forestry 55(3): 168-169.

Dodd, N.L., J.W. Gagnon, S. Boe, R.E. Schweinsburg. 2007a. Role of fencing in promoting wildlife underpass use and highway permeability. In: Irwin, C.L., D. Nelson & K.P. McDermott, K.P. (Eds.), Proceedings of the 2007 International Conference on Ecology and Transportation. Center for Transportation and the Environment, North Carolina State University, Raleigh, North Carolina, USA, pp. 475-487.

Dodd, N.L., J.W. Gagnon, S. Boe, A. Manzo & R.E. Schweinsburg. 2007b. Evaluation of measures to minimize wildlife-vehicle collisions and maintain wildlife permeability across highways—State Route 260, Arizona, USA. Final report 540 (2002–2006). Arizona Transportation Research Center, Arizona Department of Transportation, Phoenix, Arizona, USA.

Gagnon, J.W., N.L. Dodd, S.C. Sprague, K. Ogren, R.E. Schweinsburg. 2010. Preacher Canyon wildlife fence and crosswalk enhancement project evaluation. State Route 260. Final Report — Project JPA 04-088. Arizona Game and Fish Department, Phoenix, Arizona, USA.

<u>Huijser, M.P.</u>, J.W. Duffield, A.P. Clevenger, R.J. Ament & P.T. McGowen. 2009. Cost–benefit analyses of mitigation measures aimed at reducing collisions with large ungulates in the United States and Canada; a decision support tool. Ecology and Society 14(2): 15. [online] URL: http://www.ecologyandsociety.org/viewissue.php?sf=41

Huijser, M.P., A.V. Kociolek, T.D.H. Allen, P. McGowen, P.C. Cramer & M. Venner. 2015. Construction guidelines for wildlife fencing and associated escape and lateral access control measures. NCHRP Project 25-25, Task 84, National Cooperative Highway Research Program, Transportation Research Board of the National Academies, Washington D.C., USA.

Huijser, M.P., E.R. Fairbank, W. Camel-Means, J. Graham, V. Watson, P. Basting & D. Becker. 2016a. Effectiveness of short sections of wildlife fencing and crossing structures along highways in reducing wildlife-vehicle collisions and providing safe crossing opportunities for large mammals. Biological Conservation 197: 61-68.

Huijser, M.P., W. Camel-Means, E.R. Fairbank, J.P. Purdum, T.D.H. Allen, A.R. Hardy, J. Graham, J.S. Begley, P. Basting & D. Becker. 2016b. US 93 North post-construction wildlife-vehicle collision and wildlife crossing monitoring on the Flathead Indian Reservation between Evaro and Polson, Montana. FHWA/MT-16-009/8208. Western Transportation Institute – Montana State University, Bozeman, Montana, USA.

Jaeger, J.A.G. & L. Fahrig. 2004. Effects of Road Fencing on Population Persistence. Conservation Biology 18(6): 1651-1657.

Kruidering, A.M., G. Veenbaas, R. Kleijberg, G. Koot, Y. Rosloot & E. van Jaarsveld. 2005. Leidraad faunavoorzieningen bij wegen. Rijkswaterstaat, Dienst Weg-en Waterbouwkunde, Delft, The Netherlands.

Leblond, M., C. Dussault, J.-P. Ouellet, M. Poulin, R. Courtois & J. Fortin. 2007. Electric fencing as a measure to reduce moose–vehicle collisions. Journal of Wildlife Management 71(5): 1695-1703.

Phillips, G.E., M.J. Lavelle, J.W. Fischer, J.J. White, S.J. Wells & K.C. VerCauteren. 2011. A novel bipolar electric fence for excluding white-tailed deer from stored livestock feed. Journal of Animal Science 90(11): 4090-4097. DOI: 10.2527/jas2011-4619

Stull, D.W., W.D. Gulsby, J.A. Martin, G.J. D'Angelo, G.R. Gallagher, D.A. Osborn, R.J. Warren & K.V. Miller. 2011. Comparison of fencing designs for excluding deer from roadways. Human-Wildlife Interactions 5(1): 47-57.

Underpass or Overpass Structures

Summary

While wildlife crossing structures in combination with wildlife fences can substantially reduce collisions with large wild mammals, crossing structures as a stand-alone measure do not necessarily reduce collisions. Wildlife crossing structures can receive relatively high use by large wild mammals, regardless of whether the structures are connected to fences. Nonetheless, structures that are connected to fences tend to have increased use by wildlife. Wildlife crossing structures in combination with wildlife fences can maintain or improve habitat connectivity for large mammals.

Detailed Information

Brief Descriptive Narrative

The term *wildlife crossing structure* describes a variety of structures that are designed or retrofitted to provide safe passage for wildlife above or below a highway (Clevenger and Huijser 2011). Although wildlife crossing structures are not standardized designs, they can be categorized as two major types; underpasses (which allow animals to pass under the road) and overpasses (which allow wildlife to pass over the road). Crossing structures are often used in combination with fencing to as fences help guide wildlife towards the structures. Wildlife underpasses range from very large structures to the small and obscure, hardly noticeable to drivers. Wildlife overpasses are some of the largest crossing structures. They extend habitat over highways and are considered to be the most effective means of re-connecting habitat over roadways.

The main objective of wildlife underpasses and overpasses is to connect wildlife populations or entire ecosystems and allow ecosystem processes to continue over or under a road. However, wildlife use of crossing structures increases when they are connected to wildlife fences. If sufficient structures are in place for the target species, and if they are at the correct locations, of the right type and dimensions, they can also help reduce collisions as animals are less likely to breach the fence to get to the other side of the road.

Both underpasses and overpasses can be used by a variety of wildlife species to cross roadways. How well underpasses and overpasses perform in providing connectivity for wildlife, and in reducing collisions with vehicles is largely dependent on wildlife fencing. These fences need to be impermeable to the target species, keeping animals off roads and funneling them to the crossing structures. Fencing may be continuous running long distances along highways (Clevenger and Barrueto 2014) or partial fencing that consists of disjunct fenced segments of highway with numerous fence ends (Gagnon et al. 2011, Huijser et al. 2016a, b). The use of wildlife fencing in combination with wildlife crossing structures can increase the use of underpasses by elk (*Cervus elaphus*) and deer (*Odocoileus* sp.) (Dodd et al. 2007, Sawyer et al. 2012). For wildlife crossing structures in combination with partial fencing to reduce collisions by at least 80%, road needs to be fenced over a minimum of 5000 m (3 mi) (Huijser et al. 2016a). Wildlife fences are reviewed in more detail elsewhere in this report.

The location, type, and dimensions of wildlife crossing structures must be carefully planned with regard to the species and surrounding landscape. For example, large carnivores, elk and moose (*Alces alces*) tend to use wildlife overpasses to a greater extent than wildlife underpasses, while black bears and mountain lions use underpasses more frequently than overpasses (Clevenger and Waltho 2005, Clevenger and Barrueto 2014, Huijser et al. 2016b). In addition, different species use different habitats, influencing their movements and where they want to cross the road. Apart from habitat, other factors should be considered such as the vegetation and amount of cover adjacent to the crossing structure, amount of mixed use with humans and the level of their disturbance (e.g., motorized or non-motorized recreation). When assessing the performance of wildlife crossing structures in passing animals, it is important to allow for an adaptation period as wildlife use increases with the age of the structure (Gagnon et al. 2011, Clevenger et al. 2009).

Time allows wildlife to learn about the location of the structures and that it is safe to use them on a regular basis.

Collision Reduction/Direct Road Mortality Reduction

Wildlife crossing structures in combination with wildlife fences have a proven track record for reducing collisions with large wild mammals. Crossing structures and fences on the Trans-Canada Highway in Banff National Park reduced collisions involving all large mammals by >80% and ungulates >94% based on a comparison of a two-year pre-construction with a two-year post-construction analysis (Clevenger et al. 2001). A retrofit fencing project linking three existing crossing structures on Arizona SR 260 reduced elk-vehicle collisions by 98% over 6 years (Dodd et al. 2007). Seven small underpasses and fencing on US 30 in Wyoming reduced mule deer-vehicle collisions by 81% in the 3 years after their installation (Sawyer et al. 2012). However, wildlife crossing structures as a stand-alone measure do not necessarily reduce collisions with large wild mammals (Rytwinski et al. 2016).

With 1-2 million large wild animals killed by cars every year; this mortality can significantly impact wildlife populations and threaten long-term population persistence, especially for threatened and endangered species (Huijser et al. 2007). Highways are the leading cause of mortality for some wideranging mammals (Maehr et al. 1991, Brandenburg 1996). By physically separating wildlife from traffic, crossing structures protect individual animals from death or injury (Forman et al. 2003).

Barrier Effect Reduction (=provision of safe crossing opportunities)

Wildlife crossing structures have a proven track record *for promoting safe passage* across highways in North America and elsewhere. More than 15,000 crossings by 16 species of animals were recorded at six underpasses along State Route (SR) 260 in Arizona over a seven-year period (Dodd et al. 2007). More than 49,000 crossings by mule deer were recorded at seven large culvert underpasses along US 30 in Wyoming in the first three years (Sawyer et al. 2012). More than 4,300 desert bighorn sheep crossed three overpasses on US 93 in Arizona in just over two years (Arizona Game and Fish Department 2015). More than 150,000 crossings by 11 species of large mammals were detected between 1996-2014 at over two dozen crossing structures on the Trans-Canada Highway in Banff National Park, Alberta (Clevenger and Barrueto 2014).

Highways can act as barriers that can isolate wildlife populations and alter gene flow and diversity (Riley et al. 2006). A system of wildlife crossing structures can allow individual animals to disperse, colonize or re-colonize other areas, and mate with individuals in other populations. Grizzly bear populations across western Canada and the northern U.S. have been documented as being genetically isolated by highways (Proctor et al. 2005). Recent research provided compelling evidence that wildlife crossing structures maintain genetically viable populations of black and grizzly bears that otherwise would be isolated by a high-volume highway (Sawaya et al. 2014).

The US Highway 93 North (US 93 North) reconstruction project on the Flathead Indian Reservation in northwest included the installation of wildlife crossing structures at 39 locations and approximately 8.71 miles (14.01 km) of road with wildlife exclusion fences on both sides. After reconstruction, 29 crossing structures were monitored with wildlife cameras to record wildlife use (Huijser et al. 2016b). Deer highway crossings (white-tailed deer and mule deer combined) either remained similar or increased after highway reconstruction. Black bear highway crossings remained similar after highway reconstruction. Since there was no indication of an increase in deer population size after reconstruction compared to preconstruction, the researchers conclude that the highway reconstruction and the associated mitigation measures did not reduce habitat connectivity for deer. Instead, when the learning curve is considered, habitat connectivity for deer across the highway increased in the mitigated road sections. The researchers did not have data on potential changes in black bear population size before and after highway reconstruction. Assuming there were no substantial changes in the black bear population size, habitat connectivity for black bear across the highway was at least similar before and after reconstruction in the mitigated road sections. This suggests

that, even though wildlife could no longer cross the highway anywhere, the mitigation measures maintained or improved habitat connectivity for deer and black bear.

Potential Undesirable Side Effects

Wildlife underpasses and overpasses are occasionally believed to be harmful to wildlife because of waiting predators (Hunt et al. 1987). However, this prey-trap theory was not confirmed in two separate studies, a literature review of the potential side effects of crossing structures as prey traps (Little et al. 2002) and using long term field data on predator-prey interactions (Ford and Clevenger 2010).

Costs of the Measure

As the rates of collisions with large wild mammals have increased over the past two decades, agencies are increasingly seeking to mitigate highways in more cost-effective ways. Wildlife crossing structures in combination with wildlife fences reduce collisions, thus effectively reducing the costs to society, e.g., human fatalities, human injuries, property damage, loss of hunting revenue, etc. (Conover et al. 1995, Huijser et al. 2009). These estimated annual benefits from reduced wildlife-vehicle collisions have exceeded \$200,000/mile (Dodd et al. 2012).

The cost of a wildlife underpass or overpass varies greatly, even within the United States. Highway configuration (size, dimensions) obviously will affect the cost of crossing structures. But if configuration was controlled for, factors such as the terrain at the site, proximity to construction materials and disposal, local or regional economic status (high market or low market value for services and supplies) and cost of prime materials (e.g., steel) all influence final cost.

The cost of the mitigation measures is based on a review of the literature and interviews with researchers, manufacturers, and transportation agency personnel. The following are costs for the most standard crossing structures types across a 4-lane highway. The smallest underpass is a prefabricated concrete box culvert (2.6 x 2.8 m) and generally costs \$US 600,000. Elliptical multi-plate steel culverts (4 x 7 m) are roughly 1 million dollars. Large open span bridge underpasses (3 x 12 m) generally cost \$2 million. The most recently constructed 50-m wide wildlife overpasses cost approximately \$6 million.

References

Arizona Game and Fish Department. 2015. Evaluation of bighorn sheep overpass effectiveness long term monitoring, US Highway 93. April 2015. Report prepared for Arizona Department of Transportation Phoenix, Arizona, USA.

Brandenburg, D.M. 1996. Effects of roads on behavior and survival of black bears in coastal North Carolina. MSc thesis, University of Tennessee, Knoxville, Tennessee, USA.

Clevenger, A.P. & M. Barrueto. 2014. Trans-Canada Highway Wildlife and Monitoring Research, Final Report. Part B: Research. Report to Parks Canada Agency, Radium Hot Springs, British Columbia, Canada.

<u>Clevenger, A.P.</u> & M.P. Huijser. 2011. Wildlife crossing structure handbook. Design and evaluation in North America. Department of Transportation, Federal Highway Administration, Washington D.C., USA.

Clevenger, A.P. & N. Waltho. 2005. Performance indices to identify attributes of highway crossing structures facilitating movement of large mammals. Biological Conservation 121: 453-464.

Clevenger, A.P., B. Chruszcz & K. Gunson 2001. Highway mitigation fencing reduces wildlife-vehicle collisions. Wildlife Society Bulletin 29: 646-653.

Clevenger, A.P., A.T. Ford & M.A. Sawaya. 2009. Banff wildlife crossings project: Integrating science and education in restoring population connectivity across transportation corridors. Final report to Parks Canada Agency, Radium Hot Springs, British Columbia, Canada. 165 pp.

Conover, M.R., W.C. Pitt, K.K. Kessler, T.J. DuBow & W.A. Sanborn. 1995. Review of human injuries, illnesses and economic losses caused by wildlife in the U.S. Wildlife Society Bulletin 23: 407-414.

Dodd, N., J. Gagnon, S. Boe & R. Schweinsburg. 2007. Assessment of elk highway permeability by using global positioning system telemetry. Journal of Wildlife Management 71: 1107-1117.

Dodd, N.L., J.W. Gagnon, S. Boe, K. Ogren & R.E. Shweinshurg. 2012. Wildlife-vehicle collision mitigation for safer wildlife movement across highways: State Route 260. Final Report, FHWA-AZ-12-603. Research Center, Arizona Department of Transportation, Phoenix, Arizona, USA.

Ford, A.T. & A.P. Clevenger. 2010. Validity of the prey trap hypothesis for carnivore-ungulate interactions at wildlife crossing structures. Conservation Biology 24: 1679-1685.

Forman, R.T.T., D. Sperling, J. Bissonette, A.P. Clevenger, C. Cutshall, V. Dale, L. Fahrig, R. France, C. Goldman, K. Heanue, J. Jones, F. Swanson, T. Turrentine & T. Winter. 2003. Road ecology: Science and solutions. Island Press, Washington, D.C., USA.

Gagnon, J.W., N.L. Dodd, K.S. Ogren & R.E. Schweinsburg. 2011. Factors associated with use of wildlife underpasses and importance of long-term monitoring. Journal of Wildlife Management 75: 1477-1487.

Huijser, M.P., J. Fuller, M.E. Wagner, A. Hardy & A.P. Clevenger. 2007. Animal-vehicle collision data collection: a synthesis of highway practice. National Cooperative Highway Research Program Synthesis 370. Transportation Research Board, Washington, D.C., USA.

Huijser, M.P, J. W. Duffield, A.P. Clevenger, R.J. Ament & P.T. McGowen. 2009. Cost-benefit analyses of mitigation measures aimed at reducing collisions with large ungulates in North America; a decision support tool. Ecology and Society 14(2): 15.

Huijser, M.P., E.R. Fairbank, W. Camel-Means, J. Graham, V. Watson, P. Basting & D. Becker. 2016a. Effectiveness of short sections of wildlife fencing and crossing structures along highways in reducing wildlife-vehicle collisions and providing safe crossing opportunities for large mammals. Biological Conservation 197: 61-68.

<u>Huijser</u>, M.P., W. Camel-Means, E.R. Fairbank, J.P. Purdum, T.D.H. Allen, A.R. Hardy, J. Graham, J.S. Begley, P. Basting & D. Becker. 2016. US 93 North post-construction wildlife-vehicle collision and wildlife crossing monitoring on the Flathead Indian Reservation between Evaro and Polson, Montana. FHWA/MT-16-009/8208. Western Transportation Institute – Montana State University, Bozeman, Montana, USA.

Hunt, A., H.J. Dickens & R.J. Whelan. 1987. Movement of mammals through tunnels under railway lines. Australian Zoologist 24: 89-93.

Little, S.J., R.G. Harcourt & A.P. Clevenger. 2002. Do wildlife passages act as prey-traps? Biological Conservation 107: 135-145.

Maehr, D.S., E.D. Land & M.E. Roelke. 1991. Mortality patterns of panthers in southwest Florida. Proceedings of the Annual Conference of Southeast Game and Fish and Wildlife Agencies 45: 201-207.

Proctor, M., B. McLellan, C. Strobeck & R. Barclay. 2005. Genetic analysis reveals demographic fragmentation of grizzly bears yielding vulnerably small populations. Proceedings of the Royal Society B 272: 2409-2416.

Riley, S.P.D., J.P. Pollinger, R.M. Sauvajot, E.C. York, C. Bromley. T.K. Fuller. & R.K. Wayne. 2006. A southern California freeway is a physical and social barrier to gene flow in carnivores. Molecular Ecology 15: 1733-41.

Rytwinski T., K. Soanes, J.A.G. Jaeger, L. Fahrig, C.S. Findlay, J. Houlahan, R. van der Ree & E.A. van der Grift. 2016. How effective is road mitigation at reducing road-kill? A meta-analysis. PLoS ONE 11(11): e0166941. doi:10.1371/journal.pone.0166941

Sawaya, M., S. Kalinowski & A.P. Clevenger. 2014. Genetic connectivity for two bear species at wildlife crossing structures in Banff National Park. Proceedings of the Royal Society (B) 281(1780): 20131705.

Sawyer, H., C. Lebeau & T. Hart. 2012. Mitigating roadway impacts to migratory mule deer-A case study with underpasses and continuous fencing. Wildlife Society Bulletin 36: 492-498.

Summary of Mitigation Measures

The effectiveness of reducing collisions with large animals and reducing the barrier effect of the roads to wildlife movement for each of the mitigation measures that have been reviewed are summarized in Table 2. Color coding indicates how each effective each mitigation measure is in reducing collisions and increasing permeability for large wild animals. Question marks indicate the published and unpublished literature does not have any information on the measure's effectiveness.

If reducing collisions with large wild mammals is the only objective, the most effective measures include roadside animal detection systems, wildlife culling, wildlife relocation, anti-fertility treatments, wildlife barriers (fences), and wildlife fences in combination with wildlife crossing structures (Table 1). If the objectives include both reducing collisions with large wild mammals and maintaining or improving connectivity for large wild mammals, then there is only one approach that is highly effective: wildlife barriers (fences) in combination with wildlife crossing structures.

Table 1. Summary Table of Mitigation Measure Effectiveness in Reducing Collisions with Large Mammals and Reducing the Barrier Effect of Roads. Legend: Red = effectiveness is unknown, not existent or negligible (<25%); Orange = effectiveness is moderate or potentially moderate (orange) (25-80%); Green = effectiveness is likely high or substantial (>80%), at least under some circumstances.

Measure	Effectiveness in reducing collisions with large mammals	Effectiveness in reducing the barrier effect of roads and traffic for large mammals			
Mitigation measures aimed at influencing driver behavior					
Public information and education	Unknown-None	None			
Standard wildlife warning signs	None	None			
Large and other nonstandard wildlife	None	No. 10			
warning signs (VMS)	None	None			
Seasonal wildlife warning signs	9-50%	None			
Roadside animal detection systems (RADS)	33-97%	None			
On-Board Vehicle Warning Systems	Unknown, but has potential	None			
Increase visibility: roadway lighting	57-68%	None. May increase barrier effect for some species			
Increase visibility: vegetation removal/brushing	≤50%	None, May increase barrier effect for some species			
Increase visibility: wider road striping	Unknown	None			
Reduce traffic volume on road network	Unknown	Likely to reduce barrier effect			
Reduce speed by reducing posted speed limit	(Almost) none (for through roads, given their design speed)	None			
Reduce speed by reducing night-time posted speed limit	None	None			
Reduce speed with traffic calming measures	Unknown - 59%	Unknown			
Mitigation mea	sures aimed at influencing animal b	pehavior or population size			
Lines of visual or audio signals along roadside	None	None - Potential increase barrier effect			
Deer whistles installed on vehicles	None	None - Potential increase barrier effect			
Olfactory repellants	26-43% for certain species only	None - Potential increase barrier effect			
Hazing	Unknown	None - Potential increase barrier effect			
Wildlife crossing personnel	Unknown - Likely	None – Potential decrease barrier effect			
Deicing- alternatives to salt	Unknown	None			
Influence nutritional value of Right-of-Way vegetation	Unknown - ≤50%	None - Potential increase barrier effect			
Habitat alteration outside ROW, Intercept Feeding	Unknown	None - Potential increase barrier effect			
Vegetated median	Unknown	Unknown			
Wildlife culling	30-94%	None			
Wildlife relocation	30-94%	None			
Anti-fertility treatment	Reduction proportional to reduction in population size	None			
Mitigation	Mitigation measures that attempt to separate animals from the road				
Wildlife barriers (fencing/walls/boulders)	80-100% (83% on average)	None. Fences alone make the road into more of a barrier than without fences			
Underpasses and overpasses	Not necessarily	Barrier effect can be substantially reduced			
Underpasses/overpasses and fencing	80-100% (83% on average)	Barrier effect can be substantially reduced			

CHAPTER 4

Highway Mitigation Focused on Livestock and Feral Large Animals

This chapter focusses on measures to reduce collisions with feral horses and donkeys, and free roaming large livestock species. For clarity, these two species groups are defined below.

Free roaming or "open range" livestock

For this project, free roaming livestock relates to horses and cattle only, and "livestock" is by definition "owned" by individuals or businesses (e.g. ranches). In most parts of the world, ownership of livestock comes with responsibility for the movements of the animals, and the damages or danger that may result from not restricting the movements of livestock (these are "fenced-in" areas) (e.g. Animals Act 1971, The National Agricultural Law Center 2010, 2018). In some other parts of the world, e.g. Brazil, road administrators are expected "provide safe travel, free and unimpeded" (Abra et al. 2019). This includes protecting the road users (the "customers") from animals on the road, both wildlife and livestock species. When crashes with animals occur, road administers are held legally responsible and must compensate the victims (Abra et. al. 2019). If the owner of the livestock is known, the road administrator can in turn sue the owner of the animal (Abra et al. 2019). However, for this report we do not discuss measures to reduce collisions with livestock in "fenced-in" areas as there it is the responsibility of a livestock owner to keep the animals off the highway. But in some western states in the United States, some areas are (still) "open range" where the movements of livestock or not, or not fully, controlled by fences, and livestock can also legally access lands that are not owned or leased by the livestock owner. In these areas, landowners who do not want livestock owned by others on their land, need to erect a fence to keep livestock owned by others out ("fenced-out" area). In some cases, paved roads cross open range land, and there may not be any livestock or right-of-way fences along such highways. This means that in such open range areas, livestock can also be "legally present" on the road surface. Depending on local laws and regulations related to livestock-vehicle collisions, the driver of the vehicle is required to compensate the owner of the livestock for the value of the animal that was hit, and the driver is also responsible for the vehicle repair costs, and for the impacts and costs related to potential human injuries and fatalities. While it is evident that the existence of "open range" livestock is fraught with legal, moral, and ethical issues, this report focuses on measures that may reduce the likelihood of collisions with open range livestock. This report also evaluates these measures for the impacts on the "open range" principle, i.e. the ability for open range livestock to "roam free", regardless of landownership.

Feral large mammals

For this project, feal large mammals relate to feral horses ("mustangs" or "wild horses") and donkeys ("burros") only. Feral large mammals are domesticated animal species rather than wild animal species. However, in contrast to livestock, feral large mammals are not "owned" by anyone, and they live in the wild. Feral species are often associated with damage to ecosystems. Examples of damage include overgrazing, erosion, competition with native species, and the spread of disease (Norris 2018). From a biological conservation perspective, eradication of feral species is often the preferred action. However, in the case of North American feral horses and feral donkeys, there is opposition to eradication, some populations are legally protected, feral horse and donkey populations continue to grow, and effective

population size management is generally either challenging or failing (Norris 2018, Scasta et al. 2018). Arguments against eradication are based on a variety of principles and ideas. These include the notion that feral horses are "ecological surrogates" for now extinct horse species in North America, that they represent "cultural heritage" from the perspective of both relatively recent, mostly European, colonizers and native Americans, that they are an icon for everything that is or should be "wild and free", that feral species should also be subject to animal welfare principles usually reserved for pets and livestock species, and that feral horses and burros can be important to a local or regional economy through tourism (e.g. Reed 2015, Philipps 2017). This report does not aim to argue for or against eradication of feral horses and donkeys. Instead, this report focuses on measures that may reduce the likelihood of collisions with these species, and how it may affect their ability to be "feral" and roam free in the wild.

Safety, and assisted and non-assisted connectivity

In the context of this report, one of the main objectives is to identify measures that reduce collisions with free roaming large livestock species and feral horses and donkeys, However, depending on one's perspective, allowing these species to cross the road "at will" - similar to measures designed for most wildlife species -, may or may not be desirable or may or may not be the sole responsibility of a transportation agency (see Table 2). For this report, "non-assisted" is defined as the movement of animals that does not require the presence and activities of people during road crossings. This can include "no measures at all"; i.e. there are no fences along the transportation corridor, and livestock or feral species can cross the road anywhere, anytime, should they choose to do so. It can also include gaps in the fences allowing livestock or feral species to cross at will at a select number of locations. This then requires additional measures at the fence gaps that encourage the animals to cross the road straight, and that discourage them from turning left or right and wandering in between the fenced sections of the road corridor (e.g. cattle guards or electrified barriers embedded in the travel lanes). In addition, warning signs for drivers are typically provided. "Non-assisted" connectivity measures can also include crossing structures (underpasses and overpasses) that physically separate livestock or feral species from traffic. In contrast, "assisted connectivity" requires the presence and actions of people when animals move from one side of the road to the other. These "controlled" movements are typically reserved for livestock whose movements are also controlled in other regards (not just around roads). Such "controlled movements" are usually rare for free roaming livestock for which controlled movements may be limited to branding, application of medication, transport between summer and winter areas, and transportation to buyers. "Controlled movements" are even less typical for feral horses and donkeys. Nonetheless, "controlled movements" do occur with some feral horses and donkeys; e.g. for anti-fertility treatment, or for the permanent removal of individuals from the free roaming population (e.g. death or life in captivity) (Garrott 2018, Hendrickson 2018, Kane 2018). "Assisted connectivity" may include people opening gates in livestock fences on either side of the road and controlling traffic while the animals are crossing the road or are present within the transportation corridor. However, despite traffic control measures, it is generally safer for people and animals to be physically separated through crossing structures under or over the highway. Note that if there are no livestock fences and gates present on the approaches, such crossing structures essentially provide "non-assisted connectivity". If there are livestock fences and closed gates present on the approaches, such crossing structures still provide only "assisted connectivity" for the animals.

Since the management of free roaming livestock has many legal, social, moral, and ethical aspects, the authors of this report suggest that stakeholders weigh the arguments for connectivity for roaming livestock and feral large mammals. If it is decided that connectivity is needed for these species, a choice needs to be made between assisted vs. non-assisted connectivity, and how they may apply to a local situation (Table 2).

Table 2. Arguments for or against "non-assisted connectivity" for free roaming livestock and large feral species. For the purpose of this report, "non-assisted connectivity" is defined as the movement of animals that does not require the presence and activities of people during road crossings. This can include at grade crossings, or underpasses or overpasses.

Non-assisted connectivity	Arguments related to free roaming livestock (cattle, horses)	Arguments related to feral horses and donkeys
Desirable	If a road cuts across a grazing unit, the management of the road should not infringe on "established" open range practices, and "non-assisted connectivity" is desirable.	If feral horses and donkeys are treated similar to "wildlife", then "non-assisted connectivity" across roads is desirable.
Not as important or undesirable	Depending on who "owns" the transportation corridor and what lands are included or excluded in grazing leases, the owner of the transportation corridor can simply "fence out" the corridor, and the livestock owner will then have to find an alternative for moving their livestock across the road corridor. However, landowners, land users, and transportation agencies usually work together to address potential connectivity needs for livestock. Potential connectivity measures can provide either "non-assisted connectivity" or "assisted connectivity". There is also an option to provide "no connectivity at all", which would essentially split one open range area into two open range areas, separated by a road.	If feral horses and donkeys are treated similar to "livestock", then non-assisted connectivity across roads is not as important or perhaps undesirable. Note that "no connectivity" may result in problems for the feral species if they need to access resources (e.g. food, water) on both sides of the road in order to survive. Consistent with being treated as "livestock", animal welfare principles may then apply. This could result in more intensive management and active caring for the animals in perpetuity (Scasta et al. 2018).

Characteristics of collisions with cattle, horses and donkeys

In the United States, collisions with large livestock species (cattle, horses) are less common (12.8% of all reported collisions with large animals) than collisions with deer (86.9%) or elk, moose, or bears (0.8%) (Conn et al. 2004). However, crashes with large livestock species more often result in human injuries and fatalities than crashes with large wild animal species (Huijser et al. 2008).

The findings for measures aimed at reducing collisions with large wild mammals (see previous chapter) tend to also apply to free roaming livestock, and feral horses and burros. After all, cattle, horses and donkeys are somewhat similar in body size and ecology to the most frequently hit large wild mammal species in North America (white-tailed deer, mule deer, elk, moose). These species are similar with regard to the following characteristics: they have relatively large body size, they are ungulates, and they are mostly grazers or browsers that are attracted to the same types of vegetation. Rather than repeating the information from the previous chapter, this chapter highlights the differences between measures aimed at reducing collisions with large wild mammals and those aimed at cattle, horses and donkeys.

Despite the similarities between the most frequently hit large wild mammal species and cattle, horses, and donkeys, there are also differences. Collisions with large livestock species may not be concentrated in the same area or same road sections as collisions with large wild mammals (Creech et al., 2019). Livestock species are usually most common in grasslands whereas wildlife species may be most numerous in or near protected or relatively undisturbed areas. Furthermore, livestock species are predominantly hit at dusk or early in the night, whereas collisions with large wild mammal species usually have two peaks; one around dusk and during the early evening, and one around dawn (Creech et al., 2019). Similar to collisions with large wildlife species, collisions with livestock are most common in the fall (September through November) (Creech et al., 2019).

References

Abra F.D., B.M. Granziera, M.P. Huijser, K.M.P.M.d.B. Ferraz, C.M. Haddad, R.M. Paolino. 2019. Pay or prevent? Human safety, costs to society and legal perspectives on animal-vehicle collisions in São Paulo state, Brazil. PLoSONE 14(4):e0215152. https://doi.org/10.1371/journal.pone.0215152

Animals Act. 1971. Animals act. Chapter 22.1971. https://www.legislation.gov.uk/ukpga/1971/22.

Conn, J.M., J.L. Annest & A. Dellinger. 2004. Nonfatal motor-vehicle animal crash-related injuries—United States, 2001–2002. Journal of Safety Research 35 (2004) 571-574.

Creech, T.G., E.R. Fairbank, A.P. Clevenger, A.R. Callahan & R.J. Ament. 2019. Differences in spatiotemporal patterns of vehicle collisions with wildlife and livestock. Environmental Management 64: 736-745. https://doi.org/10.1007/s00267-019-01221-3.

Garrott, R.A. 2018. Wild horse demography: implications for sustainable management within economic constraints. Human–Wildlife Interactions 12(1): 46-57.

Hendrickson, C. 2018. Managing healthy wild horses and burros on healthy rangelands: Tools and the tool box. Human–Wildlife Interactions 12(1): 143-147.

<u>Huijser, M.P.</u>, P. McGowen, J. Fuller, A. Hardy, A. Kociolek, A.P. Clevenger, D. Smith & R. Ament. 2008. Wildlife-vehicle collision reduction study. Report to Congress. U.S. Department of Transportation, Federal Highway Administration, Washington D.C., USA.

Kane, A.J. 2018. A review of contemporary contraceptives and sterilization techniques for feral horses. Human–Wildlife Interactions 12(1): 111–116.

National Agricultural Law Center. 2010. States' Fence Laws State of Montana. University of Arkansas, Division of Agriculture. https://nationalaglawcenter.org/wp-content/uploads/assets/fencelaw/montana.pdf

Norris, K.A. 2018. A review of contemporary U.S. wild horse and burro management policies relative to desired management outcomes. Human–Wildlife Interactions 12(1):18–30.

Philipps, D. 2017. Wild horse country: The history, myth, and future of the mustang. W.W. Norton & Company, New York, New York, USA.

Reed, C.M. 2015. Saving the Pryor Mountain mustang. A legacy of local and federal cooperation. University of Nevada Press. Reno & Las Vegas, Nevada, USA.

Scasta, J.D., J.D. Hennig & J.L. Beck. 2018. Framing contemporary U.S. wild horse and burro management processes in a dynamic ecological, sociological, and political environment. Human–Wildlife Interactions 12(1): 31-45.

The National Agricultural Law Center. 2018. States "Fence Law" Statutes. The National Agricultural Law Center, University of Arkansas, Fayetteville, Arkansas, USA. http://nationalaglawcenter.org/state-compilations/fence-laws/.

Mitigation Measures Aimed at Influencing Driver Behavior

Mitigation measures that aim to influence driver behavior are mostly similar for large domesticated species (cattle, horses and donkeys) and large wild mammals (mostly deer species; see previous chapter). Only roadside and vehicle-based animal detection and warning systems can reduce, or have the potential to substantially reduce, collisions with large livestock species. There is one potential mitigation measure that uniquely applies to livestock (reflective materials attached to the animals, see next section).

Reflective Materials for Domestic Livestock

Summary

Reflective materials attached to livestock (e.g. ear tags, neck collar) are aimed at increasing the visibility of the animals in the dark to drivers that have their vehicle headlights turned on. While no data are available on the effectiveness of reflective materials in reducing collisions with animals, high visibility reflective vests worn by bicyclists resulted in a 38-47% reduction in crashes. This measure seems most suitable for livestock, and less suitable for feral horses and burros. Attaching reflective materials to animals does not reduce the barrier effect of roads and traffic for the animals.

Detailed Information

Brief Descriptive Narrative

Attaching any materials to animals usually requires handling the animals. For that reason alone, this measure seems most suitable for livestock that is handled regularly. Free roaming livestock may be handled less frequently than livestock whose movements are more controlled, but there are likely multiple times per year where free roaming livestock is handled, and this is an opportunity to also attach reflective materials, e.g. ear tags or neck collars. Whereas fluorescent ("bright") materials are useful to reduce daylight crashes, retro-reflective ("illuminative") materials should be added to also increase visibility at night (Miller 2012). Bright and reflective bicycle jackets worn by bicyclists, resulted in a 55% reduction in collisions with motorized vehicles (Lahrmann et al. 2018). Corrected for response bias of the study participants, the effectiveness is likely between 38-47% (Larhrmann et al. 2018). Attaching reflective materials to livestock may have similar benefits, though the vehicle speed may be higher in a rural setting with livestock than in a setting where cyclists on the road are most frequent (likely (sub)urban settings). Retro-reflective collars were attached to domestic camels in Oman to increase their visibility on roads at night, but their effectiveness in reducing collisions is not known (Abu Abdo & Al-Ojaili 2015). Similarly, in Finland, the painting of domestic reindeer antlers with reflective paint, and putting reflective collars around their necks was attempted (Huuhtanen 2016). There was no study report on the effectiveness, but reindeer rubbed the paint off their antlers, and some animals would break off the collars, causing the study to be discontinued (Huuhtanen 2016, personal comm. Anna Ollila, Reindeer Herders Association, Finland 8/1/18). So far, there have been no quantitative studies that evaluated the effectiveness of reflective materials on animals in reducing collisions. However, it appears intuitive that increasing the visibility of the animals on or adjacent to roads, especially at night, has the potential to reduce the probability of collisions.

Collision Reduction/Direct Road Mortality Reduction

Unknown. However, high visibility reflective vests worn by bicyclists was resulted in a 38-47% reduction in crashes.

Barrier Effect Reduction (=provision of safe crossing opportunities)
Attaching reflective materials to animals does not reduce the barrier effect of roads and traffic.

Potential Undesirable Side Effects

Attaching high visibility reflective materials to livestock seems practical as the animals are handled regularly as it is, and they may already have ear tags or collars around their neck. Nonetheless, it is possible that the ear tags or collars, or the chemicals cause problems for the animals. It is less practical for feral horses and donkeys as they are handled less frequently, and the attached materials may be considered intrusive to the animals, and the materials may affect the perceived "wildness" of the animals by people who want to view, film or photograph the animals in their "wild state" (Leopold et al. 1963, Mech & Barber 2002, National Park System Advisory Board Science Committee 2012, Crowley 2015).

Costs of the Measure

- Ear tag: reflective ear tags for livestock, deer, elk (\$0.80 per pair).
- Reflective clothing tape: Yellow, with reflective stripe: 25 feet (1.5 inches wide), \$20.78/each
- Fluorescent Spray for Animal Coats: Reflective horse and pet spray, semi-transparent spray with light reflective properties, \$28.95/6.4 fluid ounces.
- Reflective Leg Bands: made for horses and potentially mules and other domestic and feral ungulates: \$6.99 per pair.
- Hoof Paint: Glittery hoof polish, 4 liquid ounces, \$17.95

References

Abu Abdo, A.M. & A.A. Al-Ojaili. 2015. Assessment of awareness of livestock-vehicle traffic accidents in Dhofar Region, Oman. International Journal of Applied Engineering Research 10(18): 38955-38959.

Crowley, K.R. 2015. A case for collars. Lodge Trail Media. https://lodgetrailmedia.wordpress.com/2015/02/05/a-case-for-collars/

Huuhtanen M. 2016. Glowing antlers failed, so Finns try app to save reindeer, Online at: https://phys.org/news/2016-06-reindeer-herders-finland-app-road.html

Lahrmann, H., T.K.O. Madsen, A.V. Olesen, J.C.O Madsen & T. Hels. 2018. The effect of a yellow bicycle jacket on cyclist accidents. Safety Science 108: 209-217.

Leopold, A.S., S.A. Cain, C.M. Cottam, I.N. Gabrielson & T.L. Kimball. 1963. Wildlife Management in the National Parks: The Leopold Report. https://www.nps.gov/parkhistory/online books/leopold/leopold.htm

Miller P. 2012. The use of conspicuity aids by cyclists and the risk of crashes involving other road users: a population-based case-control study. PhD thesis, University of Nottingham.

Mech, L.D. & S.M. Barber. 2002. A critique of wildlife radio-tracking and its use in National Parks. A report to the U.S. National Park Service. Biological Resources Division, U.S. Geological Survey, Northern Prairie Wildlife Research Center, Jamestown, North Dakota / Department of Fisheries, Wildlife, and Conservation Biology, University of Minnesota, St. Paul, Minnesota, USA.

National Park System Advisory Board Science Committee. 2012. Revisiting Leopold: Resource stewardship in the National Parks. https://www.nps.gov/calltoaction/PDF/LeopoldReport 2012.pdf

Mitigation Measures Aimed at Influencing Animal Behavior or Population Size

Mitigation measures that aim to influence animal behavior are mostly similar for large domesticated species (cattle, horses and donkeys) and large wild mammals (mostly deer species; see previous chapter). However, compared to wildlife species, it is relatively common for livestock to have "crossing personnel" that stops traffic while cattle or horses cross the road or while they travel within the road corridor to another pasture. But these assisted crossings are usually associated with livestock fences along the highway, which are the primary measure to reduce collisions with large livestock species. It is not typical however, to have "crossing personnel" for feral horses and donkeys as they are not usually actively moved between different grazing areas.

Measures aimed at reducing or stabilizing livestock population size usually relate to the removal of individuals to buyers elsewhere; the animals are either transported and slaughtered (a form of "culling") or transported to a different grazing area ("relocation"). Anti-fertility treatment makes little sense for livestock as it is in the economic interest of the owner to have livestock reproduce. For feral horses and donkeys culling, or even complete eradication from an area, is often the preferred action from the perspective of biological conservation. However, in the case of North American feral horses and feral donkeys, there is opposition to eradication, and some populations are legally protected (Norris 2018, Scasta et al. 2018). Instead, animals are often removed from the free roaming population and put into holding facilities permanently, or they may be adopted by private individuals (Hendrickson 2018). This effectively transfers the feral animals "back" into captivity, and that makes them then similar to livestock. The degree in which animals are removed from the free roaming population influences the probability of collisions (see previous chapter on wildlife, specifically the culling or removal of white-tailed deer). Antifertility drugs are also applied to feral horses, but while that can reduce population growth, and while it could potentially lead to smaller population sizes in the future, it does not result in an immediate reduction ion population size, and therefore there is no reduction in collisions with vehicles, at least not in the short term (Hendrickson 2018). In practice, it seems that a combination of the measures described above may be needed to substantially reduce feral horse and donkey populations and thereby the risk of collisions with vehicles (Hendrickson 2018).

References

Hendrickson, C. 2018. Managing healthy wild horses and burros on healthy rangelands: Tools and the tool box. Human–Wildlife Interactions 12(1): 143-147.

Norris, K.A. 2018. A review of contemporary U.S. wild horse and burro management policies relative to desired management outcomes. Human–Wildlife Interactions 12(1):18–30.

Scasta, J.D., J.D. Hennig & J.L. Beck. 2018. Framing contemporary U.S. wild horse and burro management processes in a dynamic ecological, sociological, and political environment. Human–Wildlife Interactions 12(1): 31-45.

Mitigation Measures Aimed at Separating Animals from the Road

Barriers: Fences, Boulders, and Walls

Barriers designed to keep animals off the highway should be designed for the target species. In this case the target species are cattle, horses, and donkeys. Characteristics of recommended fence designs for these species are summarized in table 3.

Table 3. Design characteristics of fences designed for cattle, horses and donkeys.

Design characteristic	Cattle	Horses	Donkeys
Fence type	Barbed wire (5-wire)/	Board, woven wire	Post and rail, electric ⁴
	woven wire/ smooth	with board at top,	
	high-tensile (8-wire)/	smooth high tensile	Note: Barbed wire is
	electric smooth high-	wire (4-5-wire) if it is	discouraged ⁵
	tensile (5-wire) ^{1,2}	made very visible,	
		electric smooth high-	
		tensile $(4-5-wire)^{1,2}$	
		Note: Barbed wire is	
		discouraged ¹	
Fence height	54" (137 cm) ^{1,3}	47-54" (119-137 cm) ²	
Fence visibility		Should be very visible,	
		e.g. through boards,	
		posts that are close	
		together, or ribbons	
		hanging from wires ¹	

¹ Buschermohle et al. (2001)

Right-of-way fences in areas with large mammals (presumably livestock) are typically barbed wire fences between 4-5 ft (122-152 cm) tall (TXDOT, 2020). This means that some standard right-of-way fences meet the minimum height requirements for large livestock species such as cattle and horses. This is not a coincidence as the fence type and other design characteristics are often agreed upon with landowners, based on the use of the land and the potential threats to the public on the highway. Nonetheless, care must be taken that fence type, fence height, and other design characteristics are appropriate for open range cattle and horses and feral horses and donkeys. Furthermore, fences designed for large domestic species can have unintended negative side effects of for wildlife species. This may include potential death and injuries, as well as the barrier effect that a livestock fence may represent for wildlife species (e.g. Rey et al. 2012, Jones et al. 2020).

Livestock fence designs that are less dangerous and more permeable to large wild ungulates do exist, and can be considered in areas where large wild mammals are also present (see e.g. Hanophy 2009, Paige 2012). Wildlife friendly livestock fences typically have smooth wires on the top and bottom, and a bottom wire that is higher above the ground (Hanophy 2009, Paige 2012). Along the "USA Parkway" between

² USDA (2010)

³ Lindquist (2017)

⁴ The Donkey Sanctuary (2020)

⁵ The Donkey Sanctuary (2015)

Clark and Silver Springs Nevada a 4-strand fence was constructed to keep feral horses of the highway (top and bottom wire are smooth, the two middle wires have barbs) (Personal Comment Nova Simpson NVDOT). Alternatively, a large wild mammal fence can be erected that would keep both large domestic species and large livestock species of the road (see previous chapter).

References

Buschermohle, M.J., J.B. Wills, W.W. Gill & C.D. Lane. 2001. Planning and building fences on the Farm. Pub. PB-1541. Tennessee Cooperative Extension Service, Institute of Agriculture, The University of Tennessee, Knoxville, Tennessee, USA.

Hanophy, W. 2009. Fencing with wildlife in mind. Colorado Division of Wildlife, Denver, Colorado, USA.

Jones, P.F., A.F. Jakes, D.R. Eaker & M. Hebblewhite. 2020. Annual pronghorn survival of a partially migratory population. The Journal of Wildlife Management 84(6): 1114-1126.

Lindquist. J. 2017. Livestock fencing basics. Michigan State University.

https://www.canr.msu.edu/uploads/236/92931/Fencing_systems_for_Livestock_Jerry_Lindquist_March_13_2017.pdf

Paige, C. 2012. A landowner's guide to wildlife friendly fences. Second Edition. Private Land Technical Assistance Program, Montana Fish, Wildlife & Parks, Helena, Montana, USA.

Rey, A., A.J. Novaro & M.L. Guichón. 2012. Guanaco (*Lama guanicoe*) mortality by entanglement in wire fences. Journal for nature conservation 20(5): 280-283.

Smith, D., R. King & B.L. Allen. 2020. Impacts of exclusion fencing on target and nontarget fauna: a global review. Biological Reviews 95: 1590-1606.

The Donkey Sanctuary. 2015. Donkey care handbook. 4th Edition. https://infonet-biovision.org/sites/default/files/pdf/donkey care handbook.pdf

The Donkey Sanctuary. 2020. Factsheet: Owners keeping donkeys on small pastures. https://www.thedonkeysanctuary.org.uk/sites/uk/files/2020-10/keeping-donkeys-on-small-pastures-factsheet.pdf

TXDOT. 2020. Roadway Design Manual. Texas Department of Transportation. http://onlinemanuals.txdot.gov/txdotmanuals/rdw/manual_notice.htm

USDA. 2010. Fence woven wire conservation practice job sheet. United States Department of Agriculture, Natural Resources Conservation Science.

Underpass or Overpass Structures

The design of crossing structures may be different for livestock compared to feral horses and donkeys. The fundamental difference is that livestock is owned, and that their movements can (or should be) controlled by people. This means that livestock may be able to pass through smaller structures ("stock underpasses") than feral horses or donkeys. Livestock can be guided, "pushed" or "otherwise encouraged" to pass through structures whereas feral species would generally have to pass based on free will. In addition, the approaches of livestock crossing structures can potentially be "gated". People would have to open the gates ("assisted connectivity") and they can "encourage" livestock to move through relatively small underpasses (limited with and height) or narrow overpasses (limited width). If crossing structures are designed for feral horses and donkeys, "non-assisted connectivity" would be more appropriate. This means that the structures would have to be in locations where feral animals are most likely to approach the road on their own, not too far apart, and that these structures would have to be large enough for feral horses and donkeys to readily use them based on free will, without direct assistance or "encouragement" by people. The design process of structures that are to provide "non-assisted" connectivity for feral horses and donkeys would be similar to that for wild animal species; the structures have to take the biology and ecology of the target species intro careful consideration.

Livestock underpasses for cattle tend to be box culverts. Dimensions for cattle have been reported as 23 ft (7 m) wide and 16.4 ft (5 m) high (Krawchuk et al. 2005) and 26.2 ft (8 m) wide and 9.8 ft (3 m) high (Huijser et al. 2016). Two underpasses for feral horses were constructed along the "USA Parkway" between Clark and Silver Springs Nevada (Xu & Tian 2019). These large box culverts (20 ft (6.1 m) wide, 13 ft (4 m) high, across 4 lanes with a median) were used by feral horses after they were "baited" with water in a water tank (KBR Wild Horse and Burro News, 2018, Xu & Tian 2019, Personal Comment Nova Simpson NVDOT). Feral horse use of the structures was predominantly during the day (Xu & Tian 2019).

References

<u>Huijser</u>, M.P., W. Camel-Means, E.R. Fairbank, J.P. Purdum, T.D.H. Allen, A.R. Hardy, J. Graham, J.S. Begley, P. Basting & D. Becker. 2016. US 93 North post-construction wildlife-vehicle collision and wildlife crossing monitoring on the Flathead Indian Reservation between Evaro and Polson, Montana. FHWA/MT-16-009/8208. Western Transportation Institute – Montana State University, Bozeman, Montana, USA.

KBR Wild Horse and Burro News. 2018. Nevada DOT installs wild horse crossings. KBR Wild Horse and Burro News. http://www.kbrhorse.net/news/whundercrossings01.html

Krawchuk, A., K.W. Larsen, R.D. Weir & H. Davis. 2005. Passage through a small drainage culvert by Mule Deer, Odocoilus hemionus, and other mammals. Canadian Field-Naturalist 119(2): 296-298.

Xu, H. & Y. Tian. 2019. Data Collection and Analysis of Crossing Structures along West I80 and USA Parkway in Nevada. Report No. P342-18-803/TO #1. SOLARIS Consortium, University of Nevada, Reno, Nevada, USA.

Summary of Mitigation Measures

Mitigation measures aimed at reducing collisions with large domestic species (cattle, horses, donkeys) are largely similar to those for large wild mammals (Table 4). When livestock is concerned, the animals are owned, and there are legal, moral and ethical issues associated with allowing these animals to roam on road surfaces to begin with. In addition, livestock is regularly handled, and if the animals are provided with reflectors, it may help reduce collisions. Population size reduction and anti-fertility treatments conflict with the economic interests of livestock owners and are therefore not suitable. Connectivity for livestock may not be required everywhere, but when it is required, it may be acceptable to have "assisted connectivity" only, that requires the presence and actions of people to get the animals to the other side of the road. Feral species are not owned and less frequently handled than livestock, and people's appreciation of these species may be somewhat similar to that of wild species. This means that attaching reflectors to feral species may not be supported by some of the stakeholders as it affects the perceived "wildness" of the animals. Population size reduction and anti-fertility treatments are often considered for feral species though, in contrast to livestock. Connectivity for feral species may or may not be desirable, but when it is, "non-assisted connectivity" seems most appropriate; the feral animals should be able to cross a road without the presence or actions of people. Underpasses and overpasses seem the most appropriate connectivity measure for feral horses and donkeys, and similar to measures designed for large wild mammal species, their location, spacing, and dimensions should be designed based on the biology and ecology of the target species.

Table 4. Summary Table of Mitigation Measure Effectiveness in Reducing Collisions with Large Domestic Species (Cattle, Horses, Donkeys) and Reducing the Barrier Effect of Roads. Legend: Red = effectiveness is unknown, not existent or negligible (<25%); Orange = effectiveness is moderate or potentially moderate (orange) (25-80%); Green = effectiveness is likely high or substantial (>80%), at least under some circumstances.

Measure	Effectiveness in reducing collisions with cattle, horses, and donkeys	Effectiveness in reducing the barrier effect of roads and traffic for large mammals			
Mitigation measures aimed at influencing driver behavior					
Public information and education Unknown-None None					
Standard livestock warning signs	None	None			
Large and other nonstandard livestock					
warning signs (VMS)	None	None			
Seasonal livestock warning signs	9-50% (unknown for cattle/horses/donkeys)	None			
Roadside animal detection systems	33-97%	None			
(RADS)	33-3770	None			
On-Board Vehicle Warning Systems	Unknown	None			
Increase visibility: roadway lighting	57-68% (unknown for cattle/horses/donkeys)	None. May increase barrier effect for some species			
Increase visibility: vegetation removal/brushing	≤50% (unknown for cattle/horses/donkeys)	None, May increase barrier effect for some species			
Increase visibility: reflectors	Unknown (potentially 38-47%)	None			
Increase visibility: wider road striping	Unknown	None			
Reduce traffic volume on road network	Unknown	Likely effective (mostly relevant for feral species)			
Reduce speed by reducing posted speed limit	(Almost) none for through roads	None			
Reduce speed by reducing night-time posted speed limit	None	None			
Reduce speed with traffic calming					
measures	Unknown - 59%	Unknown			
Mitigation measures aimed at influencing animal behavior or population size					
Lines of visual or audio signals along	None	None - Potential increase barrier effect			
roadside					
Deer whistles installed on vehicles	None	None - Potential increase barrier effect			
Olfactory repellants	26-43% (unknown for cattle/horses/donkeys) Unknown	None - Potential increase barrier effect None - Potential increase barrier effect			
Hazing Wildlife crossing personnel	Unknown - Likely	None – Potential increase barrier effect			
Deicing- alternatives to salt	Unknown	None None			
Influence nutritional value of Right-of-					
Way vegetation	Unknown - ≤50%	None - Potential increase barrier effect			
Habitat alteration outside ROW,					
Intercept Feeding	Unknown	None - Potential increase barrier effect			
Vegetated median	Unknown	Unknown			
Wildlife culling	30-94% (feral species only, not livestock)	None			
Wildlife relocation	30-94%	None			
Anti-fertility treatment	Reduction proportional to reduction in population size (feral species only)	None			
Mitigation measures that attempt to separate animals from the road					
Wildlife barriers (fencing/walls/boulders)	80-100% (higher for domestic species?)	None			
Underpasses and overpasses	Not necessarily	Likely effective (mostly relevant for feral species)			
Underpasses/overpasses and fencing	80-100% (higher for domestic species?)	Likely effective (mostly relevant for feral species)			

Highway Mitigation Focused on Small Animals

This chapter focusses on measures to reduce direct road mortality of small- and medium-sized wild animal species and on measures that provide safe crossing opportunities. For this chapter, small- and medium-sized animal species include mammal species up to coyote size, reptiles, and amphibians, with an emphasis on species that occur in the United States and Canada. This chapter only relates to species that are fully or predominantly terrestrial (i.e. excluding flying species and arboreal species).

The findings for measures aimed at reducing collisions with large wild mammals (see earlier chapter) tend to also apply to small wild animal species. Rather than repeating the information from the earlier chapter, this chapter highlights the differences between measures aimed at reducing collisions with large wild mammals and those primarily aimed at small wild animal species. An important difference between collisions with large mammal species and small animal species is reduced risk for human safety. Small animal species are typically not large or heavy enough to result in substantial vehicle damage, human injuries or human fatalities in case of a collision. However, there are exceptions. For example, hard-shelled turtles may become a dangerous projectile when squeezed between the tires of another car and the pavement, and may present a danger to drivers of other vehicles (CNN, 2020). But in most cases where substantial vehicle damage, human injuries of human fatalities have occurred in association with small animal species on the road, it is not the collision itself that presented the greatest risk. In general, swerving, and lane and road departure pose the biggest threat to human safety.

Detection probability of road-killed small or rare animal species and identification and prioritization of mitigation sites

Recording road-killed small species may require high frequency monitoring at slow speed, perhaps even traveling on foot (e.g. Langen et al. 2007, Teixeira et al. 2013). Some species can suffer massive road mortality, especially amphibian and reptile species (e.g. Aresco 2005, Bouchard et al. 2009). Some amphibian and reptile species respond to approaching cars by staying immobile (Andrews & Gibbons 2005, Mazerolle et al. 2005), contributing to increased time on the road and high mortality. Many reptile species depend on a long life-span for population persistence, and direct road mortality of adults, especially females, can result in population crashes and extirpation (Seburn & Seburn 2000). Rare species are not only rarely encountered, but their carcasses may be removed (legally or illegally) by others before agency personnel, researchers, or citizen scientists come by. If the interest is to reduce road mortality of small or rare species, it becomes increasingly likely that reducing roadkill is not only or not primarily about human safety; it is more about biological conservation. In this context, it may be a good strategy to not only focus on current road mortality hot spots, but to also address historic roadkill hot spots that may have acted as a population sink in the past and where the population is now so depleted that it no longer shows up as a hot spot for collisions (Teixeira et al. 2017). Depending on species characteristics, sites that require mitigation for small or rare species may need to be primarily based on suitable habitat or corridors instead of carcass data (Jaeger & Fahrig 2004).

Barrier effect of roads for Small Animal Species

Small animal species, especially small mammals, depend on cover and tend to avoid crossing open areas because of predation risk and abiotic conditions (Hampton 2007, Bergstrom et al. 2018). Therefore, open linear corridors such as roads tend to represent a greater barrier effect to small animal species than to large mammal species. Not surprisingly, this barrier effect increases with increasing road width (e.g. Goosem 2001, Rico et al. 2007). Some species, especially amphibian species including toads and salamanders, have strong seasonal migration. When a road crosses the animal's path between their hibernation sites and breeding and summer sites, mass mortality can occur (Ottburg & van der Grift 2019, Seaburn & Seaburn 2000). In addition, wetland dependent species may also move in high numbers when wetlands dry during droughts (Aresco, 2005, Rees et al. 2009). Other species, especially turtles and snakes, are attracted to the roadside environments for nesting or temperature regulation (Reses et al. 2015, Mccardle & Fontenot 2016, Paterson et al. 2019, Piczak et al. 2019).

References

Andrews, K.M., J.W. Gibbons. 2005. How do highways influence snake movement? Behavioral responses to roads and vehicles. Copeia 2005(4): 772-782.

Aresco, M.J. 2005. Mitigation measures to reduce highway mortality of turtles and other herpetofauna at a north Florida lake. Journal of Wildlife Management 69(2): 549-560.

Bergstrom, B.J., R.L. Sensenig, D.J. Augustine & T.P. Young. 2018. Searching for cover: soil enrichment and herbivore exclusion, not fire, enhance African savanna small-mammal abundance. Ecosphere 9(11):e02519. 10.1002/ecs2. 2519

Bouchard, J. A.T. Ford, F.E. Eigenbrod & L. Fahrig 2009. Behavioral responses of northern leopard frogs (Rana pipiens) to roads and traffic: Implications for population persistence. Ecology and Society 14(2): 23.

CNN. 2020. A turtle smashed through a woman's windshield while she was driving on the highway. Wed May 27, 2020.

https://www.cnn.com/2020/05/27/us/turtle-driver-windshield-savannah-trnd/index.html

Goosem, M. 2001. Effects of tropical rainforest roads on small mammals: inhibition of crossing movements. Wildlife Research 28(4): 351-364.

Hampton, P. 2007. A comparison of the success of artificial cover types for capturing amphibians and reptiles. Amphibia-Reptilia 28: 433-437.

Jaeger, J.A.G. & L. Fahrig. 2004. Effects of road fencing on population persistence. Conservation Biology 18(6): 1651-1657.

Langen, T.A., A. Machniak, E.K. Crowe, C. Mangan, D.F. Marker, N. Liddle & B. Roden. 2007. Methodologies for surveying herpetofauna mortality on rural highways. Journal of Wildlife Management 71(4): 1361-1368.

Mazerolle, M.J., M. Huot & M. Gravel. 2005. Behavior of amphibians on the road in response to car traffic. Herpetologica 61(4): 380-388.

Mccardle, L.D. & C.L. Fontenot. 2016. The influence of thermal biology on road mortality risk in snakes. Journal of Thermal Biology 56 (2016) 39-49.

Ottburg, F.G.W.A. & E.A. van der Grift. 2019. Effectiveness of road mitigation for common toads (Bufo bufo) in the Netherlands. Frontiers in Ecology and Evolution 7:23. doi: 10.3389/fevo.2019.00023

Paterson, J.E., J. Baxter-Gilbert, F. Beaudry, S. Carstairs, P. Chow-Fraser, C.B. Edge, A.M. Lentini, J.D. Litzgus, C.E. Markle, K. McKeown, J.A. Moore, J.M. Refsnider, J.L. Riley, J.D. Rouse, D.C. Seburn, R. Zimmerling & C.M. Davy. 2019. Road avoidance and its energetic consequences for reptiles. 9794|Ecology and Evolution 9: 9794-9803. DOI: 10.1002/ece3.5515

Piczak, M.L., C.E. Markle & P. Chow-Fraser. 2019. Decades of road mortality cause severe decline in a common snapping turtle (Chelydra serpentina) population from an urbanized wetland. Chelonian Conservation and Biology 18(2): 231-240.

Rees, M., J.H. Roe, A. Georges. 2009. Life in the suburbs: Behavior and survival of a freshwater turtle in response to drought and urbanization. Biological Conservation 142: 3172–3181.

Reses, H.E., A.R. Davis Rabosky & R.C. Wood. 2015. Nesting success and barrier breaching: Assessing the effectiveness of roadway fencing in diamondback terrapins (*Malaclemys terrapin*). Herpetological Conservation and Biology 10(1): 161-179.

Rico, A., P. Kindlmann & F. Sedláček. 2007. Barrier effects of roads on movements of small mammals Folia Zoologica 56(1): 1-12.

Seburn, D. & C. Seburn. 2000. Conservation Priorities for the Amphibians and Reptiles of Canada. World Wildlife Fund Canada, Toronto Ontario, Canada.

Teixeira, F.Z., A.V.P. Coelho, I.B. Esperandio & A. Kindel. 2013. Vertebrate road mortality estimates: Effects of sampling methods and carcass removal. Biological Conservation 157: 317-323.

Teixeira, F.Z., A. Kindel, S.M. Hartz, S. Mitchell & L. Fahrig. 2017. When road-kill hotspots do not indicate the best sites for road-kill mitigation. Journal of Applied Ecology 54: 1544-1551.

Mitigation Measures Aimed at Influencing Driver Behavior

Outreach to Drivers

Summary

No quantitative information is available about the potential effectiveness of outreach to drivers on reducing collisions with small animal species. However, given typical operating speed on most highways and given the small body size of the animals, the measure is not likely effective on most major highways. Providing outreach to drivers does not reduce the barrier effect of roads and traffic.

Detailed Information

Brief Descriptive Narrative

Road signs, brochures and other outreach material is sometimes distributed to visitors of protected areas in an attempt to reduce direct road mortality of small mammal species. For example, Snow Canyon State Park in Utah, USA hands out brochures to visitors warning drivers about desert tortoises on and close to the road and how to move them off the road (Utah State Parks 2018). Checking for tortoises that may be under parked vehicles because of the shade they provide is also encouraged.

Collision Reduction/Direct Road Mortality Reduction

No quantitative information is available about the potential effectiveness of outreach to drivers on reducing collisions with small animal species. However, given typical operating speed on most highways and given the small body size of the animals, the measure is not likely effective on most major highways.

Barrier Effect Reduction

Providing outreach to drivers does not reduce the barrier effect of roads and traffic.

Potential Undesirable Side Effects Unknown.

Costs of the Measure Unknown.

References

Utah State Parks. 2018. Snow Canyon State Park. https://site.utah.gov/stateparks/wp-content/uploads/sites/13/2018/05/Snow-Canyon-Brochure-2018 web.pdf

Wildlife Warning Signs

Summary

The effectiveness of warning signs in reducing collisions with small animal species is poorly studied and could potentially be zero. Warning signs do not reduce the barrier effect of roads and traffic on wildlife as the measures do not make it any easier for animals to cross the road.

Detailed Information

Brief Descriptive Narrative

Warning signs for snakes may have resulted in fewer road-killed snakes, but the results were inconclusive for turtles (Ministry of Transportation 2017). Other warning signs were not effective in reducing road mortality for turtles (Seburn & McCurdy-Adams 2019). An experiment where dummy snakes were positioned on the road after warning signs showed that 61% of the drivers who had just passed the sign changed their behavior, compared to 37% with no sign present (Collinson et al. 2019). The change in driver behavior reduced collisions with the dummy snake; 98% of drivers who had changed their behavior did not hit the fake snake. Other drivers aim to hit and kill certain species (e.g. reptiles), and they may use the information provided by the warning signs to be more alert and try and hit the animals (Ashley et al. 2007).

Collision Reduction/Direct Road Mortality Reduction

The effectiveness of warning signs in reducing collisions with small animal species is poorly studied and could potentially be zero.

Barrier Effect Reduction

Warning signs do not reduce the barrier effect of roads and traffic on wildlife as the measures do not make it any easier for animals to cross the road.

Potential Undesirable Side Effects

Wildlife warning signs that depict unusual species are prone to theft (Gunson & Schueler 2012, Ministry of Transportation 2017).

Costs of the Measure

Warning signs usually cost a few hundred US \$ each.

References

Ashley, E.P., A. Kosloski & S.A. Petrie. 2007. Incidence of intentional vehicle–reptile collisions. Human Dimensions of Wildlife 12: 137–143.

Collinson, W.J., C. Marneweck & H.T. Davies-Mostert. 2019. Protecting the protected: reducing wildlife roadkill in protected areas. Animal Conservation 22: 396-403.

Gunson, K.E. & F.W. Schueler. 2012. Effective placement of road mitigation using lessons learned from turtle crossing signs in Ontario. Ecological Restoration 30: 4.

Ministry of Transportation. 2017. Wildlife habitat awareness (WHA) sign evaluation 2013 to 2016. Final report submitted by Eco-Kare International to the Ontario Ministry of Transportation, St. Catharines, Ontario, Canada.

Seburn, D.C. & H. McCurdy-Adams. 2019. Do turtle warning signs reduce roadkill? Canadian Field-Naturalist 133(3): 216–220. https://doi.org/10.22621/cfn.v133i3.2279

Temporary or Permanent Road Closure

Summary

The effectiveness of temporary or permanent road closure in reducing collisions with small animal species is 100% during the closed period, if no vehicles drive on the road sections concerned. Temporary or permanent road closures do not necessarily reduce the barrier effect of roads and traffic on wildlife as a road closure still requires the animals to travel across an open area with unnatural substrate.

Detailed Information

Brief Descriptive Narrative

Temporary or permanent road closures can reduce collisions with small animal species by 100% during the time of closure as there are no vehicles present. The road closures can be night-time only, migration season only, or they can be permanent (e.g. McNamara 2015). Such temporary or permanent closures typically occur on low volume roads and in locations where there is extensive community support, and where there is a short migration season (e.g. spring migration of amphibians or snakes) (Jackson et al. 2015, U.S. Forest Service 2016, Scruton 2017, An 2018). Depending on the species and when they move, closures may only be in effect during the night.

Collision Reduction/Direct Road Mortality Reduction

The effectiveness of temporary or permanent road closure in reducing collisions with small animal species is 100% during the closed period, if no vehicles drive on the road sections concerned (Katz 2017).

Barrier Effect Reduction

Temporary or permanent road closures do not necessarily reduce the barrier effect of roads and traffic on wildlife as a road closure still requires the animals to travel across an open area with unnatural substrate.

Potential Undesirable Side Effects

No traffic can drive on the closed road sections during the closures. This makes it only feasible in select situations. Gates or other barriers that are put in place to deny access to vehicles may be vandalized, removed and the closure may not be respected. Diverting traffic to other roads can increase the traffic volume and collisions with wildlife species on those other roads.

Costs of the Measure Unknown.

References

An, B. 2018. South Park Drive to close for newt migration, breeding season. Retrieved from https://www.dailycal.org/2018/11/12/south-park-drive-to-close-for-newt-migration-breeding-season/

Jackson, S.D., D.J. Smith & K.E. Gunson. 2015. Mitigating road effects on small mammals. In: Andrews, K.M., P. Nanjappa & S.P.D. Riley. (Eds.). Roads & ecological infrastructure. Concepts and applications for small animals. Johns Hopkins University Press, Baltimore, Maryland, USA, pp. 177-207.

Katz, B. 2017. Millions of migrating red crabs are coming to Google Street View. Retrieved from https://www.smithsonianmag.com/smart-news/millions-migrating-red-crabs-are-coming-google-street-view-180967486/

McNamara, L. 2015. Road Closed: Salamander crossing. Road closures help amphibians migrate to vernal pools to breed. March 20th, 2015. Conserve Wildlife Foundation of New Jersey, USA. http://www.conservewildlifenj.org/blog/2015/03/20/road-closed-salamander-crossing/

Scruton, B.A. 2017. River Road may close early for amphibian crossing. Retrieved from https://www.njherald.com/20170224/river-road-may-close-early-for-amphibian-crossing.

U.S. Forest Service. 2016. Snake migration LaRue-Pine Hills. Retrieved from https://www.fs.usda.gov/Internet/FSE_DOCUMENTS/stelprd3833915.pdf

Road Removal

Summary

The effectiveness of road removal in reducing collisions with small animal species is 100%. If road removal is combined with recontouring, and if soil, hydrology, and vegetation is restored similar to that of the surrounding area, the barrier effect of roads and traffic on wildlife can disappear.

Detailed Information

Brief Descriptive Narrative

Road removal can include the removal of unnatural substrate (e.g. asphalt, concrete, or gravel), recontouring, and the restoration of soil, hydrology, and vegetation. This means that collisions with vehicles can be reduced by 100% and that the barrier effect of the former road corridor can also be removed. Such road removal typically occurs on low volume resource extraction roads that may no longer be needed such as roads associated with logging or mining (e.g. Simmers & Galatowitsch 2010, Switalski & Nelson 2011).

Collision Reduction/Direct Road Mortality Reduction

The effectiveness of road removal in reducing collisions with small animal species is 100%.

Barrier Effect Reduction

If road removal is combined with recontouring, and if soil, hydrology, and vegetation is restored similar to that of the surrounding area, the barrier effect of roads and traffic on wildlife can disappear.

Potential Undesirable Side Effects

Traffic can no longer drive on a removed road and if the road bed is removed, the road cannot simply be reopened. This makes it only feasible in select situations, usually for resource extraction roads after the extraction is completed.

Costs of the Measure

Unknown.

References

Switalski, A.T & C.R. Nelson. 2011. Efficacy of road removal for restoring wildlife habitat: Black bear in the Northern Rocky Mountains, USA. Biological Conservation 144 (2011) 2666–2673

Simmers, S.M. & S.M. Galatowitsch. 2010. Factors affecting revegetation of oil field access roads in semiarid grassland. Restoration Ecology 18(S1): 27–39.

Mitigation Measures Aimed at Influencing Animal Behavior or Population Size

Passage Friendly Curbs

Summary

Detailed Information

Brief Descriptive Narrative

Small animal species may not be able to leave the roadway if they cannot pass the steep curbs on the edge of the road. This means that animals spent more time on the pavement, have increased risk of being killed by a vehicle, and that the barrier effect of the road and traffic is higher than a road with a passable curb. Impassable curbs may also guide small animal species to drainage pits, leading to entrapment, drowning, and death (see e.g. Jackson et al. 2015). More gentle slopes of curbs can allow small animals such as salamander species to depart the roadway (Fukumoto & Herrero 1998, Jackson et al. 2015, Parks Canada 2021). In addition, a rougher texture on curbs and openings in the curbs have been created to allow desert tortoises to leave the roadway in Joshua Tree National Park Pers. Com. Michael Vamstad, Joshua Tree National Park).

Collision Reduction/Direct Road Mortality Reduction

The effectiveness of passage friendly curbs in reducing collisions with small animal species is not or barely studied.

Barrier Effect Reduction

The effectiveness of passage friendly curbs in reducing the barrier effect with small animal species is not or barely studied. However, salamanders were able to climb the gentle slopes of curbs in Waterton Lakes National Park (Fukumoto & Herrero 1998) and desert tortoises can climb a rougher texture on curbs (Pers. Com. Michael Vamstad, Joshua Tree National Park)

Potential Undesirable Side Effects No immediate undesirable side effects.

Costs of the Measure Unknown.

References

Fukumoto, J. & S. Herrero. 1998. Observations of the long-toed salamander, *Ambystoma macrodactylum*, in Waterton Lakes National Park, Alberta. The Canadian Field-Naturalist 112(4): 579-585.

Jackson, S.D., D.J. Smith & K.E. Gunson. 2015. Mitigating road effects on small mammals. In: Andrews, K.M., P. Nanjappa & S.P.D. Riley. (Eds.). Roads & ecological infrastructure. Concepts and applications for small animals. Johns Hopkins University Press, Baltimore, Maryland, USA, pp. 177-207.

Parks Canada. 2021. Waterton Lakes National Park. Saga of the salamander. https://www.pc.gc.ca/en/pn-np/ab/waterton/nature/faune-wildlife/salamandre-salamander

Mitigation Measures Aimed at Separating Animals from the Road

Assisted Road Crossings

Summary

The effectiveness of assisted road crossings in reducing collisions with small animal species is not or barely studied. However, if assisted road crossings take place in combination with barriers such as drift fences, and if such barriers indeed keep most animals off the road, a substantial reduction in road mortality is likely. The effectiveness of assisted road crossings in reducing the barrier effect with small animal species is not or barely studied.

Detailed Information

Brief Descriptive Narrative

Assisted road crossings involve people that carry an animal across the road in the direction it was moving. This can be a concerned traveler responding to an individual animal on or near the road (e.g. Utah State Parks 2018), or it can involve a more coordinated approach for specific road sections where small animal mortality and crossings are a major concern (e.g. Jackson et al. 2015). The latter often relates to road sections with seasonal migration of amphibian or reptile species. "Bucket Brigades" may carry animals to the other side of the road (Jackson et al. 2015, Ottburg & van der Grift 2019, Harris Center 2021). In some cases, animals are kept off the road by a temporary barrier (e.g. a drift net fence) and this drift net guides the animals towards pit-falls (e.g. a bucket buried into the soil). People, often organized volunteers, can then transport the animals to the other side of the road. Such efforts are usually along specific road sections, along low volume roads, and during migration season only.

Collision Reduction/Direct Road Mortality Reduction

The effectiveness of assisted road crossings in reducing collisions with small animal species is not or barely studied. However, if assisted road crossings take place in combination with barriers such as drift fences, and if such barriers indeed keep most animals off the road, a substantial reduction in road mortality is likely.

Barrier Effect Reduction

The effectiveness of assisted road crossings in reducing the barrier effect with small animal species is not or barely studied.

Potential Undesirable Side Effects

People that walk on or along the road in the dark may be in danger because of passing traffic. In addition, some snake or turtle species (e.g. snapping turtles) may pose a risk for human safety. While assisted migration can reduce the barrier effect of roads and traffic for the target species, other species do not benefit.

Costs of the Measure Unknown.

References

Harris Center 2021. Harris Center for conservation education. https://harriscenter.org/programs-and-education/citizen-science

Jackson, S.D., D.J. Smith & K.E. Gunson. 2015. Mitigating road effects on small mammals. In: Andrews, K.M., P. Nanjappa & S.P.D. Riley. (Eds.). Roads & ecological infrastructure. Concepts and applications for small animals. Johns Hopkins University Press, Baltimore, Maryland, USA, pp. 177-207.

Ottburg, F.G.W.A. & E.A. van der Grift. 2019. Effectiveness of road mitigation for common toads (Bufo bufo) in the Netherlands. Frontiers in Ecology and Evolution 7:23. doi: 10.3389/fevo.2019.00023

Utah State Parks. 2018. Snow Canyon State Park. https://site.utah.gov/stateparks/wp-content/uploads/sites/13/2018/05/Snow-Canyon-Brochure-2018 web.pdf

Alternate Habitat Creation

Summary

If the original habitat remains, collisions and the barrier effect may not be reduced. Instead, the mortality and barrier effect in the original habitat are compensated for through the creation of new habitat.

Detailed Information

Brief Descriptive Narrative

Alternate habitat creation requires careful planning to influence the movement of animals away from a road or lessen the need for an animal to be near a road or cross a road. Examples are artificial nesting mounds created for turtles (Paterson et al. 2013), or new wetlands for amphibians (Merrow 2007, Hamer et al. 2021)). The effectiveness of these measures at reducing road mortality are not known and difficult to quantify. New habitat should preferably be created outside of the road effect zone (e.g. perhaps at least 1 km from roads for amphibians (Hamer et al., 2021). This can be described as "off-site mitigation" or "compensation" rather than "avoidance" or "on-site mitigation". If the original habitat still remains near a road, the negative effects on the animals that live in that habitat will continue to occur. The creation of the new habitat is intended to compensate for these negative impacts on habitat close to the road.

Collision Reduction/Direct Road Mortality Reduction

Variable and hard to predict. But if the original habitat remains, collisions may not be reduced. Instead, the losses in the original habitat are compensated for through the creation of new habitat, as long as the animals reach that habitat and can build up a local population.

Barrier Effect Reduction

This measure does not reduce the barrier effect for the individuals that live in the original habitat close to the road. Instead, the barrier effect in the original habitat is compensated for through the creation of new habitat, as long as the animals reach that habitat, can build up a local population, and are effectively connected to nearby habitat patches.

Potential Undesirable Side Effects

Direct road mortality will continue to occur in the original habitat. This may be a public relation problem. In addition, care must be taken that the original habitat close to the road is not a population sink that draws individuals from "safe" locations further away from the road.

Costs of the Measure Unknown.

References

Hamer, A.J., B. Barta, A. Bohus, B. Gal, D. Schmera. 2021. Roads reduce amphibian abundance in ponds across a fragmented landscape. Global Ecology and Conservation 28 (2021) e01663.

Merrow, J. 2007. Effectiveness of amphibian mitigation measures along a new highway. In: Proceedings of the 2007 International Conference on Ecology and Transportation, C.L. Irwin, D. Nelson, and K.P. McDermott, Eds., Pp. 370-376. Raleigh, NC.: Center for Transportation and the Environment, North Carolina State University.

Paterson, J.E., B.D. Steinberg & J.D. Litzgus. 2013. Not just any old pile of dirt: Evaluating the use of artificial nesting mounds as conservation tools for freshwater turtles. Oryx 47: 607–615.

Barriers

Summary

A review of the effectiveness of barriers in reducing direct road mortality of small animal species found an average reduction of 65% (minimum 16%, maximum 100%). Barriers as a stand-alone mitigation measure do not reduce the barrier effect of a road corridor but they increase the barrier effect.

Detailed Information

Brief Descriptive Narrative

The primary function of barriers is to reduce direct road mortality by keeping the animals off the road. However, barriers alone result in habitat fragmentation, and smaller and more isolated populations have reduced survival probability. Therefore, barriers should typically be combined with safe crossing opportunities such as underpasses and overpasses. In some cases, direct road mortality is an immediate threat to a species' continued presence in the landscape, and measures to reduce direct road mortality need to be taken "immediately" (Jaeger & Fahrig 2004). In such cases, fences or other barriers as a stand-alone measure may be considered as a short-term emergency measure. Nonetheless, the long-term application of barriers should typically be combined with safe crossing opportunities. This is not only because of the target species' need for connectivity, it is also because of other species that may be affected by the near absolute barrier that the road corridor now represents.

Barriers can consist of fences, or they can be barrier walls. A barrier wall can either be erected on the surface or be integrated into the roadbed. The latter does not obstruct the view of the landscape from the road, and small animals can exit the road corridor anywhere by jumping or falling off the barrier wall that is integrated into the roadbed. Depending on the target species, local soil and hydrology, and desired long-term maintenance effort, fences can be constructed from a variety of materials including chain-link, concrete, plastic, hardware cloth, or wood, typically varying in height between 40-120 cm (16-47 inches) and are usually dug into the ground 11-15 cm (>4-6 inches) (Gunson & Huijser 2019, Huijser & Gunson 2019, Langton & Clevenger 2020). A review on the effectiveness of barriers in reducing direct road mortality of small animal species found an average reduction of 65% (minimum 16%, maximum 100%) (Gunson & Huijser 2019). The design or selection of a barrier should be consistent with the behavior and abilities of the target species (e.g. Macpherson et al. 2021). Barriers may include a lip or overhang (e.g. Dodd et al. 2004). Solid fences result in fewer attempts to breach the fence and faster movement rates than transparent or semi-transparent barriers (Brehme & Fisher 2021).

Barriers are typically combined with fence-end treatments, access road treatments, and jump-outs (Langton & Clevenger 2020). Fence end treatments can include a fence that angles away from the road, or even angle back 180 degrees (Langton & Clevenger 2020), and they are important to the overall effectiveness of a barrier (Helldin & Petrovan 2019). Access road treatments can include tunnels under the side road that are connected to the barrier along the main road (Langton & Clevenger 2020). Jump-outs can have varied designs (Langton & Clevenger 2020).

Collision Reduction/Direct Road Mortality Reduction

A review on the effectiveness of barriers in reducing direct road mortality of small animal species found an average reduction of 65% (minimum 16%, maximum 100%) (Gunson & Huijser 2019). The design of the barriers has to take the behavior and other biological characteristics of the target species into account (e.g. Woltz et al. 2008, Boyle et al. 2021). Maintenance of fences or other barrier structures is critical to its effectiveness in reducing direct road mortality (Baxter-Gilbert et al. 2015, Reses et al. 2015).

Barrier Effect Reduction

Barriers as a stand-alone mitigation measure do not reduce the barrier effect of a road corridor but they increase the barrier effect.

Potential Undesirable Side Effects

Barriers as a stand-alone mitigation measure do not reduce the barrier effect of a road corridor but they increase the barrier effect. In general, barriers should be combined with safe crossing opportunities such as underpasses and overpasses. When animals spend substantial time walking along or at barriers, overheating can result (Peaden et al. 2017, Boyle et al. 2019). Remedies include fence material that the animals cannot see through (opaque vs. translucent) and that do not cause the animals to try and go through mesh fences or to try and climb the barrier (Sievert & Yorks 2015). Other measures include the provision of shade structures along a barrier (USFWS 2020).

Costs of the Measure

Barriers for small animal species can vary in costs between \$40 and >\$100 per meter (Huijser & Gunson 2019). In Minnesota, the costs for chain-link fence on different project was \$45,117 for 1640 ft (\$90 per meter), \$19,186 for 610 ft (\$103 per meter), and \$47,366 for 1640 ft (\$95 per meter) (Pers. comm. Chris Smith, Minnesota Department of Transportation).

References

Baxter-Gilbert, J.H., J.L. Riley, D. Lesbarrères & J.D. Litzgus. 2015. Mitigating reptile road mortality: Fence failures compromise ecopassage effectiveness. PLoS ONE 10(3): e0120537.doi:10.1371/journal.pone.0120537

Brehme, C.S. & R.N. Fisher. 2021. Research to inform Caltrans best management practices for reptile and amphibian road crossings. USGS Cooperator Report to California Department of Transportation, Division of Research, Innovation and System Information, 65A0553. Sacramento, California, USA.

Boyle, S.P., R. Dillon, J.D. Litzgus & D. Lesbarrères. 2019. Desiccation of herpetofauna on roadway exclusion fencing. Canadian Field-Naturalist 133(1): 43-48. https://doi.org/10.22621/cfn.v133i1.2076

Boyle, S.P., M.G. Keevil, J.D. Litzgus, D. Tyerman & D. Lesbarrères. 2021. Road-effect mitigation promotes connectivity and reduces mortality at the population-level. Biological Conservation 261: 109230

Dodd, C.K.Jr., W.J. Barichivich, L.L. Smith. 2004. Effectiveness of a barrier wall and culverts in reducing wildlife mortality on a heavily traveled highway in Florida. Biological Conservation 118: 619-631.

Gunson, K.E. & M.P. Huijser. 2019. Road passages and barriers for small terrestrial wildlife. Literature review and annotated bibliography. NCHRP Project 25-25, Task 113, National Cooperative Highway Research Program, Transportation Research Board of the National Academies, Washington D.C., USA.

Helldin J.O., S.O. Petrovan. 2019. Effectiveness of small road tunnels and fences in reducing amphibian roadkill and barrier effects at retrofitted roads in Sweden. PeerJ 7:e7518 DOI 10.7717/peerj.7518

<u>Huijser, M.P.</u> & K.E. Gunson. 2019. Road passages and barriers for small terrestrial wildlife species. Expert survey report. NCHRP Project 25-25, Task 113, National Cooperative Highway Research Program, Transportation Research Board of the National Academies, Washington D.C., USA.

Jaeger, J.A.G. & L. Fahrig. 2004. Effects of Road Fencing on Population Persistence. Conservation Biology 18(6): 1651-1657.

Langton, T.E.S. and A.P. Clevenger. 2020. Measures to Reduce Road Impacts on Amphibians and Reptiles in California. Best Management Practices and Technical Guidance. Prepared by Western Transportation Institute for California Department of Transportation, Division of Research, Innovation and System Information.

Macpherson, M.R., J.D. Litzgus, P.J. Weatherhead & S.C. Lougheed. 2021. Barriers for big snakes: Incorporating animal behaviour and morphology into road mortality mitigation design. Global Ecology and Conservation 26: e01471

Peaden, J.M., J. Nowakowskia, T.D. Tuberville, K.A. Buhlmann, B.D. Todd. 2017. Effects of roads and roadside fencing on movements, space use, and carapace temperatures of a threatened tortoise. Biological Conservation 214: 13-22.

Reses, H.E., A.R. Davis Rabosky & R.C. Wood. 2015. Nesting success and barrier breaching: Assessing the effectiveness of roadway fencing in diamondback terrapins (*Malaclemys terrapin*). Herpetological Conservation and Biology 10(1): 161-179.

Sievert, P.R. & D.T. Yorks. 2015. Tunnel and fencing options for reducing road mortalities of freshwater turtles. Report No. SPRII.06.22. University of Massachusetts, Department of Environmental Conservation, Amherst, Massachusetts, USA.

USFWS. 2020. Translocation of Mojave Desert Tortoises from Project Sites: Plan Development Guidance. US Fish and Wildlife Service.

 $https://www.fws.gov/nevada/desert_tortoise/documents/reports/2020/RevisedUSFWSDTT ranslocation Guidance 20200603.pdf$

Woltz, H.W., J.P. Gibbs & P.K. Ducey. 2008. Road crossing structures for amphibians and reptiles: Informing design through behavioral analysis. Biological Conservation 141: 2745-2750.

Crossing Structures

Summary

Crossing structures alone do not necessarily reduce direct road. Effectiveness in collision reduction is highest and most consistent in combination with physical barriers that keep wildlife off the highway and that guide them towards the crossing structures. Much of the research has only evaluated the use of crossing structures by small animal species and has not adequately measured the barrier effect reduction. However, small animal species do use wildlife crossing structures.

Detailed Information

Brief Descriptive Narrative

Crossing structures allow animals to cross a road safely under (underpass) or over the road (overpass). The most important parameters for crossing structure effectiveness are the location, the type of crossing structure, and its dimensions. The primary function of crossing structures is to provide connectivity for wildlife. Thus, crossing structures should be located where connectivity is needed most. Often, the location is based on where animals are successfully or unsuccessfully crossing a road, but in other situations a crossing structure and associated measures may be required where good habitat is present, but where the local population has already been much depleted through direct road mortality and isolation from other populations. Crossing structures alone do not necessarily reduce direct road mortality (e.g. Cunnington et al. 2014, Rytwinski et al. 2016). Therefore, crossing structures should, in general, be combined with barriers such as fences. Crossing structures may also be warranted in places where good habitat is present, where the animals still have good population size, but where the physical characteristics associated with a road may make crossing difficult (e.g. steep slopes associated with the road corridor, retaining walls, median barriers, wide open medians or wide open shoulders with habitat that is avoided by the species concerned).

Overpasses are typically large enough to host a variety of habitat types and micro-climates. This makes most overpasses well suited for a variety of species groups, including amphibians, reptiles, and small mammals. While some overpasses include amphibians, reptiles, or small mammals among the target species and while they are designed to meet their specific habitat requirements (van der Grift et al. 2010, see Huijser & Gunson 2019a), most overpasses are primarily constructed for large mammals and happen to also accommodate small animal species. In general, overpasses tend to be well suited for small animal species. It may take the animals days or weeks to cross to the other side of the road. Therefore, it is important that they find everything they need on top of or inside a crossing structure; continuous suitable habitat (soil, hydrology, light, temperature, and vegetation), food, and water. On the other hand, underpasses usually have limited light and precipitation, and this severely reduces vegetation, cover, and food inside many underpasses. In some situations, cover can still be provided through either natural (e.g. branches, root wads, rocks) or artificial materials (e.g. concrete center blocks, PVC pipes) (D'Amico et al. 2015, Langton & Clevenger 2020). Water may be available in some underpasses, e.g. if the underpass is combined with a stream or river crossing, or where it crosses a wetland. A stream or river crossing should preferably have natural stream dynamics and natural substrate so that the hydrological conditions are similar to outside the structure for aquatic species. Riparian and terrestrial habitat can further increase the use by species that depend on those habitat types. In some cases, dry wildlife passage opportunities are created through the installation of concrete, wood, and metal shelves that are 'built-in' (Martinig & Bélanger-Smith 2016) and or added to an existing structure (Foresman 2004). This is most common as a retrofit for a culvert that was originally installed for hydrology.

Underpasses can be made more suitable for small animal species by increasing the width and height and reducing the length to allow for light and precipitation further into the structure and to allow the air and soil temperature and moisture to be more similar to that of the surroundings (Matos et al. 2017, 2019). A bottomless structure allows for natural substrate that is less susceptible to erosion than a structure with a

bottom and limited substrate. Finally, openings such as a semi-open roof in an underpass allows for more similar conditions inside and outside an underpass. The latter is often an integral part of the design of an "amphibian tunnel or culvert" (Andrews et al. 2015).

Underpass structures vary in size from small diameter culverts (e.g. 2 ft in diameter) to box culverts (2-3 m wide and high), to large underpasses (e.g. 7 m wide, 4-5 m high) up to bridges (e.g. 30-100 m wide or more) (Langton & Clevenger 2020). Blockage of underpasses with leaves and other dead plant material, larger branches, logs, and other debris carried by water in a stream or river, and snow can be an issue, especially for relatively small culverts (Ford & Clevenger 2009, Schroder & Sato 2017, Langton & Clevenger 2020).

Collision Reduction/Direct Road Mortality Reduction

Crossing structures alone do not necessarily reduce direct road mortality (e.g. Cunnington et al. 2014, Rytwinsk et al. 2016). Effectiveness in collision reduction is highest and most consistent in combination with physical barriers that keep wildlife off the highway and that guide them towards the crossing structures. However, in some cases, crossing structures with minimal guide-walls to crossing structures will reduce risk of road mortality when the crossing structure is situated entirely within specialized habitat used by the species, and the species will likely not use the road surface to travel to required habitat (e.g. Koehler & Gilmore 2014, Buchanan 2007).

Barrier Effect Reduction

Much of the research has only evaluated the use of crossing structures by small animal species and has not adequately measured the barrier effect reduction, i.e. the number of animals that safely crossed a road before mitigation versus the number of animals that safely crossed after mitigation. However, small animal species do use wildlife crossing structures (Chambers & Bencini, 2015, Schroder & Sato 2017, Ford & Clevenger 2019, Ottburg & van der Grift 2019, Boyle et al. 2021). The location, type and dimensions of a crossing structure should take the habitat, species presence and abundance, and species behavior and other biological characteristics into account (Woltz et al. 2008, Wang et al. 2019). Note that insufficient mitigation can be harmful to a population; too few crossing structures have led to severe population decline for common toads (Ottburg & van der Grift 2019).

Potential Undesirable Side Effects

If crossing structures are not used by the target species, the road can become an absolute barrier. This is especially true when the road is upgraded and widened, and the target animal can no longer successfully cross the road at-grade. Furthermore, when crossing structures are not adequately spaced or there are not enough structures to match the movement distances of the target species, animals will either turn back or find a way to cross at-grade. Insufficient mitigation, including insufficient crossing structures can cause local population decline (e.g. Ottburg & van der Grift 2019).

Costs of the Measure

Crossing structures are priced by materials, and by installation. Maintenance costs will vary, especially in relation to erosion and debris in and at underpasses. Vernal pools and associated pumps and lines also required maintenance on top of an overpass in the Netherlands. Shelving systems and ramps installed in an underpass may require annual cleaning for debris or if the units have become dislodged. Costs of small examples of animal crossings are listed in Table 5. In general, underpasses, depending on their dimensions can cost between several tens of thousands of US\$ and several hundreds of thousands US\$ (Huijser & Gunson 2019). Overpasses can cost between several million US\$ and 10 million US\$ or more.

Table 5. Examples of approximate costs (in Canadian Dollars) of crossing structures installed in Canada for small animal species.

Material type	Approximate Material Costs (per meter length)	Installation Costs (per meter length)	Comments
60 m wide wildlife overpass (mulit-species)	CDN \$6.6 million dollars*	· · ·	Combined installation and materials, cost of overpass in Yoho National Park, Canada
ACO wildlife tunnel (open top. 0.5 m wide and high)	CDN \$800	CAN \$1,000	Installed in various locations in Ontario, and B.C., Canada
Concrete box culvert (2.8 m x 3.3 m)	CDN \$7,800	CAN \$6,700	Installed in various projects in North America
Concrete box culvert (3.0 m x 2.1 m)	CDN \$3,500	CAN \$2,500	Installed on Monkton Road, Vermont (Slesar 2017)

^{*}Total cost, not per meter.

References

Andrews, K.M., P. Nanjappa & S.P.D. Riley. (Eds.). Roads & ecological infrastructure. Concepts and applications for small animals. Johns Hopkins University Press, Baltimore, Maryland, USA,

Chambers, B. & R. Bencini. 2015. Factors affecting the use of fauna underpasses by bandicoots and bobtail lizards. Animal Conservation 18: 424-432.

Boyle, S.P., M.G. Keevil, J.D. Litzgus, D. Tyerman & D. Lesbarrères. 2021. Road-effect mitigation promotes connectivity and reduces mortality at the population-level. Biological Conservation 261: 109230

Buchanan I.D. 2007. Under the boardwalk – Case history – St. John's Sideroad at the McKenzie wetland, Aurora, Ontario, Canada. In: Proceedings of the 2007 International Conference on Ecology and Transportation, C.L. Irwin, D. Nelson, and K.P. McDermott, eds., pp. 100-113. Raleigh, NC.: Center for Transportation and the Environment, North Carolina State University.

Cunnington, G.M., E. Garrah, E. Eberhardt & L. Fahrig. 2014. Culverts alone do not reduce road mortality in anurans. Écoscience, 21(1): 69-78. DOI:10.2980/21-1-3673

D'Amico, M., A.P. Clevenger J. Román & E. Revilla. 2015. General versus specific surveys: Estimating the suitability of different road-crossing structures for small mammals. The Journal of Wildlife Management 79(5):854–860; 2015; DOI: 10.1002/jwmg.90

Ford, A.T. & A.P. Clevenger. 2019. Factors affecting the permeability of road mitigation measures to the movement of small mammals. Canadian Journal of Zoology 97: 379-384. dx.doi.org/10.1139/cjz-2018-0165

Foresman, K.R. 2004. The effects of highways on fragmentation of small mammal populations and modifications of crossing structures to mitigate such impacts. Report No. FHWA/MT-04-005/8161 The University of Montana, Missoula, Montana, USA.

 $\underline{https://www.mdt.mt.gov/other/webdata/external/research/docs/research_proj/animal_use/phaseII/final_re_port.pdf}$

<u>Huijser, M.P.</u> & K.E. Gunson. 2019. Road passages and barriers for small terrestrial wildlife. Summary considerations for overpasses. NCHRP Project 25-25, Task 113, National Cooperative Highway Research Program, Transportation Research Board of the National Academies, Washington D.C., USA.

Koehler S.L. & D.C. Gilmore. 2014. First documented use of underpass culverts by the endangered growling grass frog (*Litoria raniformis*) in Australia. Herpetological Review 45(3): 404–40.

Langton, T.E.S. and A.P. Clevenger. 2020. Measures to Reduce Road Impacts on Amphibians and Reptiles in California. Best Management Practices and Technical Guidance. Prepared by Western Transportation Institute for California Department of Transportation, Division of Research, Innovation and System Information.

Martinig A.R., K. Bélanger-Smith. 2016. Factors influencing the discovery and use of wildlife passages for small fauna. Journal of Applied Ecology 53: 825–836.

Matos, C., S. Petrovan, A.I. Ward & P. Wheeler. 2017. Facilitating permeability of landscapes impacted by roads for protected amphibians: patterns of movement for the great crested newt. PeerJ 5:e2922; DOI 10.7717/peerj.2922

Matos C., S.O. Petrovan, P.M. Wheeler & A.I. Ward. 2019. Short-term movements and behaviour govern the use of road mitigation measures by a protected amphibian. Animal Conservation 22: 285–29.

Ottburg, F.G.W.A. & E.A. van der Grift. 2019. Effectiveness of road mitigation for common toads (Bufo bufo) in the Netherlands. Frontiers in Ecology and Evolution 7:23. doi: 10.3389/fevo.2019.00023

Rytwinski, T., K. Soanes, J.A.G. Jaeger, L. Fahrig, C.S. Findlay, J. Houlahan, R. van der Ree, E.A. van der Grift. 2016. How effective is road mitigation at reducing road-kill? A meta-analysis. PLoSONE 11(11):e0166941.doi:10.1371/journal.pone.0166941

Schroder, M. & C.F. Sato. 2017. An evaluation of small-mammal use of constructed wildlife crossings in ski resorts. Wildlife Research 44: 259-268. http://dx.doi.org/10.1071/WR16102

Slesar, C. 2017. No sport for the short-winded: Implementing a successful wildlife crossing project from the grassroots. Presentation at the International Conference of Ecology and Transportation. Salt Lake City, Utah.

Van der Grift, E., F. Ottburg, R. Snep, E. van Ingen, and H. van Beusekom. 2010. Werkt natuurbrug Groene Woud ook voor amfibieën? De Levende Natuur 111(2): 87-93.

Wang, Y., J. Lan, H. Zhou, L. Guan, Y. Wang, Y. Han, J. Qu, S.A. Sha & Y. Kong 2019. Investigating the effectiveness of road-related mitigation measures under semi-controlled conditions: A case study on Asian amphibians. Asian Herpetological Research 2019, 10(1): 62–68DOI: 10.16373/j.cnki.ahr.180043

Woltz, H.W., J.P. Gibbs & P.K. Ducey. 2008. Road crossing structures for amphibians and reptiles: Informing design through behavioral analysis. Biological Conservation 141: 2745-2750.

Summary of Mitigation Measures

Mitigation measures aimed at reducing collisions with small animal species (amphibians, reptiles, small mammals) are partially similar to those for large wild mammals (Table 6). However, temporary or permanent road closure and road removal are sometimes implemented for small animal species, but rarely for large mammals. Since these measures impact the routes people can drive, these measures are usually very local and they mostly relate to short road sections that have, or had, very low traffic volume. Local measures are unlikely to benefit large mammal species that have large home ranges and that have populations that tend to occur over large areas. But small animal species may have very specialized habitat (e.g. a wetland) and small home ranges. Therefore, the small spatial scale of temporary or permanent road closure and road removal can be meaningful to small animal species, and therefore it is sometimes applied for these species groups. Nonetheless, the barrier effect of a road with open habitat and a non-natural substrate remains with temporary or permanent road closure. Only when road removal is combined with habitat restoration, the barrier effect can disappear. Assisted road crossings for small animal species are somewhat comparable to wildlife crossing personnel for large mammals. This can reduce direct road mortality, but the barrier effect may or may not be addressed.

Barriers for small animal species tend to be, on average, less effective than those for large mammal species. This is likely because it is harder to design effective barriers for species that are small or species that are good at climbing or digging. It is possible to design barriers for small animal species that would be 80-100% effective in reducing direct road mortality. However, this requires more effort during the design and installation. Since maintenance is often poor or insufficient, it seems prudent to design robust barriers that do not require regular inspection and maintenance. Similar to large mammal species, crossing structures for small animal species can provide connectivity, but without fences they do not necessarily reduce direct road mortality. As a general rule, barriers for small animal species should be combined with crossing structures; these measures should be regarded as a package. For high volume roads and roads that cannot be closed or removed, the combination of barriers and crossing structures is the most robust and effective way to reduce direct road mortality for small animal species and while also allowing the animals to cross to the other side of a road.

Table 6. Summary Table of Mitigation Measure Effectiveness in Reducing Collisions with Small Animal Species and Reducing the Barrier Effect of Roads. Legend: Red = effectiveness is unknown, not existent, or negligible (<25%); Orange = effectiveness is moderate or potentially moderate (orange) (25-80%); Green = effectiveness is likely high or substantial (>80%), at least under some circumstances.

Measure	Effectiveness in reducing collisions with small animal species	Effectiveness in reducing the barrier effect of roads and traffic for large mammals		
Mitigation measures aimed at influencing driver behavior				
Public information and education	Unknown-None	None		
Warning signs	None	None		
Temporary or permanent road closure	100%	Unknown: Traffic is no longer present, but open area with unnatural substrate remains		
Road removal	100%	100% if soil, hydrology, and vegetation is restored		
Mitigation measures aimed at influencing animal behavior or population size				
Passage friendly curbs	Unknown, but it can reduce the time spent on road by the animals	Unknown, but the barrier effect of the road and traffic remain		
Mitigation measures that attempt to separate animals from the road				
Assisted road crossings	Unknown, but a reduction in likely	Unknown		
Wildlife barriers (fencing/walls/boulders)	65% (range 16-100%)	None: barrier effect increases		
Underpasses and overpasses	Not necessarily	Likely effective		
Underpasses/overpasses and fencing	65% (range 16-100%)	Likely effective		



Nevada Department of Transportation

Kristina L. Swallow, P.E. Director
Ken Chambers, Research Division Chief
(775) 888-7220
kchambers@dot.nv.gov
1263 South Stewart Street
Carson City, Nevada 89712